

Parcel Map Review Committee Staff

Report

Meeting Date: February 9, 2023 Agenda Item: 7A

TENTATIVE PARCEL MAP CASE NUMBER: WTPM21-0019 (Webb Family Trust)

BRIEF SUMMARY OF REQUEST:

To approve a division of one parcel into four

parcels

STAFF PLANNER: Planner's Name: Julee Olander

Phone Number: 775.328.3627

E-mail: jolander@washoecounty.gov

CASE DESCRIPTION

For hearing, discussion, and possible action to approve a tentative parcel map dividing a 40-acre parcel into three ±5-acre parcels and one ±24.99 acre parcel within the Warm Springs Specific Plan.

Applicant/Owner: Webb Family Trust

Location: 3325 Broken Spur Rd.

APN: 077-130-17 Parcel Size: 40 acres

Master Plan: Suburban Residential (SR)

53% (21.2 acres) & Rural (R) 47% (18.8 acres)

Regulatory Zone: Low Density Suburban

(LDS) 53% (21.2 acres) & General Rural (GR) 47%

(18.8 acres)

Area Plan: Warm Springs

Development Code: Authorized in Article 606,

Parcel Maps

Commission District: 5 – Commissioner Herman



Vicinity Map

STAFF RECOMMENDATION

APPROVE APPROVE WITH CONDITIONS

DENY

POSSIBLE MOTION

I move that, after giving reasoned consideration to the information contained within the staff report and the information received during the public meeting, that the Washoe County Parcel Map Review Committee approve Parcel Map Case Number WTPM21-0019 for Webb Family Trust, subject to the conditions of approval included as Exhibit A with the staff report, and make the determination that the following criteria is or will be adequately provided for pursuant to Washoe County Code, Section 110.606.30(e)

(Motion with Findings on Page 10)

Staff Report Contents

Parcel Map	3
Site Plan	4
Tentative Parcel Map Evaluation	5
Development Information	5
Warm Springs Area Plan Modifiers	6
Area Plan Evaluation	7
Reviewing Agencies	8
Recommendation	10
Motion	10
Appeal Process	10

Exhibits Contents

Conditions of Approval	Exhibit A
Agency Review Comments	Exhibit B
Project Application	Exhibit C

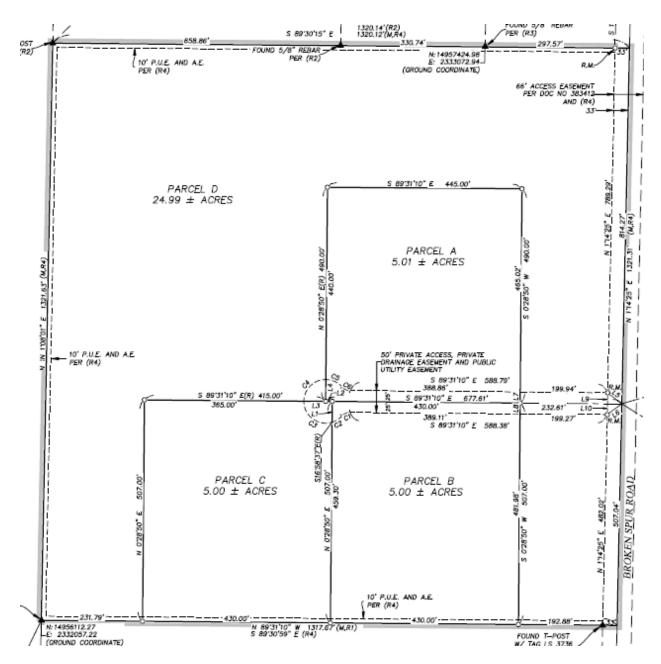
Parcel Map

The purpose of a parcel map is to allow for divisions of land into four lots or less, merger and redivision of existing lots, and common-interest communities consisting of four or fewer parcels pursuant to Washoe County Code Chapter 110, Article 606, Parcel Maps. A tentative parcel map must be submitted to the Planning and Building Division for the purpose of review prior to or concurrent with the final parcel map. Every tentative parcel map must be prepared by a professional land surveyor. The parcel map process exists to establish reasonable standards of design and procedures for dividing land in order to further the orderly layout and use of land and ensure proper legal descriptions and monumenting of divided land. Additionally, the process helps to safeguard the public health, safety and general welfare by establishing minimum standards of design and development for any land division platted in the unincorporated area of Washoe County. If the Washoe County Parcel Map Review Committee grants an approval of the tentative parcel map, that approval is subject to conditions of approval. Conditions of approval are requirements that may need to be completed during different stages of the proposed project. Those stages are typically:

- Prior to recordation of a final map.
- Prior to obtaining a final inspection and/or a certificate of occupancy on a structure.
- Prior to the issuance of a business license or other permits/licenses.
- Some conditions of approval are referred to as "operational conditions." These
 conditions must be continually complied with for the life of the project.

Within 22 months from the date of approval of the tentative parcel map, the applicant must file a final parcel map along with any required supporting materials with the Planning and Building Division and the County Engineer showing that all conditions imposed by the Washoe County Parcel Map Review Committee have been met. Approval or conditional approval of a tentative parcel map imposes no obligation on the part of the Director of the Planning and Building Division or the Washoe County Board of County Commissioners to approve the final parcel map or to accept any public dedication shown on the tentative or final parcel map. Failure to submit a complete final parcel map and pay the required fees within 22 months from the date of approval and record the map within the two year time period shall cease any further action on the map and shall render the tentative parcel map as expired.

The conditions of approval for Tentative Parcel Map Case Number WTPM21-0019 (Webb Family Trust) are attached to this staff report and will be included with the action order if approved by the Parcel Map Review Committee.



Site Plan

Tentative Parcel Map Evaluation


Requirement	Evaluation
Area Plan	Warm Springs
Truckee Meadows Service Area (TMSA)	Outside TMSA
Regulatory Zone	Low Density Suburban (LDS) 53% (21.2 acres) & General Rural (GR) 47% (18.8 acres)
Maximum Lot Potential	8 lots for LDS portion (per WSSP Table 3) & 1 lot for GR portion
Number of Lots on Parcel Map	4 lots
Minimum Lot Size Required	35,000 SF for LDS portion & 40 acres for GR portion
Minimum Lot Size on Parcel Map	5 acres for LDS & 18.8 acres for GR
Minimum Lot Width Required	120 (LDS) & 660 (GR) feet
Minimum Lot Width on Parcel Map	430 (LDS) & 192.88 (GR) feet
Development Suitability Map	1% FEMA Flood Hazard
Hydrographic Basin	Warm Springs Hydrographic Basin.

Development Information

The parcel is 40 acres, including ±21.2 acres with a regulatory zoning of Low Density Suburban (LDS) and ±18.8 acres with a regulatory zoning of General Rural (GR) (see the map below). The 21.2 acre LDS regulatory zoning portion meets the minimum lot size requirement of 35,000 SF. However, the 18.8 acre GR regulatory zoned portion is non-conforming and does not meet the minimum lot size requirement of 40 acres or lot width of 660 feet.

The applicant is proposing to create three ±5-acre LDS parcels and one ±24.99 acre parcel for the GR portion. The proposed ±24.99 acre parcel will include the entire 18.8 acres of GR regulatory zoning as well as 6.2 acres of LDS regulatory zoning. The GR portion will remain as non-conforming, is does not meet the minimum lot size or width.

The proposed division of land is not a second or subsequent division of a parcel map approved within the last five years.



Regulatory Zoning Map

Warm Springs Area Plan Modifiers

The subject parcel is located within the Warm Springs Area Plan. The following is the pertinent policy from the Area Plan:

<u>Section 110.226.10 Water Resources</u>. The applicant shall demonstrate, at the time of application for amendment to the Master Plan, projects of regional significance, tentative subdivision maps, parcel maps, and division of land maps, that the following water resources criteria can be met:

- (a) Existing certificated and permitted agricultural and stockwater groundwater rights, issued as of July 31, 1990, are utilized in a proportional amount to serve proposed residential development. In order to balance the existing, issued groundwater rights with the planning perennial yield of the basin, two-and-one half (2-1/2) acre feet of groundwater rights per dwelling unit will be dedicated to Washoe County. A maximum of three thousand ninety-seven (3,097) residential dwelling units on individual wells may be developed in the Warm Springs Valley Hydrographic Basin based on the planning perennial yield of groundwater. Additional water rights will be dedicated to Washoe County for such purposes as common landscaped areas, community swimming pools, and pastures within residential developments.
- (d) Water rights for all development in the Warm Springs planning area will be dedicated to Washoe County at the time of parcel map filing or project recordation. These water rights will be irrevocably tied to the Warm Springs Valley Hydrographic Basin.
- (e) The creation of parcels and lots in the Warm Springs Valley Hydrographic Basin shall require dedication of water rights to Washoe County in quantities that are consistent with Article 422, Water and Sewer Resource Requirements of this Development Code and the policies adopted in the Warm Springs Area Plan.
- (f) Residential, commercial and industrial development shall be based upon perennial yield groundwater resources without reliance upon groundwater mining or recharge from agricultural uses. The Washoe County Board of County

Commissioners shall not approve these types of development if the demands upon the proposed permanent source of water supply exceed the perennial yield of the hydrographic basin or exceed artificial recharge as authorized by the State Engineer under a recharge/recovery permit.

<u>Staff Comment:</u> Washoe County Engineering has reviewed the application and provided conditions of approval to address these requirements (See Exhibit A). The applicant will be required to adhere to the standards outlined in WCC Section 110.226.10 (a), (d), (e) and (f).

Area Plan Evaluation

The subject parcel is located within the Warm Springs Area Plan and in the Warm Springs Specific Plan (WSSP). The WSSP has specific policies that must be met for a parcel map application. The staff, along with the applicant have reviewed the policies. One of these policies requires the applicant to record a development agreement in order to develop any property in the WSSP more densely than General Rural (GR- 1 dwelling unit/40 acres), regardless of the regulatory zone applied to the parcel. The development agreement must include CC&Rs that implement the standards identified in the WSSP's Development Standards Handbook Framework and/or specific development standards which implement the WSSP's Development Standards Handbook Framework. The development agreement must also provide for the participation of future property owners in any assessment district that provides services, facilities and/or maintenance for the mutual benefit of WSSP residents and property owners. The applicant is conditioned to submitted a development agreement, which is required to go before the Board of County Commissioners for approval and adoption via ordinance. The specific policies are listed below in the relevant Specific Plan Policies table. A condition of approval has been provided with Exhibit A that the final parcel map cannot be recorded unless a development agreement that comports with WSSP 8.1.2 is adopted by the Board and recorded.

Relevant Specific Plan Policies Reviewed

Policy	Brief Policy Description	Complies	Condition of Approval
Water Resources WSSP (page 7)	Demonstrate that elevated building pads will be constructed on all parcels within the floodplain	Yes	Yes
WSSP.1.4	Consult with the State Archaeological and Historical Society	Yes	Yes
WSSP.2.1	Ensure that landscaping and revegetation are an integral part of the project design and conform to the water budget	Yes	Yes
WSSP.3.5	Ensure that applications meet the water resource criteria and provide water use calculations that conform to the WSSP water budget	Yes	Yes
WSSP.5.2	Ensure that new development designs, building material, colors, finishes and total site development blend with the surrounding rural character of the WSSP	Yes	Yes
WSSP.5.10	Prohibit off premise signs	Yes	Yes
WSSP.8.1.	Shall obtain approval of a Development Agreement meeting criteria in WSSP 8.1.2(b) and (c)	Yes	Yes

Reviewing Agencies

The following agencies/individuals received a copy of the project application for review and evaluation.

Agencies	Sent to Review	Responded	Provided Conditions	Contact
NV Water Resources	X	X		Dan Randles, drandles@water.nv.gov
Washoe County Library	X			
Washoe County Traffic	x	x	x	Matthew Philumalee, mphilumalee@washoecounty.gov
Washoe County Land Development (All Apps)	х	х	х	Timber Weiss, tweiss@washoecounty.gov
WCHD Environmental Health	х	х	х	Wesley Rubio, wrubio@washoecounty.gov
TMFPD	Х	X		Brittany Lemon, blemon@tmfpd.us
Regional Transportation Commission (All Apps)	х			
Washoe-Storey Conservation District (All Apps)	х	х		Jim Shaffer, schafferjam51@gmail.com
Palomino Valley GID	X	X	X	Greg Dennis, palvalgid@gmail.com

All conditions required by the contacted agencies can be found in Exhibit A, Conditions of Approval.

Staff Comment on Required Findings

WCC Section 110.606.30(e) requires that all of the following findings be made to the satisfaction of the Washoe County Parcel Map Review Committee before granting approval of the request. Staff has completed an analysis of the application and has determined that the proposal is in compliance with the required findings as follows.

- 1) General improvement considerations for all parcel maps including, but not limited to:
 - (i) Environmental and health laws and regulations concerning water and air pollution, the disposal of solid waste, facilities to supply water, community or public sewage disposal and, where applicable, individual systems for sewage disposal.
 - <u>Staff Comment</u>. Compliance with all applicable environmental and health laws and regulations concerning water and air pollution, the disposal of solid waste, facilities to supply water, and sewage disposal will be ensured prior to recordation of the final map or prior to approval of a development permit on the subject site. The application was reviewed by the appropriate agencies and no comments of concern were received.
 - (ii) The availability of water which meets applicable health standards and is sufficient for the reasonably foreseeable needs of the parcels of land being created.
 - <u>Staff Comment</u>. Water service will be provided by individual wells on each parcel. Washoe County Engineering has reviewed the application and provided conditions to address availability of water.
 - (iii) The availability and accessibility of utilities.
 - <u>Staff Comment</u>: The applicant indicates that NV Energy will provide electric service. Wells and septic systems will be required for each lot.
 - (iv) The availability and accessibility of public services such as schools, police and fire protection, transportation, recreation and parks.

<u>Staff Comment</u>. The application was reviewed by the appropriate agencies and no comments of concern were received. Additionally, when future development occurs the availability and accessibility of public services will be reviewed and will be addressed.

(v) Conformity with the zoning ordinances and master plan.

Staff Comment: The proposed division of land of the existing Low Density Suburban (LDS) regulatory zoning is in conformity with the minimum lot size. However, the 18.8 acre portion of the parcel that is GR zoned does not meet minimum lots size of 40 acres required for GR. The 18.8 acre is existing and non-conforming and the applicant is not proposing to change the 18.8 acre size. The proposed parcel will include the 18.8 acres of GR and 6.2 acres of LDS for a total acreage of 24.99. The GR and LDS parcel will be required to meet all setbacks and all other applicable provisions per Washoe County Development Code. The applicant will also be required to conform with all applicable provisions of the Washoe County Master Plan. The applicant is required to submit a development agreement per the Warm Spring Specific Plan, a part of the Warm Springs Area Plan, that will be heard by the Washoe County Board of County Commissioners (BCC). The development agreement is required per the conditions of approval and must be adopted by the BCC and recorded before the final parcel map can be recorded.

- (vi) General conformity with the governing body's master plan of streets and highways.
 - <u>Staff Comment</u>: The application was reviewed by the appropriate agencies and no comments of concern were received, the proposal is in conformance with the area plan and master plans for streets and highways.
- (vii) The effect of the proposed division of land on existing public streets and the need for new streets or highways to serve the parcels of land being created.
 - <u>Staff Comment</u>: The application was reviewed by the appropriate agencies, including Washoe County Engineering and Capital Projects Division, no comments of concern were received. No recommendation for new streets or highways to serve the parcel map was received.
- (viii) Physical characteristics of the land such as floodplain, slope and soil.
 - <u>Staff Comment</u>: The site is relatively flat with no slope. 1% of the site is within the FEMA floodplain. The application was reviewed by the appropriate agencies, including Washoe County Engineering and Capital Projects Division, and no comments of concern were received.
 - (ix) The recommendations and comments of those entities reviewing the tentative parcel map pursuant to NRS 278.330 and 278.348, inclusive.
 - <u>Staff Comment</u>: These provisions of statute refer to the preparation of tentative maps. All recommended conditions of approval from the reviewing agencies have been included with the staff report.
 - (x) The availability and accessibility of fire protection including, but not limited to, the availability and accessibility of water and services for the prevention and containment of fires including fires in wild lands.
 - <u>Staff Comment</u>: The application was reviewed by Truckee Meadows Fire Protection District and no comments of concern were received.
 - (xi) Community antenna television (CATV) conduit and pull wire.
 - <u>Staff Comment</u>: The application was reviewed by the appropriate agencies and no comments of concern were received. All appropriate easements shall be provided prior to approval of the final map.

(xii) Recreation and trail easements.

<u>Staff Comment:</u> The application was reviewed by the appropriate agencies and no comments of concern were received, including from Washoe County Parks and Open Space.

Recommendation

After a thorough analysis and review, Parcel Map Case Number WTPM21-0019 (Webb Family Trust) is being recommended for approval with conditions. Staff offers the following motion for the Parcel Map Review Committee's consideration.

<u>Motion</u>

I move that, after giving reasoned consideration to the information contained within the staff report and the information received during the public meeting, that the Washoe County Parcel Map Review Committee approve Parcel Map Case Number WTPM21-0019 for Webb Family Trust, subject to the conditions of approval included as Exhibit A with the staff report, and make the determination that the following criteria is or will be adequately provided for pursuant to Washoe County Code, Section 110.606.30(e):

- 1) General improvement considerations for all parcel maps including, but not limited to:
 - (i) Environmental and health laws and regulations concerning water and air pollution, the disposal of solid waste, facilities to supply water, community or public sewage disposal and, where applicable, individual systems for sewage disposal.
 - (ii) The availability of water which meets applicable health standards and is sufficient for the reasonably foreseeable needs of the parcels of land being created.
 - (iii) The availability and accessibility of utilities.
 - (iv) The availability and accessibility of public services such as schools, police and fire protection, transportation, recreation and parks.
 - (v) Conformity with the zoning ordinances and master plan.
 - (vi) General conformity with the governing body's master plan of streets and highways.
 - (vii) The effect of the proposed division of land on existing public streets and the need for new streets or highways to serve the parcels of land being created.
 - (viii) Physical characteristics of the land such as floodplain, slope and soil.
 - (ix) The recommendations and comments of those entities reviewing the tentative parcel map pursuant to NRS 278.330 and 278.348, inclusive.
 - (x) The availability and accessibility of fire protection including, but not limited to, the availability and accessibility of water and services for the prevention and containment of fires including fires in wild lands.
 - (xi) Community antenna television (CATV) conduit and pull wire.
 - (xii) Recreation and trail easements.

Appeal Process

Parcel Map Review Committee action will be effective 10 calendar days after the written decision is filed with the Secretary to the Parcel Map Review Committee, unless the action is appealed to the Washoe County Board of County Commissioners, in which case the outcome of the appeal shall be determined by the Board of County Commissioners. Any appeal must be filed in writing

within 10 calendar days from the date the written decision is filed with and signed by the Secretary of the Parcel Map Review Committee and mailed to the applicant.

Applicant/Owner: Amy Fu, amyf@rfeinc.com; Webb Family Trust

alan fu@outlook.com

Representatives: Reno Tahoe Geo Associates, Inc.,

ccarnes@rtgeo.com



Conditions of Approval

Tentative Parcel Map Case Number WTPM21-0019

The tentative parcel map approved under Parcel Map Case Number WTPM21-0019 shall be carried out in accordance with the conditions of approval granted by the Washoe County Parcel Map Review Committee on February 9, 2023. Conditions of approval are requirements placed on a permit or development by each reviewing agency. These conditions of approval may require submittal of documents, applications, fees, inspections, amendments to plans, and more. These conditions do not relieve the applicant of the obligation to obtain any other approvals and licenses from relevant authorities required under any other act or to abide by all other generally applicable codes, and neither these conditions nor the approval by the County of this project/use override or negate any other applicable restrictions on uses or development on the property.

<u>Unless otherwise specified</u>, all conditions related to the approval of this tentative parcel map shall be met or financial assurance must be provided to satisfy the conditions of approval prior to the recordation of a final parcel map. The agency responsible for determining compliance with a specific condition shall determine whether the condition must be fully completed or whether the applicant shall be offered the option of providing financial assurance. All agreements, easements, or other documentation required by these conditions shall have a copy filed with the County Engineer and the Planning and Building Division.

Compliance with the conditions of approval related to this tentative parcel map is the responsibility of the applicant, his/her successor in interest, and all owners, assignees, and occupants of the property and their successors in interest. Failure to comply with any of the conditions imposed in the approval of the tentative parcel map may result in the institution of revocation procedures.

Washoe County reserves the right to review and revise the conditions of approval related to this tentative parcel map should it be determined that a subsequent license or permit issued by Washoe County violates the intent of this approval.

For the purpose of conditions imposed by Washoe County, "may" is permissive and "shall" or "must" is mandatory.

Conditions of approval are usually complied with at different stages of the proposed project. Those stages are typically:

- Prior to recordation of a final map.
- Prior to obtaining a final inspection and/or a certificate of occupancy.
- Prior to the issuance of a business license or other permits/licenses.
- Some "conditions of approval" are referred to as "operational conditions." These conditions must be continually complied with for the life of the project.

The Washoe County Commission oversees many of the reviewing agencies/departments with the exception of the following agencies.

 The DISTRICT BOARD OF HEALTH, through the Washoe County Health District, has jurisdiction over all public health matters in the Health District. Any conditions set by the Health District must be appealed to the District Board of Health. FOLLOWING ARE CONDITIONS OF APPROVAL REQUIRED BY THE REVIEWING AGENCIES. EACH CONDITION MUST BE MET TO THE SATISFACTION OF THE ISSUING AGENCY.

Washoe County Planning and Building Division

1. The following conditions are requirements of the Planning and Building Division, which shall be responsible for determining compliance with these conditions.

Contact Name – Julee Olander, Planner, 775.328.3627, jolander@washoecounty.gov

- a. The applicant shall attach a copy of the action order approving this project to all permits and applications (including building permits) applied for as part of this tentative parcel map.
- b. The final map shall be in substantial compliance with all plans and documents submitted as part of this tentative parcel map application, and with any amendments imposed by the Parcel Map Review Committee. All documentation necessary to satisfy the conditions noted below shall accompany the final map when submitted to the County Engineer and the Planning and Building Division.
- c. The applicant shall comply with all the conditions of approval and shall submit a final map for signature by the Director of the Planning and Building Division within 22 months from the date of approval by the Parcel Map Review Committee. Each agency responsible for imposing conditions may determine whether its conditions must be fully completed or whether the applicant shall be offered the option of providing financial assurances as a means of assuring compliance.
- d. The final map shall contain the following jurat:

DIRECTOR OF PLANNING AND BUILDING CERTIFICATE

THE FINAL PARCEL MAP CASE NO. WTPM21-0019 MEETS ALL APPLICABLE STATUTES, ORDINANCES AND CODE PROVISIONS; IS IN SUBSTANTIAL CONFORMANCE WITH THE TENTATIVE MAP AND ITS CONDITIONS, WHICH ARE INCORPORATED HEREIN BY THIS REFERENCE, AND THOSE CONDITIONS HAVE BEEN SATISFIED FOR RECORDATION OF THIS MAP. THE OFFER(S) OF DEDICATION IS (ARE) REJECTED AT THIS TIME, BUT WILL REMAIN OPEN IN ACCORDANCE WITH NEVADA REVISED STATUTES CHAPTER 278.

THIS FINAL MAP IS APPROVED AND ACCEPTED THIS DAY	Y OF
, 20, BY THE DIRECTOR OF PLANNING	AND
BUILDINIG OF WASHOE COUNTY, NEVADA, IN ACCORDANCE V	WITH
NEVADA REVISED STATUTES 278.471 THROUGH 278.4725.	

KELLY MULLIN, DIRECTOR, PLANNING AND BUILDING DIVISION

e. The applicant has indicated that the proposed improvements will not exceed the major grading thresholds that require a special use permit. If the final construction drawings for the map include grading that exceeds the *Major Grading Permit Thresholds* listed in Article 438 Grading Standards, the applicant shall apply for a special use permit for grading; this approval may take up to three months to process. In addition, all related

- standards within the Washoe County Development Code shall be met on the construction drawings.
- f. The approval for this tentative parcel map does not include improvements for driveways to building pads. Grading for access to building pads, if they exceed the criteria stated in the previous condition, shall require a special use permit.
- g. A development agreement shall be prepared by the applicant and approved by the Board of County Commissioners via adoption of an ordinance before approval of a final plat. The development agreement shall comply in all respects with the requirements stated in the Warm Springs Specific Plan (particularly WSSP 8.1.1 and 8.1.2(b) and (c)) and the WSSP Development Standards Handbook Framework and shall be submitted to the Planning & Building Division within the Department of Community Services within 18 months of the approval of the tentative map by Washoe County. The Department of Community Services shall determine compliance with this condition.
- h. In accordance with the Warm Springs Specific Plan (WSSP), prior to recordation of any final map, the applicant shall comply with, and shall submit appropriate documentation to the Planning and Building Division demonstrating compliance with the WSSP.
- i. The applicant will be responsible to meet standards in Washoe County Code Section 110.226.10 (a), (d), (e) and (f).

Washoe County Engineering and Capital Projects

2. The following conditions are requirements of the Engineering and Capital Projects, which shall be responsible for determining compliance with these conditions.

Contact Name – Matthew Philumalee, 775.328.2315, <u>mphilumalee@washoecounty.gov</u>

- a. Comply with the conditions of the Washoe County technical check for this map.
- b. Add a section corner tie.
- c. Complete the Surveyor's Certificate.
- d. Add the FEMA floodplains to the map.
- e. Add the following note to the final map; "For each parcel created by this final map, access and drainage improvements meeting the requirements of Washoe County Development Code are required with said improvements to be included within an approved residential building permit."
- 6. All boundary corners must be set.

Washoe County Health District

3. The following conditions are requirements of Environment Health Services, which shall be responsible for determining compliance with these conditions.

Contact Name - Wes Rubio, PLS, 775.328.2610, wrubio@washoecounty.gov

- a. Each parcel requires a test trench to be performed under permit with the Health District to demonstrate suitability for underground sewage disposal.
- b. At the time of final signature, applicant must provide a paper or electronic copy of the parcel map with the test trench locations identified and include all test trench documentation.

Washoe County Water Management Planner Coordinator

4. The following conditions are requirements of Washoe County Water Management Planner Coordinator, who shall be responsible for determining compliance with these conditions.

Contact: Timber Wiess, 775.954.4626, twiess@washoecounty.gov

- a. The subject parcel is not near any municipal, quasi-municipal or private water delivery infrastructure; therefore, resulting parcels will rely on Individual Domestic wells as their source of domestic water supply.
- b. Washoe County code requires that the applicant for a parcel map with parcels served by an individual domestic well, to bring forth an approved and recorded "Affidavit of Relinquishment for Domestic Wells" by the Nevada State Engineer's office. The applicant shall complete the relinquishment process with the State Engineer's office and record the approved form with the County Recorder's office and submit a recorded copy to Washoe County as a pre-requisite to approval of their parcel map.
- c. Washoe County retains the authority to impose its own review and reject water rights which do not comply with Washoe County code and area plans. Therefore, a preview of water rights intended to support the project (prior to relinquishment process) will be helpful for both the applicant and Washoe County staff.
- d. The ground water rights subject to relinquishment MAY NOT be supplemental ground water which supplement primary surface water rights.
- e. The amount of water rights necessary is 2.50 acre-feet of ground water rights per newly created parcel according to the Warm Springs Area Plan and the Water Budget adopted in 1990. The original parcel is deemed exempt from the relinquishment process. In the way of an example, if one parcel is subdivided into a total of 4, there are 3 newly created parcels and one existing or remains thereof. This parcel map will create 3 newly created parcels which will require the relinquishment of 7.50 acre-feet of ground water rights.
- f. The water rights must be in good standing with the State of Nevada, with current title. The water rights must be from the same hydrographic basin as the lands subject to the parcel map and comply with the appropriate area plan.

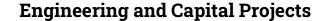
Palomino Valley General Improvement District (PVGID)

5. The following conditions are requirements of Palomino Valley General Improvement District (PVGID), who shall be responsible for determining compliance with these conditions.

Contact: Greg Dennis, 775.848.6788, palvalgid@gmail.com

- a. Any roadway and/or driveway connection with Broken Spur Road, or any other PVGID roadway easement, shall be designed and constructed in accordance with the procedures outlined in the attached Resolution No. F19-R1, Amendment of Resolution No. F13-R2 Procedure for Access to District Rights-of-Way. In the case of conflict with State or County regulations, the stricter regulation shall apply.
- b. 2. The only access to the four parcels created by this land division will be via the private access easement, as depicted on the application map. No other direct driveway or roadway connection with Broken Spur Road will be allowed.
- c. 3. The parcel map shall contain a waiver of protest for a roadway special assessment district or additional roadway maintenance fees assessed by the Palomino Valley General Improvement District or Washoe County.

*** End of Conditions ***





INTEROFFICE MEMORANDUM

PARCEL MAP REVIEW

DATE: December 12, 2022

T0: Julee Olander- Planner - Department of Community Services

Matthew Philumalee, PLS, Engineering and Capital Projects Division FROM:

SUBJECT: Parcel Map for: THE WEBB FAMILY TRUST

Parcel Map Case No.: WTPM21-0019

APN:077-130-17

Review Date: November 16, 2021

The Engineering and Capital Projects Division has reviewed the subject parcel map and the following conditions must be successfully completed prior to final approval of this application by the Division.

- 1. Comply with the conditions of the Washoe County technical check for this map.
- 2. Add a section corner tie.
- Complete the Surveyor's Certificate.
- 4. Add the FEMA floodplains to the map.
- 5. Add the following note to the final map; "For each parcel created by this final map, access and drainage improvements meeting the requirements of Washoe County Development Code are required with said improvements to be included within an approved residential building permit."
- 6. All boundary corners must be set.



 From:
 Lemon, Brittany

 To:
 Olander, Julee

 Cc:
 Way, Dale

Subject: WTPM21-0019 (Webb Family Trust) Conditions of Approval

Date: Tuesday, November 23, 2021 8:02:52 AM

Attachments: <u>image001.png</u>

Good Morning Julee,

We have no specific comments on this request beyond adopted codes and amendments.

Thank you.

Brittany Lemon

Fire Captain - Fire Prevention | Truckee Meadows Fire & Rescue

blemon@tmfpd.us | Office: 775.326.6079 | Cell: 775.379.0584

3663 Barron Way, Reno, NV 89511



"Committed to excellence, service, and the protection of life and property in our community"

From: Palomino Valley GID

To: Olander, Julee

Subject: Re: WTPM21-0019 Webb

Date: Friday, December 9, 2022 12:33:10 PM

Attachments: image001.png

image002.png image003.png image004.png image005.png

[NOTICE: This message originated outside of Washoe County -- DO NOT CLICK on links or open attachments unless you are sure the content is safe.]

Hello Julee,

The PVGID's conditions remain the same as those dated 11/15/2022.

Thank you, ~ Cathy

Cathy Glatthar
Assistant to the Board

On Fri, Dec 9, 2022 at 1:28 PM Olander, Julee < JOlander@washoecounty.gov > wrote:

This application has been delayed however the application is now ready to move forward. The layout of the parcels has changed. Have attached the application and the new layout. Please let me know if your comments/conditions are the same or changed. This is due by 1/2/23.

Thank you,



Julee Olander

Planner|Community Services Department- Planning & Building Division

jolander@washoecounty.us| Office: 775.328.3627 | Fax: 775.328.6133

1001 E. Ninth St., Bldg A., Reno, NV 89512



Palomino Alley General Improvement District

9732 Pyramid Hwy #407, Sparks, NV 89441

November 15, 2022

Julee Olander, Planner
Planning and Building Division
Via Email: jolander@washoecounty.gov

Re: REVISED CONDITIONS OF APPROVAL FOR

Tentative Parcel Map Case Number WTPM21-0019 (Webb Family Trust)

Dear Ms. Olander,

The Palomino Valley General Improvement District (PVGID) imposes the following condition of approval on the above referenced tentative parcel map case:

- Any roadway and/or driveway connection with Broken Spur Road, or any other PVGID roadway easement, shall be designed and constructed in accordance with the procedures outlined in the attached Resolution No. F19-R1, Amendment of Resolution No. F13-R2 - Procedure for Access to District Rights-of-Way. In the case of conflict with State or County regulations, the stricter regulation shall apply.
- The only access to the four parcels created by this land division will be via the private access easement, as depicted on the application map. No other direct driveway or roadway connection with Broken Spur Road will be allowed.
- 3. The parcel map shall contain a waiver of protest for a roadway special assessment district or additional roadway maintenance fees assessed by the Palomino Valley General Improvement District or Washoe County.

If you should have any questions, please contact me by email at palvalgid@gmail.com.

Sincerely,

Greg Dennis President

GD/cag

Attachment



November 15, 2022

Washoe County Community Services Planning and Development Division

RE: Broken Spur PM; APN 077-130-17

Temporary Parcel Map; WTPM21-0019

Dear Washoe County Staff:

The following conditions are requirements of the Washoe County Health District, Environmental Health Division, which shall be responsible for determining compliance with these conditions.

Contact Name - Wesley Rubio - wrubio@washoecounty.us

- a) WCHD-EHS has reviewed the above parcel map, proposing to create 4 parcels. Each parcel requires a test trench to be performed under permit with the Health District to demonstrate suitability for underground sewage disposal.
- b) At the time of final signature, applicant must provide a paper or electronic copy of the parcel map with the test trench locations identified and include all test trench documentation.

If you have any questions or would like clarification regarding the foregoing, please contact Wes Rubio, EHS Supervisor at wrubio@washoecounty.us regarding all Health District comments.

Sincerely.

Wesley Rubjo, MPH, REHS

EHS Supervisor

Environmental Health

Washoe County Health District





WASHOE COUNTY

COMMUNITY SERVICES INTEGRITY COMMUNICATION SERVICE

P.O. Box 11130 Reno, Nevada 89520-0027 Phone: (775) 328-3600 Fax: (775) 328-3699

November 16, 2021

TO: Julee Olander, Planner, CSD, Planning & Development Division

FROM: Vahid Behmaram, Water Management Planner Coordinator, CSD

SUBJECT: Tentative Parcel Map Case Number WTPM21-0019 (Webb Family Trust)

Project description:

The applicant is proposing to approve a tentative parcel map dividing a 40.01 acre parcel into four 10.0 acre parcels.

The property is located at 3325 Broken Spur Rd., Assessor's Parcel Number: 077-130-17. Water will be provided by individual domestic wells, and sewage disposal will be by individual septic systems.

The Community Services Department (CSD) recommends approval of this project with the following Water Rights conditions:

- 1) The subject parcel is not near any municipal, quasi-municipal or private water delivery infrastructure; therefore, resulting parcels will rely on Individual Domestic wells as their source of domestic water supply.
- 2) Washoe County code requires that the applicant for a parcel map with parcels served by an individual domestic well, to bring forth an approved and recorded "<u>Affidavit of Relinquishment for Domestic Wells</u>" by the Nevada State Engineer's office. The applicant shall complete the relinquishment process with the State Engineer's office and record the approved form with the County Recorder's office and submit a recorded copy to Washoe County as a pre-requisite to approval of their parcel map.
- 3) Washoe County retains the authority to impose its own review and reject water rights which do not comply with Washoe County code and area plans. *Therefore, a preview of water rights intended to support the project (prior to relinquishment process) will be helpful for both the applicant and Washoe County staff.*
- 4) The ground water rights subject to relinquishment MAY NOT be supplemental ground water which supplement primary surface water rights.
- 5) The amount of water rights necessary is 2.50 acre-feet of ground water rights per newly created parcel according to the Warm Springs Area Plan and the Water Budget adopted in 1990. The original parcel is deemed exempt from the relinquishment process. In the way of an example, if one parcel is subdivided into a total of 4, there are 3 newly created



WASHOE COUNTY

COMMUNITY SERVICES INTEGRITY COMMUNICATION SERVICE

P.O. Box 11130 Reno, Nevada 89520-0027 Phone: (775) 328-3600 Fax: (775) 328-3699

parcels and one existing or remains thereof. This parcel map will create 3 newly created parcels which will require the relinquishment of 7.50 acre-feet of ground water rights.

6) The water rights must be in good standing with the State of Nevada, with current title. The water rights must be from the same hydrographic basin as the lands subject to the parcel map and comply with the appropriate area plan.

BRADLEY CROWELL Director

ADAM SULLIVAN, P.E. State Engineer



DEPARTMENT OF CONSERVATION AND NATURAL RESOURCES DIVISION OF WATER RESOURCES

901 South Stewart Street, Suite 2002 Carson City, Nevada 89701-5250 (775) 684-2800 • Fax (775) 684-2811 http://water.nv.gov

December 3, 2021

To:

Julie Olander

Washoe County Community Services Department

Planning and Building Division

1001 East 9th Street Reno, NV 89512

Re:

Tentative Subdivision Review No. 21190-T, Permit None

Name:

Webb Family Trust

County:

Washoe County - Palomino Valley, Grass Valley Road and Sharrock Road

Location:

The NW¼ SE¼ of Section 16, Township 22 North, Range 21, East, MDB&M.

Plat:

Final: Four lots totaling approximately 40.01 acres and being Washoe County

Assessor's Parcel Number 077-130-17.

Water Service Commitment

Allocation:

No water has been dedicated to this project. Applicant proposes to drill domestic

wells.

Owner-

Webb Family Trust

Developer:

910 Fox Glove Court

Walnut Creek, CA 91789

Engineer:

Odyssey Engineering, Inc. 895 Roberta Lane, Suite 104

Sparks, NV 89431

Washoe County Community Services Department December 3, 2021 Page 2

Water

Supply:

None

General:

A subdivision map was presented and approved by this office on December 3, 2021, as described on the *Webb Family Trust* map.

A portion of Permit 15326, Certificate 5055, held in the name of Palomino Farms, LLC is appurtenant to the described lands in this proposed project. The lands of the proposed project lie within the Truckee Meadows Water Authority service area. Any water used on the described lands should be provided by an established utility or under permit issued by the State Engineer's Office.

All waters of the State belong to the public and may be appropriated for beneficial use pursuant to the provisions of Chapters 533 and 534 of the Nevada Revised Statutes (NRS), and not otherwise.

Any water or monitor wells, or boreholes that may be located on either acquired or transferred lands are the ultimate responsibility of the owner of the property at the time of the transfer and must be plugged and abandoned as required in Chapter 534 of the Nevada Administrative Code. If artesian water is encountered in any well or borehole it shall be controlled as required in NRS § 534.060(3).

Municipal water service is subject to Truckee Meadows Water Authority rules and regulations and approval by the Office of the State Engineer regarding water quantity and availability.

A Will Serve from Truckee Meadows Water Authority and mylar map of the proposed project must be presented to the State Engineer for approval and signed through his office prior to development.

Action:

Recommend disapproval concerning water quantity as required by statute for <u>Webb</u> <u>Family Trust</u> subdivision.

Best regards,

Dan Randles

Supervisor III, Water Rights

DIRkm

cc:

Division of Real Estate

Public Utilities Commission of Nevada

Webb Family Trust

Odyssey Engineering, Inc.

Tentative Parcel Map

Washoe County Code (WCC) Chapter 110, Article 606, Tentative Parcel Map, prescribes the requirements for and waiver of, parcel maps. A parcel map shall be required for all subdivisions, merger, and re-subdivision of existing lots, and common-interest communities consisting of four (4) or fewer units. The Parcel Map Review Committee shall approve, conditionally approve, or deny the tentative parcel map within sixty (60) days of the date that the application is determined to be complete. See WCC 110.606, for further information.

Development Application Submittal Requirements

This sheet must accompany the original application and be signed by the Professional Land Surveyor.

- 1. Fees: See Master Fee Schedule. Bring payment with your application to Community Services Department (CSD). Make check payable to Washoe County. There may also be a fee due to the Engineering Department for Technical Plan Check.
- 2. Development Application: A completed Washoe County Development Application form.
- 3. **Owner Affidavit:** The Owner Affidavit must be signed and notarized by all owners of the property subject to the application request.
- 4. **Proof of Property Tax Payment:** The applicant must provide a written statement from the Washoe County Treasurer's Office indicating all property taxes for the current quarter of the fiscal year on the land have been paid.
- 5. **Application Materials:** The completed Tentative Parcel Map Application materials.
- 6. **Title Report:** A preliminary title report, with an effective date of no more than one hundred twenty (120) days of the submittal date, by a title company which provides the following information:
 - Name and address of property owners.
 - · Legal description of property.
 - Description of all easements and/or deed restrictions.
 - Description of all liens against property.
 - Any covenants, conditions and restrictions (CC&Rs) that apply.

Submit Title Report with "Original Packet" only. You may be requested to provide additional copies, but do not include Title Report in other copies of the packet.

- Development Plan Specifications: (If the requirement is "Not Applicable," please check the box preceding the requirement.)
 - a. Map to be drawn using engineering scales (e.g. scale 1" = 100', 1" = 200', or 1" = 500' unless a prior approval is granted by the County Surveyor) showing all streets and ingress/egress to the property and must meet NRS standards as specified in NRS 278.466.
 - ☐ b. Property boundary lines, distances and bearings.
 - □ c. Contours at five (5) foot intervals or two (2) foot intervals where, in the opinion of the County Engineer, topography is a major factor in the development.
 - d. The cross sections of all right-of-ways, streets, alleys or private access ways within the proposed development, proposed name and approximate grade of each, and approximate radius of all curves and diameter of each cul-de-sac.
 - e. The width and approximate location of all existing or proposed easements, whether public or private, for roads, drainage, sewers, irrigation, or public utility purposes.
 - f. If any portion of the land within the boundary of the development is subject to inundation or storm water overflow, as shown on the adopted Federal Emergency Management Agency's Flood Boundary and Floodway Maps, that fact and the land so affected shall be clearly

1

shown on the map by a prominent note on each sheet, as well as width and direction of flow of each water course within the boundaries of the development.

- g. The location and outline to scale of each existing building or structure that is not to be moved in the development.
- ☐ h. Existing roads, trails or rights-of-way within the development shall be designated on the map.
- i. Vicinity map showing the proposed development in relation to the surrounding area.
- □ j. Date, north arrow, scale, and number of each sheet in relation to the total number of sheets.
- k. Location of snow storage areas sufficient to handle snow removed from public and private streets, if applicable.
- All known areas of potential hazard including, but not limited to, earth slide areas, avalanche areas or otherwise hazardous slopes, shall be clearly designated on the map. Additionally, active fault lines (post-Holocene) shall be delineated on the map.
- 8. Street Names: A completed "Request to Reserve New Street Name(s)" form (included in application packet). Please print all street names on the Tentative Map. Note whether they are existing or proposed.
- 9. Packets: Four (4) packets and a flash drive any digital documents need to have a resolution of 300 dpi. One (1) packet must be labeled "Original" and contain a signed and notarized Owner Affidavit. Each packet shall include an 8.5" x 11" reduction of any large format sheets included in the application. These materials must be readable. Labeling on these reproductions should be no smaller than 8 point on the 8½ x 11" display. Each packet shall include: one (1) 8.5" x 11" reduction of any applicable site plan, development plan, and/or application map. Large format sheets should be included in a slide pocket(s). Any specialized reports identified above shall be included as attachments or appendices and be annotated as such.

Notes:

- (i) Application and map submittals must comply with all specific criteria as established in the Washoe County Development Code and/or the Nevada Revised Statutes.
- (ii) Based on the specific nature of the development request, Washoe County reserves the right to specify additional submittal packets, additional information and/or specialized studies to clarify the potential impacts and potential conditions of development to minimize or mitigate impacts resulting from the project. No application shall be processed until the information necessary to review and evaluate the proposed project is deemed complete by the Director of Planning and Building.
- (iii) All oversized maps and plans must be folded to a 9" x 12" size.

I hereby certify, to the best of my knowledge,, all information contained in this application is correct and meets all Washoe County Development Code requirements.

Professional Land Surveyor

PLS 16444

Washoe County Development Application

Your entire application is a public record. If you have a concern about releasing personal information, please contact Planning and Building staff at 775.328.6100.

Project Information	S	staff Assigned Case No.:		
Project Name: Re-Par	cel of APN:	077-130-17		
Description: access to the cen	ter of the existing parce	ded equally into four (4) new parce I from Broken Spur Road. Each ne ells and on-site sewage disposal.		
Project Address: 3325 Broken	Spur Road, Washoe Co	ounty, NV 89510		
Project Area (acres or square t	eet): 40.01acre			
Project Location (with point of	reference to major cross	streets AND area locator):		
2 miles south of Whiskey Spring	s Road, 0.4miles north	of Sharrock Road, 0.25miles east	of Grass Valley Road	
Assessor's Parcel No.(s):	Parcel Acreage:	Assessor's Parcel No.(s):	Parcel Acreage:	
077-130-17	40.01			
Indicate any previous Wash Case No.(s). None	noe County approval	s associated with this applica	tion:	
Applicant Ir	nformation (attach	additional sheets if neces	sary)	
Property Owner:		Professional Consultant:		
Name: Webb Family Trust		Name: Reno Tahoe Geo Assoc	ciates, INc.	
Address: 910 Fox Glove Court		Address: P.O. Box 18449		
Walnut Creek, CA	Zip: 91789	Reno, NV	Zip: 89511	
Phone: (949) 397-0932 Fax: n/a		Phone: (775) 853-9100	Fax:	
Email:alan_fu@outlook.com		Email: CCarnes@rtgeo.com		
Cell: n/a	Other: n/a	Cell: (775) 741-2300	Other: n/a	
Contact Person; Alan Franco		Contact Person: Chad E. Carnes, P.E.		
Applicant/Developer:		Other Persons to be Contacted:		
Name: Webb Family Trust		Name; n/a		
Address: 910 Fox Glove Cour		Address:		
Wal-nut Creel, CA	Zip: 91789		Zip:	
Phone: (949) 397-0932 Fax:		Phone:	Fax:	
Email: alan_fu@outlook.com		Email:		
Cell: n/a	Other: n/a	Cell:	Other:	
Contact Person:Alan Franco		Contact Person:		
	For Office	Use Only		
Date Received:	Initial:	Planning Area:		
County Commission District:		Master Plan Designation(s):		
CAB(s):		Regulatory Zoning(s):		

Tentative Parcel Map Application Supplemental Information

(All required information may be separately attached)

1.	What is the	location (address	or distance and	direction from	nearest intersection)?
----	-------------	-------------------	-----------------	----------------	------------------------

2 miles south of Whiskey Springs Road, 0.4miles north of Sharrock Road

a. Please list the following:

APN of Parcel	Land Use Designation	Existing Acres
077-130-17	LDS 53%/GR 47%	40.01

2. Please describe the existing conditions, structures, and uses located at the site:

Site is un-developed with no roads or utilities. It is sparsely vegetated and slopes gently to the southeast from the northwest.

3. What are the proposed lot standards?

	Parcel 1	Parcel 2	Parcel 3	Parcel 4
Proposed Minimum Lot Area	10 acres			
Proposed Minimum Lot Width	660 feet			

4. For parcel with split zoning what is the acreage/square footage of each zoning in the new parcels?

	Parcel 1	Parcel 2	Parcel 3	Parcel 4
Proposed Zoning Area	10 acres			
Proposed Zoning Area	660 feet			

5. Was the parcel or lot that is proposed for division created (recorded) within the last 5 years? (If yes, public review of the parcel map will be required. See Planning and Building staff for additional materials that are required to be submitted.)

☐ Yes	■ No
□ 162	INO

6. Utilities:

a. Sewer Service	On-site sewage disposal systems (septic tank and leach field)
b. Electrical Service/Generator	Connection to existing overhead power from NV Energy
c. Water Service	On-site domestic wells

- 7. Please describe the source of the water facilities necessary to serve the proposed tentative parcel map:
 - a. Water System Type:

Individual wells		
Private water	Provider:	
Public water	Provider:	

	b.	Availab	e:						
		■ N	ow	<u> </u>	l-3 year	s _		3-5 years	☐ 5+ years
	C.	Washoe	e County Cap	ital Improv	ements	Program	n proje	ect?	
		□ Ye	es				No		
8.	Wh	hat sewer services are necessary to accommodate the proposed tentative parcel map? Sewage System Type:							
		☐ In	dividual septi	c Indivi	dual sys	tems des	gned a	and sized per percola	tion test information
			ublic system	Provide	er:				
	b.	Availabl	e:						
		■ N	OW	D 1	I-3 year	S		3-5 years	☐ 5+ years
	C.	Washoe	e County Cap	ital Improv	ements	Program	proje	ect?	
		□ Ye	es				No		
9.	Plea requ	quiremer	nts, requires to	the dedicat	tion of v	vater righ	ts to \ rights	Nashoe County who	er and Sewer Resource en creating new parcels. e should dedication be
	-	Certifica						e-feet per year	
	C.	Surface	Claim #					e-feet per year	
	d.	Other, #	‡				_	e-feet per year	
	Title of those rights (as filed with the State Engineer in the Division of Water Resources of the Department of Conservation and Natural Resources):								
10.	des	cribe the		proposal v	vill have	on the	wetlan		ry delineation map and wetlands may require a
		Yes	☑ No	If yes, in	clude a	separate	set of	attachments and m	iaps.
11.	yes	, and thi		nd parcel i	map div	iding this			ignificant ridgelines?(If side Development of the
		Yes	☑ No	If yes, in	clude a	separate	set of	f attachments and m	naps.

7

12.	subje Hydr	ect to a	valar Resou	nches, irce as	eologic hazards such as active faults; hillside or mountainous areas; is it landslides, or flash floods; is it near a water body, stream, Significant defined in Article 418, or riparian area such as the Truckee River, and/or an arge
		Yes		No	If yes, include a separate set of attachments and maps.
13.	Cour		lopm		map involve common open space as defined in Article 408 of the Washoe de? (If so, please identify all proposed non-residential uses and all the open
		Yes		No	If yes, include a separate set of attachments and maps.
14.					osed, will the community be gated? If so, is a public trail system easement division?
	The	re will b	еас	ommon	use cul-de-sac which will not be gated.
15.					policies of the adopted area plan in which the project is located that require policies and how does the project comply.
		Yes		No	If yes, include a separate set of attachments and maps.
16.					area plan modifiers in the Development Code in which the project is located If so, which modifiers and how does the project comply?
	n/a				
17.					article 418, Significant Hydrologic Resources? If yes, please address Special rithin Section 110.418.30 in a separate attachment.
		Yes		No	If yes, include a separate set of attachments and maps.
Ple	ase o	omnlet	e the	follow	Grading ing additional questions if the project anticipates grading that involves:
(1) bui imp cub yard per pro roa dra	Distuiding porteo de van de va	urbed a s and d and p ards of o be exceeds design s and n	rea e lands lacece earth cavat hen s any n pla ot dis	exceedi scaping d as fil to be ted, wh structu y of th in for a	ng twenty-five thousand (25,000) square feet not covered by streets, g; (2) More than one thousand (1,000) cubic yards of earth to be I in a special flood hazard area; (3) More than five thousand (5,000) imported and placed as fill; (4) More than one thousand (1,000) cubic ether or not the earth will be exported from the property; or (5) If a re will be established over four and one-half (4.5) feet high. If your e above criteria, you shall either provide a preliminary grading and review OR if these criteria are exceeded with the final construction at the Tentative Parcel Map Application, you shall be required to apply grading and you will be delayed up to three months, if approved.
18.	How	many c	ubic y	yards of	material are you proposing to excavate on site?
	Th	nere	wi	II be	e no export from the site.

19. How many cubic yards of material are you exporting or importing? If exporting of material is anticipated, where will the material be sent? If the disposal site is within unincorporated Washoe County, what measures will be taken for erosion control and revegetation at the site? If none, how are you balancing the work on-site?

Approximately 250 cubic yards of import fill will be required to surface the common use cul-de-sac. Approximately 800 cubic yards of import will be required for each residence building pad to build in FEMA flood zone A. Building pad fill will be imported from a material pit source on an individual lot development basis.

20. Can the disturbed area be seen from off-site? If yes, from which directions, and which properties or roadways? What measures will be taken to mitigate their impacts?

No. The raising of building pads to build in a flood zone will not provide visual impact from the surroundings.

21. What is the slope (Horizontal/Vertical) of the cut and fill areas proposed to be? What methods will be used to prevent erosion until the revegetation is established?

Property is essentially flat. Slopes will be less than 10percent.

22. Are you planning any berms and, if so, how tall is the berm at its highest? How will it be stabilized and/or revegetated?

There will be no berms.

23. Are retaining walls going to be required? If so, how high will the walls be, will there be multiple walls with intervening terracing, and what is the wall construction (i.e. rockery, concrete, timber, manufactured block)? How will the visual impacts be mitigated?

There will be no retaining walls.

24. Will the grading proposed require removal of any trees? If so, what species, how many, and of what size?

There are no trees on site.

25. What type of revegetation seed mix are you planning to use and how many pounds per acre do you intend to broadcast? Will you use mulch and, if so, what type?

Re-vegetation of disturbed areas will be provided with landscaping of individual lots. No re-vegetation will be required as part of common use roadway construction.

26.	How are vo	ou providing	temporary	irrigation	to the	disturbed	area?
20.	I IUW ale yo	o providing	terriporary	IIIIgation	to tile	uistui beu	al ca:

No te	emporary irrigati	on will be requ	uired.		

27. Have you reviewed the revegetation plan with the Washoe Storey Conservation District? If yes, have you incorporated their suggestions?

Yes and it	does not apply	to the propo	sed re-parc	eling.	

28. Surveyor:

Name	Rusty Combest	
Address	895 Roberta Ln Suite 104, Sparks, NV 89431	
Phone	(775) 359-3303	
Cell	n/a	
E-mail	rusty@odysseyreno.com	
Fax	n/a	
Nevada PLS#	16444	

PITCHER HEIGHTER THIS IS TO CORTEST THAT THE OFFICE CROSSINGLY ROLLING FRED WERD AND LINON SLE WERR, TRUSTEDS OF THE WERR PARKLY TRUST, AND THE OFFICES OF THE TRUCT OF LINON DEPTEMBRIED ON THIS FLAT AND MAS CONSISTENT OF THE PROPARATION AND RECOGNATION OF THIS FLAT AND HAS THE SLEET TO THE PROPARATION OF THIS FLAT AND THAT THE SLEET IS SECTION OF THE SLEET TO THE PROPAGATION OF THIS FLAT AND THAT THE SLEET SLEET THE SLEET DATE: __ DATE: _ NAME UNDA SE EN NOTARY PUBLIC HERTISCHATE COUNTY OF THIS POTERADAT WAS REDUCED THE OFFICE HE ON __ BY MEHAD O MERCHANT THO PERSONALLY APPEARED SEFORE ME. A NOTION PLANCE, BY A SOMEWELLED THAT HE EXECUTED THE ABOVE ASTRABANT. HOTARY PUBLIC THY COMMESSION EXPRESS ___ NUTARY PURITY (HERTITICATE STATE OF _ -- }ss COUNTY OF_

TITLE COMPANY CERTIFICATE

THIS PETRLEDIT HIS ACREDITIED HETTE HE ON .

THE UNDERSONED MEMBERY CORTIFIES THAT THIS FLAT MAS BEEN COMMINED AND THE OWNER SHOWN MEMBERS IS THE RECORD OWNER OF SAID LANGE THAT THERE ARE NO LIBROR OF RECORD AGAINST THAT OWNERS FOR MEMBERS ARE RECORD AS LOCAL THAT CONTROL WANGEVER, REPORTAL OF LAYER AT THESE CALLETTED AS TAKES OR SPECIAL ASSESSMENTS, THAT NO ONE HOLDS OF RECORD A SECURITY INTEREST IN THE LAND TO BE CHARD.

TICOR TITLE OF NEVADA, INC.

HOTORY FLEET MY COMMISSION DOTTES _

BY	WILE	DATE

ST METHOD IN SPREAMENT WHO PERSONALLY APPEARED BEFORE ME. A MICHAELY RABLE, WHO ACCOUNTEDED THAT HE CONTRACT THE ABOVE INSTRUMENT.

SECURIT INTEREST HOLDERS GERITFICATE

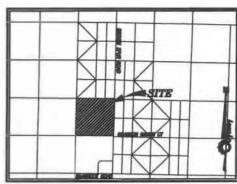
PCD SERVICING, LLC, AS BENEFICIARY, UNDER DEEDS OF TRUST DOCUMENT MANEER SOOSSED RECORDED PERRUARY SO, 2020 THE OFFICIAL RECORDS OF MASSICE COUNTY NEVADA, HEREBY CONSENTS TO THE PREPARATION AND RECORDATION OF THIS PLAY PER SEPARATE DOCUMENT NO.

DTUTT COMPANIES CERTIFICATE

THE LITELITY EASEMENTS SHOWN ON THIS PLAT TO BE RELINQUISNED, GRANTED ON TO REMAIN HAVE BEEN CHECKED, ACCEPTED AND APPROVED BY THE UNDERSIGNED CAILLE TY, AND PLUSIES LITELITY COMPANIES.

CHARTER COMMUNICATIONS D/B/A AT&T NEVADA BIT:	DATE
MENTA PAINTE POWER COMPANY O A A A V DEWAY ON A A NO DEWAY ON A A NO DEWAY ON A DEW	DATE

EVICA FEU TELEPHENE COMPANY.... HT. CLEF COOPER TILE, MOR OSP PLANNING DATE



VICTORY MAP MOT TO SOME

- THE NATURAL GRANAGE SHALL NOT BE AFFEED BY THE AFRONDEDIT OF THESE
- 1. PARIC UTILITY EASIENTS ARE NEVERY GRANTED 10' IN MIDTH CENTERED ON ALL MERICH PROPERTY LINES.
- 2. PUBLIC UTILITY EASTMENTS SHALL INQUIDE USE BY CHELE TELEVISION.
- GRANACE EASTERN'S ARE HEREBY GRANTED 10' IN MIDTH CENTERED ON ALL INTERIOR PROPERTY LINES.
- 4. A PUBLIC UTILITY EASEMENT IS NETIENT GRANTED WITHIN EACH PARCEL FOR THE EXCLUSIVE PUBLICS OF INSTALLING AND MAINTAINING UTILITY EXPINED PAGLITES TO THAT PARCEL, WITH 18K WORT TO COST WAIT PARCEL. WITH 36D UTILITY FACULTIES FOR THE PARCELS OF PARCEL OF THE CHARGES, WITHIN AND THE UTILITY COMPANY OF THE OWNERS OF RECORD AT THAT THE OF INSTALLATION AND THE UTILITY COMPANY.
- ALL PROPENTIES, RELARDLESS IF THEY ARE LOCATED WITHIN OR OUTSIDE OF A FEMA RESIDENCE FLOOD ZINC, MAY BE SUBJECT TO FLOODING. THE PROPERTY OWNER IS RESUMED TO MARTIAN ALL DRAMAKE SANDENIST AND MATRIAL COMMANDS AND MOT PERFORM OR ALLOW METERATIED AND MARTHONED MODIFICATIONS TO THE PROPERTY THAT MAY MAKE CETIMEDITIES MAKES TO SANDENISMOSO PROPERTIES.
- 6. A 50' PRIMATE RESPROCAL ACCESS CASEMENT, AND CHERGENCY ACCESS CASEMENT IS HEREBY GRANTED FOR THE REDETIT OF PARCELS A, B, C, AND D, AS SHOWN HEREBAL
- FOR EACH PARCEL CREATED BY THIS FINAL MAP, ACCESS AND DRAWAGE BHINDBARTS METHON THE REQUESTED TO BE ANGLED WITH CREATIFIED TO CODE ARE REQUESTED WITH SUID INFORMEDITS TO BE INCLUDED WITHIN AN APPROVED RESERVOIL GREATER PERSON.

SURVEYOR'S CERTIFICATE

I, IEDLY R. COMMENT, A PROFESSIONAL LAND SURVEYOR LICENSED IN THE STATE OF NEVADA. CERTIFY THAT

- 1. THIS PLAT REPRESENTS THE RESILTS OF A SURVEY CONCLUTED UNDER MY DIRECT SUPERISON AT THE DISTANCE OF RT MERCHANT, LLC.
- 2 THE LANDS SURVEYED LE WITHIN THE NE 1/4 OF THE SE 1/2 OF SECTION 16, T22N, RITE MIDIL AND THE SURVEY WAS COMPLETED ON _
- J. THIS PLAT COMPLES WITH ALL OF THE APPLICABLE STATE STATUTES AND ANY LOCAL GROWINGS IN EFFECT ON THE DATE THAT THE COVERING GODY GAVE ITS FRIAL APPRICAL.
- 4. THE MONAMENTS DEPICTED ON THE PLAT ARE OF THE CHARACTER SHOWN, OCCUPY THE PUSTTORS ROBGATED AND ARE OF SUFFRENT MARKET AND CHARGELTY.

BITTY W THERES! DIS" EXIFICATE NO. 18444



TAT (177-130-17

THE UNDERSTORD MERBEY CERTIFIES THAT ALL PROPERTY DAGS ON THE LAND FOR THE FISIAL YEAR MAYE BEEN PAID AND THAT THE FULL ANDART OF ANY DEPOTED PROPERTY DAGS FOR THE COMPETION OF THE PROPERTY FROM ASSICULTURAL USE MAS BEEN PAID PURSUANT TO NOS 3011/2006.

NAME COUNTY THE SAFER	DATE

DISTRICT BOARD OF HEALTH CERTIFICATE

THIS MAP IS AFFROND BY THE WASHE COUNTY DISTRICT BOARD OF NEALTH, THIS AFFRONAL CONCERNS STRING COSTOCAL, INVIDE POLITICAL, INVIDE COLUMBA, INVIDE COLUMBA, INVIDE COLUMBA, INVIDE COLUMBA, INVIDENCE AFFOLKATION OF THE MODIFICATION OF THE MODIFICATION OF THE MOSION OF THE INVIDENCE AND PROMISON OF THE INVIDENCE AND THE MOSION OF THE MOSION

DIRECTOR OF PLANNING AND BUILDING CERTIFICATE

THE FINAL PARCEL MAP CASE NO.

CODE PROVISIONS: IS IN SUBSTAINFAL CONFORMANCE WITH THE TENTATIVE MAP AND ITS CONDITIONS, WHICH ARE INCORPORATED HEREIN BY THIS REPERINCE, AND THOSE CONDITIONS HAVE BEEN SATISFED FOR RECORDATION OF THIS MAP, THE OFFERS') OF DEDICATION IS (ARE) REJECTED AT THIS TIME, BUT WILL REMAIN OFFER IN ACCORDANCE WITH NEWBOA REVISED STATUTES CHAPTER 278. THIS FINAL MAP APPROVED HAD ACCOPTED AT THIS TIME, BUT WILL REMAIN OFFER IN ACCORDANCE WITH NEWBOA REVISED STATUTES CHAPTER 278. THIS FINAL MAP DEDICTOR OF PLANING AND BLICABLING OF WASHING COUNTY, NEVADA, IN ACCORDANCE WITH NEVADA REVISED STATUTES 278.471 PROGRAM 278.475 THE DESICTOR OF PLANING AND BLICABLY OF WASHING COUNTY, NEVADA, IN ACCORDANCE WITH NEVADA REVISED STATUTES 278.471 PROGRAM 278.475 THE DESICTOR OF PLANING AND BLICABLY AREASED STATUTES.

MOJRA HALENSTEIN, DIRECTOR, PLANNING AND HURDING DIVESTON

VATER AND REVER RESOURCE RECOURSE LEAVE CHESTIFICATE

THE PROJECT / DESIGNATION OF THIS HAP IS IN CONTRACTOR OF ARRICL 422 OF MASKE COUNTY CHAPTER 110 (DEVELOPMENT CODE.)

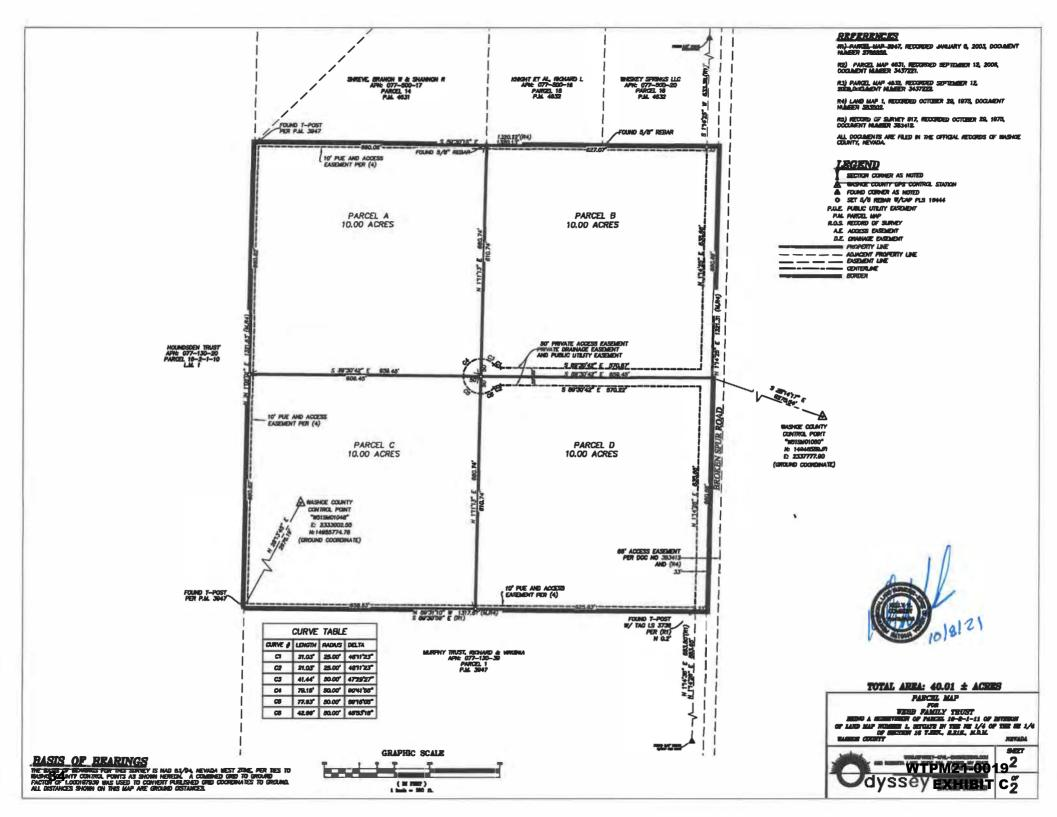
GLSHOE (COLINTY	COMMENTY	MINOE	GEPARTMENT
----------	---------	----------	-------	------------

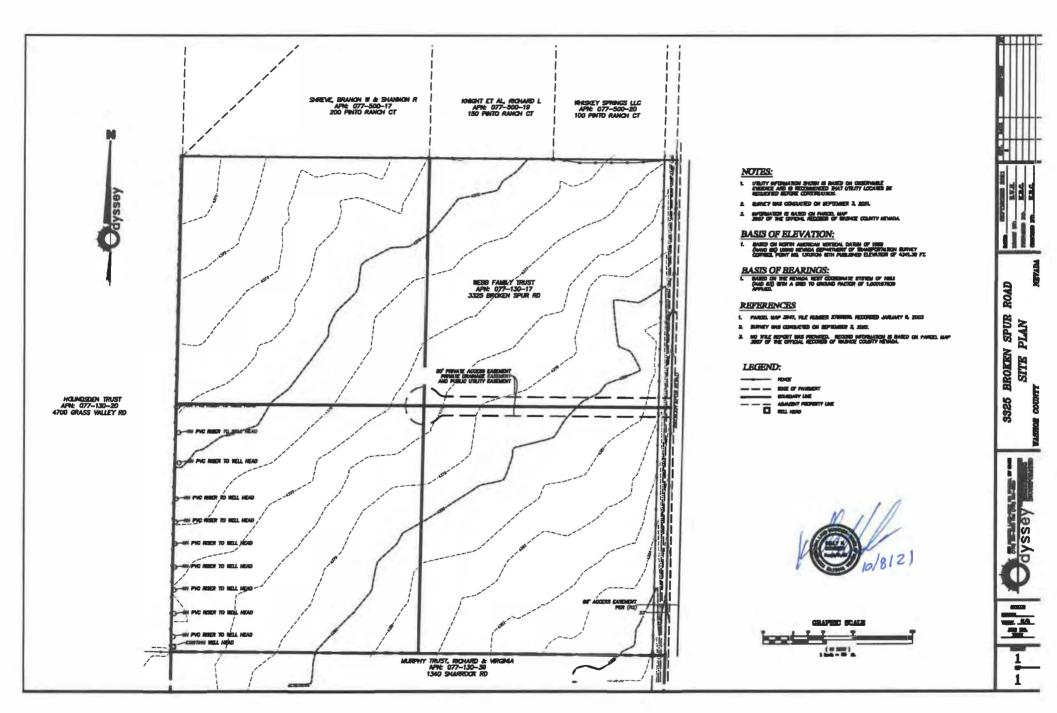
DATE

MIE NO. STATE STOP ASSOCIATE AT THE ASSOCIATED ON THE ___DAY OF _ SOL AL MINUTES PAST_ COLOCK __M. OFFICIAL RECORDS OF MARKOT COUNTY, MENDA SOLE & HORK

FANGEL MAP
FOR THE TRUST
MENG A SUBDITION OF PARCEL 10-5-1-11 OF DIVISION
OF LIND MAP PROMISE I, SETUDIE IN THE NO. 1/4 OF THE SE 1/4
WASHING COURTY
WASHING COURTY PARCEL MAP SHET

dyssey EXHIBIT C





OWNER'S CERTIFICATE THIS IS TO CERTIFY THAT THE UNDERSIGNED. ROMMIE FRED WEBB AND LINDA SUE WEBB. TRUSTEES OF THE WEBB FAMILY TRUST, ARE THE OWNERS OF THE TRACT OF LAND REPRESENTED ON THIS PLAT AND HAS CONSENTED TO THE PREPARATION AND RECORDATION OF THIS PLAT AND THAT THE SAME IS EXECUTED IN COMPLIANCE WITH AND SUBJECT TO THE PROVISIONS OF N.R.S. 278. THE 50' PRIVATE ACCESS AND EMERGENCY EASEMENT AND THE 50' PRIVATE RECIPROCAL ACCESS AND EMERGENCY EASEMENT IS HEREBY GRANTED. THE PUBLIC UTILITY EASEMENTS AS SHOWN HEREON ARE HEREBY GRANTED TOGETHER WITH THE RIGHT OF ACCESS TO ALL PUBLIC UTILITIES AND CABLE TV COMPANIES, THEIR SUCCESSORS AND ASSIGNS.

BY:	DATE:
NAME: ROMMIE FRED WEBB	
BY:	DATE:
NAME: LINDA SUE WEBB	

NOTARY PUBLIC CERTIFICATE

STATE OF	
BY <u>MICHAEL D. MERCHANT</u> WHO PERSONALLY APPEARED BEFORE ME, A NOTAI PUBLIC, WHO ACKNOWLEDGED THAT HE EXECUTED THE ABOVE INSTRUMENT.	₹Y
NOTARY PUBLIC (MY COMMISSION EXPIRES)	

NOTARY PUBLIC CERTIFICATE

STATE OF
BY <u>MICHAEL D. MERCHANT</u> WHO PERSONALLY APPEARED BEFORE ME, A NOTARY PUBLIC, WHO ACKNOWLEDGED THAT HE EXECUTED THE ABOVE INSTRUMENT.
NOTARY PUBLIC (MY COMMISSION EXPIRES)

TITLE COMPANY CERTIFICATE

THE UNDERSIGNED HEREBY CERTIFIES THAT THIS PLAT HAS BEEN EXAMINED AND THE OWNER SHOWN HEREON IS THE RECORD OWNER OF SAID LAND: THAT THERE ARE NO LIENS OF RECORD AGAINST THE OWNERS FOR DELINQUENT STATE, COUNTY, MUNICIPAL, FEDERAL OR LOCAL TAXES COLLECTED AS TAXES OR SPECIAL ASSESSMENTS: THAT NO ONE HOLDS OF RECORD A SECURITY INTEREST IN THE LAND TO BE DIVIDED.

TICOR TITLE OF NEVADA, INC.

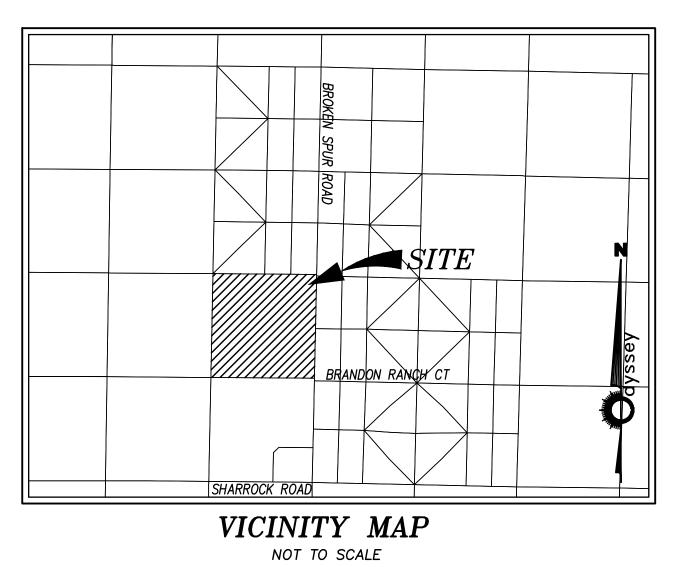
SECURITY INTEREST HOLDERS CERTIFICATE

PCD SERVICING, LLC, AS BENEFICIARY, UNDER DEEDS OF TRUST DOCUMENT NUMBER 5005580 RECORDED FEBRUARY 28, 2020 THE OFFICIAL RECORDS OF WASHOE COUNTY NEVADA, HEREBY CONSENTS TO THE PREPARATION AND RECORDATION OF THIS PLAT PER SEPARATE DOCUMENT NO.____

UTILITY COMPANIES' CERTIFICATE

THE UTILITY EASEMENTS SHOWN ON THIS PLAT TO BE RELINQUISHED, GRANTED OR TO REMAIN HAVE BEEN CHECKED, ACCEPTED AND APPROVED BY THE UNDERSIGNED CABLE TV. AND PUBLIC UTILITY COMPANIES.

CHARTER COMMUNICATIONS D/B/A AT&T NEVADA BY: TITLE:	DATE
SIERRA PACIFIC POWER COMPANY D/B/A/ NV ENERGY BY: KATHERINE PERKINS TITLE: ASSOCIATE RIGHT OF WAY AGENT	DATE
NEVADA BELL TELEPHONE COMPANY BY: CLIFF COOPER TITLE: MGR OSP PLANNING	DATE



NOTES

- 1. THE NATURAL DRAINAGE SHALL NOT BE IMPEDED BY THE IMPROVEMENT OF THESE PARCELS..
- 1. PUBLIC UTILITY EASEMENTS ARE HEREBY GRANTED 10' IN WIDTH CENTERED ON ALL
- 2. PUBLIC UTILITY EASEMENTS SHALL INCLUDE USE BY CABLE TELEVISION.
- 3. DRAINAGE EASEMENTS ARE HEREBY GRANTED 10' IN WIDTH CENTERED ON ALL INTERIOR PROPERTY LINES.
- 4. A PUBLIC UTILITY EASEMENT IS HEREBY GRANTED WITHIN EACH PARCEL FOR THE EXCLUSIVE PURPOSE OF INSTALLING AND MAINTAINING UTILITY SERVICED FACILITIES TO THAT PARCEL, WITH THE RIGHT TO EXIT THAT PARCEL WITH SAID UTILITY FACILITIES FOR THE PURPOSE OF SERVING OTHER PARCELS, AT LOCATIONS MUTUALLY AGREED UPON BY THE OWNER OF RECORD AT THAT TIME OF INSTALLATION AND THE UTILITY
- 5. ALL PROPERTIES, REGARDLESS IF THEY ARE LOCATED WITHIN OR OUTSIDE OF A FEMA DESIGNATED FLOOD ZONE, MAY BE SUBJECT TO FLOODING. THE PROPERTY OWNER IS REQUIRED TO MAINTAIN ALL DRAINAGE EASEMENTS AND NATURAL DRAINAGES AND NOT PERFORM OR ALLOW UNPERMITTED AND UNAPPROVED MODIFICATIONS TO THE PROPERTY THAT MAY HAVE DETRIMENTAL IMPACTS TO SURROUNDING PROPERTIES.
- 6. A 50' PRIVATE RECIPROCAL ACCESS EASEMENT. AND EMERGENCY ACCESS EASEMENT IS HEREBY GRANTED FOR THE BENEFIT OF PARCELS A, B, C, AND D, AS SHOWN HEREON.
- 7. FOR EACH PARCEL CREATED BY THIS FINAL MAP, ACCESS AND DRAINAGE IMPROVEMENTS MEETING THE REQUIREMENTS OF WASHOE COUNTY DEVELOPMENT CODE ARE REQUIRED WITH SAID IMPROVEMENTS TO BE INCLUDED WITHIN AN APPROVED RESIDENTIAL BUILDING PERMIT.

SURVEYOR'S CERTIFICATE

I, KELLY R. COMBEST, A PROFESSIONAL LAND SURVEYOR LICENSED IN THE STATE OF NEVADA, CERTIFY THAT:

- 1. THIS PLAT REPRESENTS THE RESULTS OF A SURVEY CONDUCTED UNDER MY DIRECT SUPERVISION AT THE INSTANCE OF WEBB FAMILY TRUST.
- 2. THE LANDS SURVEYED LIE WITHIN THE NE 1/4 OF THE SE 1/2 OF SECTION 16, T22N, R21E, M.D.M., AND THE SURVEY WAS COMPLETED ON _____
- 3. THIS PLAT COMPLIES WITH ALL OF THE APPLICABLE STATE STATUTES AND ANY LOCAL ORDINANCES IN EFFECT ON THE DATE THAT THE GOVERNING BODY GAVE ITS FINAL
- 4. THE MONUMENTS DEPICTED ON THE PLAT ARE OF THE CHARACTER SHOWN, OCCUPY THE POSITIONS INDICATED AND ARE OF SUFFICIENT NUMBER AND DURABILITY.

KELLY R. COMBEST, P.L.S. NEVADA CERTIFICATE NO. 16444



TAX CERTIFICATE APN: 077-130-17

THE UNDERSIGNED HEREBY CERTIFIES THAT ALL PROPERTY TAXES ON THE LAND FOR THE FISCAL YEAR HAVE BEEN PAID AND THAT THE FULL AMOUNT OF ANY DEFERRED PROPERTY TAXES FOR THE CONVERSION OF THE PROPERTY FROM AGRICULTURAL USE HAS BEEN PAID PURSUANT TO NRS

WASHOE COUNTY TREASURER NAME: TITLE:	DATE

DISTRICT BOARD OF HEALTH CERTIFICATE

THIS MAP IS APPROVED BY THE WASHOE COUNTY DISTRICT BOARD OF HEALTH. THIS APPROVAL CONCERNS SEWAGE DISPOSAL, WATER POLLUTION, WATER QUALITY, AND WATER SUPPLY FACILITIES. THIS MAP HAS BEEN FOUND TO MEET ALL APPLICABLE REQUIREMENTS AND PROVISIONS OF THE ENVIRONMENTAL HEALTH SERVICES DIVISION OF THE WASHOE COUNTY HEALTH DISTRICT.

BY:		DATE:
	FOR THE DISTRICT BOARD OF HEALTH	

DIRECTOR OF PLANNING AND BUILDING CERTIFICATE

THE FINAL PARCEL MAP CASE NO. _____ MEETS ALL APPLICABLE STATUTES, ORDINANCES AND CODE PROVISIONS: IS IN SUBSTANTIAL CONFORMANCE WITH THE TENTATIVE MAP AND ITS CONDITIONS, WHICH ARE INCORPORATED HEREIN BY THIS REFERENCE, AND THOSE CONDITIONS HAVE BEEN SATISFIED FOR RECORDATION OF THIS MAP. THE OFFER(S) OF DEDICATION IS (ARE) REJECTED AT THIS TIME, BUT WILL REMAIN OPEN IN ACCORDANCE WITH NEVÁDA REVISED STATUTÈS CHAPTER 278. THIS FINAL MAP IS APPROVED AND ACCEPTED THIS DAY OF ___, 20_____, BY THE DIRECTOR OF PLANNING AND BUILDINIG OF WASHOE COUNTY, NEVADA, IN ACCORDANCE WITH NEVADA REVISED STATUTES 278.471 THROUGH 278.4725.

MOJRA HAUENSTEIN, DIRECTOR, PLANNING AND BUILDING DIVISION

WATER AND SEWER RESOURCE REQUIREMENTS CERTIFICATE THE PROJECT / DEVELOPMENT DEPICTED ON THIS MAP IS IN CONFORMANCE WITH THE PROVISIONS OF ARTICLE 422 OF WASHOE COUNTY CHAPTER 110 (DEVELOPMENT CODE.)

WASHOE COUNTY COMMUNITY SERVICES DEPARTMENT

DATE	

FILE NO. _ FEE: __ FILED FOR RECORD AT THE REQUEST ON THIS ____DAY OF ____ 202___, AT____ MINUTES PAST__ O'CLOCK, __M., OFFICIAL RECORDS


KALIE M. WORK

DEPUTY

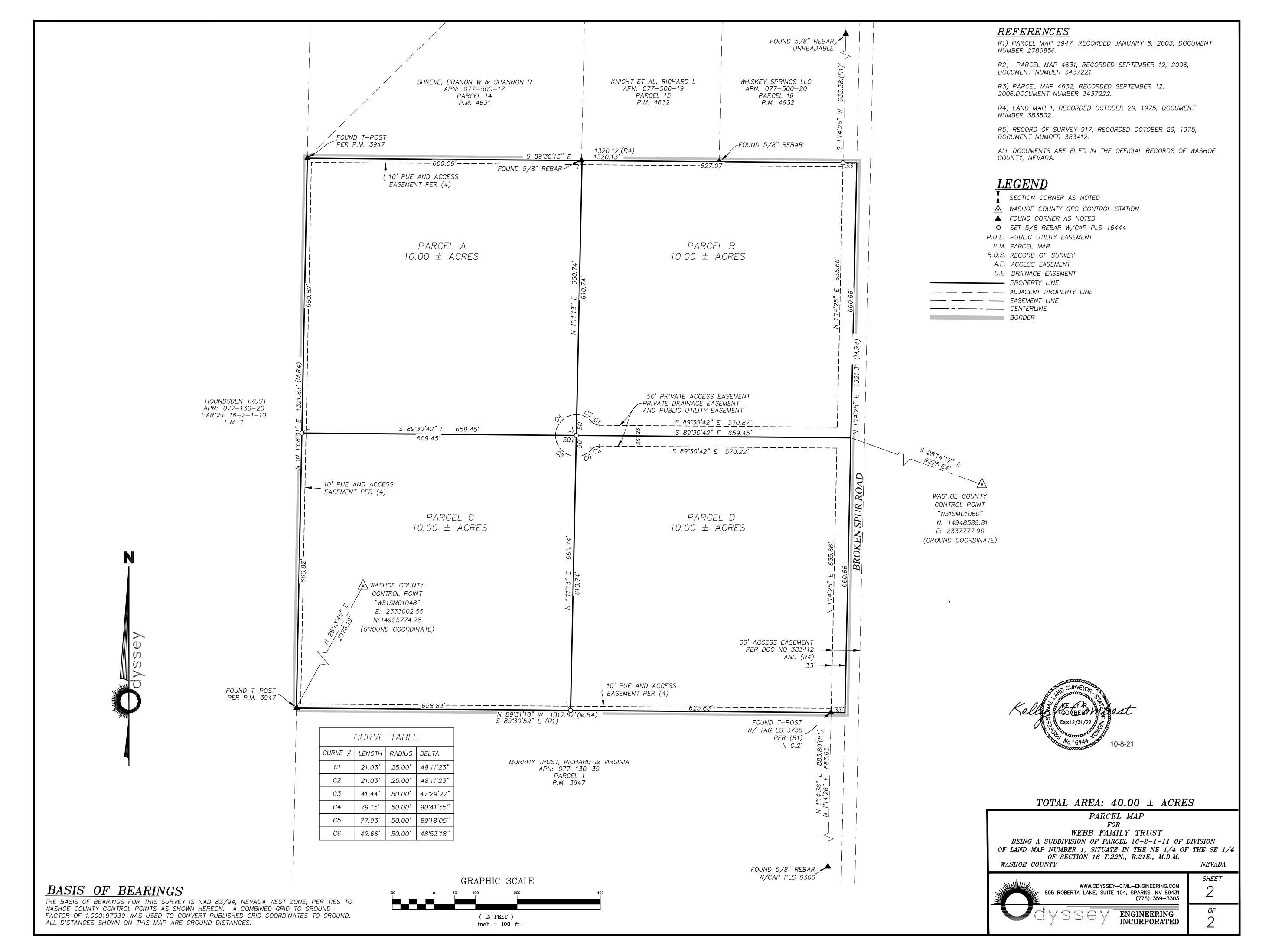
COUNTY RECORDER

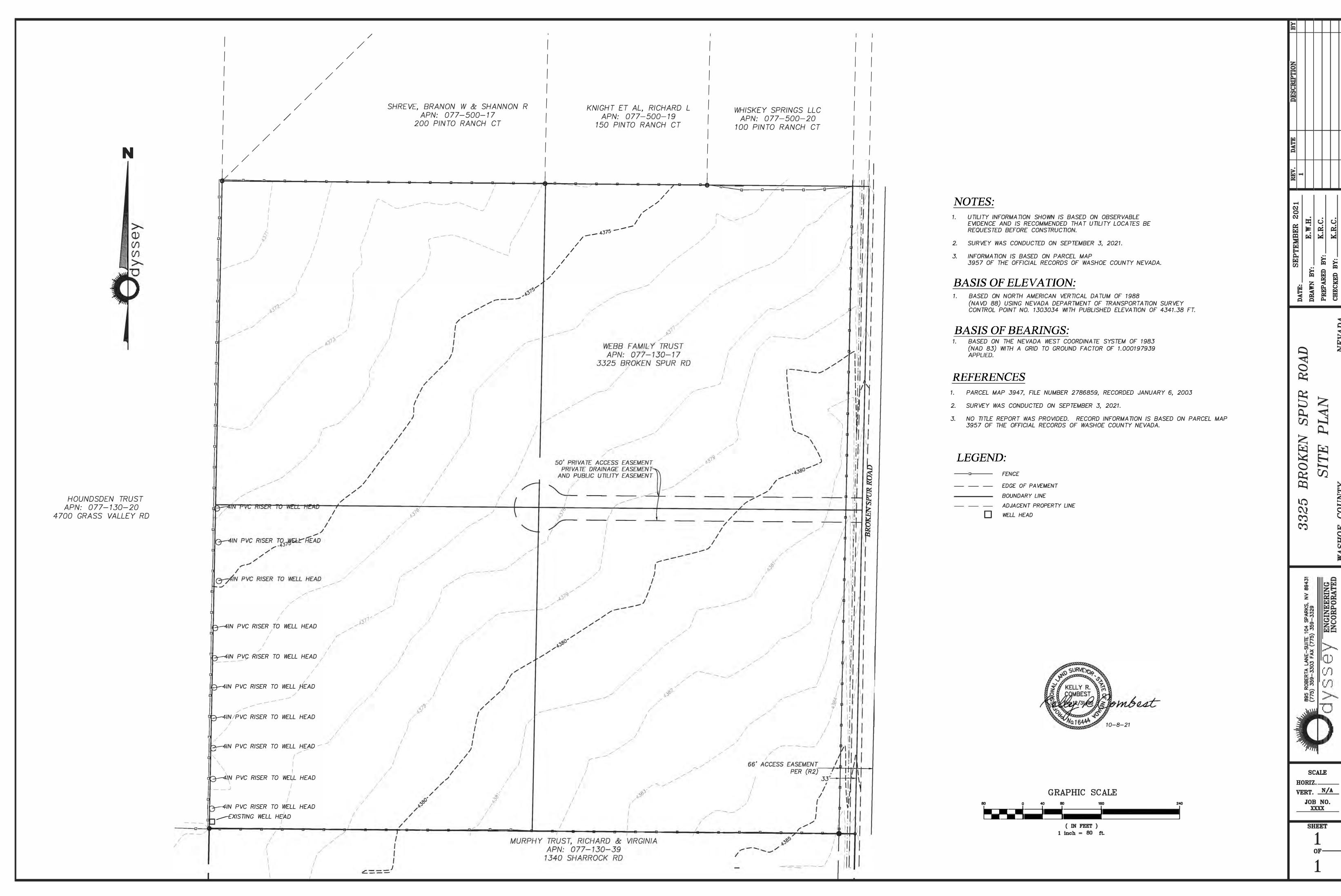
OF WASHOE COUNTY, NEVADA

PARCEL MAP WEBB FAMILY TRUST BEING A SUBDIVISION OF PARCEL 16-2-1-11 OF DIVISION OF LAND MAP NUMBER 1, SITUATE IN THE NE 1/4 OF THE SE 1/4 OF SECTION 16 T.22N., R.21E., M.D.M. WASHOE COUNTY *NEVADA* SHEET



OF





3325 BROKEN SPUR PARCEL MAP MATH CHECKS



Prepared by:

Odyssey Engineering, Inc. 895 Roberta Lane, Suite 104 Sparks, NV 89431 Segment# 1: Line

Course: S1° 11' 13"W Length: 660.74'

North: 14,951,818.0439' East: 2,333,956.7534'

Segment# 2: Line

Course: N89° 30' 42"W Length: 659.45'

North: 14,951,823.6643' East: 2,333,297.3273'

Segment# 3: Line

Course: N1° 08' 01"E Length: 660.82'

North: 14,952,484.3550' East: 2,333,310.4010'

Segment# 4: Line

Course: S89° 30' 15"E Length: 660.06'

North: 14,952,478.6430' East: 2,333,970.4363'

Perimeter: 2,641.06' Area: 435,920.91Sq.Ft. Error Closure: 0.0042 Course: N78° 24' 25"W

Error North: 0.00084 East: -0.00410

Precision 1: 628,826.19

PARCEL B

Segment# 1: Line

Course: S1° 14' 25"W Length: 660.65'

North: 14,951,812.4348' East: 2,334,616.1787'

Segment# 2: Line

Course: N89° 30' 42"W Length: 659.45'

North: 14,951,818.0553' East: 2,333,956.7527'

Segment# 3: Line

Course: N1° 11' 13"E Length: 660.74'

North: 14,952,478.6535' East: 2,333,970.4397'

Segment# 4: Line

Course: S89° 30' 15"E

North: 14,952,472.9415' East: 2,334,630.4750'

Perimeter: 2,640.90' Error Closure: 0.0120

Area: 435,862.93Sq.Ft. Course: N18° 04' 24"W

Length: 660.06'

Error North: 0.01141 East: -0.00372

Precision 1: 220,075.00

PARCEL C

Segment# 1: Line

Course: N89° 31' 10"W Length: 658.83'

North: 14,951,162.9811' East: 2,333,284.2600'

Segment# 2: Line

Course: N1° 08' 01"E Length: 660.82'

North: 14,951,823.6718' East: 2,333,297.3336'

Segment# 3: Line

Course: S89° 30' 42"E Length: 659.45'

North: 14,951,818.0513' East: 2,333,956.7596'

Segment# 4: Line

Course: S1° 11' 13"W Length: 660.74'

North: 14,951,157.4531' East: 2,333,943.0727'

Perimeter: 2,639.83' Area: 435,514.53Sq.Ft. Error Closure: 0.0063 Course: S68° 50' 51"E

Error North: -0.00228 East: 0.00589

Precision 1: 419,022.22

PARCEL D

Segment# 1: Line

Course: S1° 14' 25"W Length: 660.66'

East:

North: 14,951,151.9246' 2,334,601.8785

-,-

Segment# 2: Line

Course: N89° 31' 10"W Length: 658.83'

East:

North: 14,951,157.4503' 2,333,943.0717

,

Segment# 3: Line

Course: N1° 11' 13"E Length: 660.74'

East:

North: 14,951,818.0486' 2,333,956.7586

, '

Segment# 4: Line

Perimeter: 2,639.67'

Course: S89° 30' 42"E Length: 659.45'

East:

North: 14,951,812.4281' 2,334,616.1847

Area:

435,456.55Sq.F

ι.

Error Closure: 0.0063 Course: S74° 13' 35"E

Error North: -0.00171 East: 0.00605

Precision 1: 418,996.83