

Parcel Map Review Committee Staff

Meeting Date: December 9, 2021 Agenda Item: 7A

TENTATIVE PARCEL MAP CASE NUMBER: WTPM21-0016 (Jackpot Trust)

BRIEF SUMMARY OF REQUEST: Division of a parcel of land into two parcels

of land

STAFF PLANNER: Planner's Name: Katy Stark

> Phone Number: 775.328.3618 E-mail: krstark@washoecounty.gov

CASE DESCRIPTION

For hearing, discussion and possible action to approve a tentative parcel map dividing a 1.001-acre parcel into two parcels of 21,784 square feet and 21,805 square feet.

Applicant/Property Owner: Jackpot Trust U/D/T

14415 Sitting Bull Location: Circle, Reno, NV 89521

016-592-28

APN: Parcel Size: 1.001 acres

Master Plan: Suburban Residential

Regulatory Zone: Medium Density Suburban (MDS)

Area Plan: Southeast Truckee

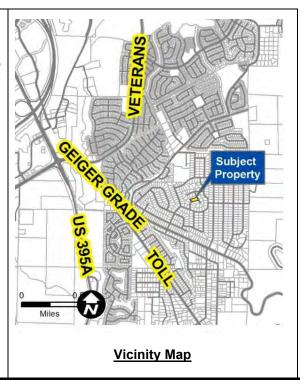
Meadows

Authorized in Article Development Code:

606, Parcel Maps

2 – Commissioner Commission District:

Lucey



STAFF RECOMMENDATION

APPROVE WITH CONDITIONS APPROVE DENY

POSSIBLE MOTION

I move that, after giving reasoned consideration to the information contained within the staff report and the information received during the public meeting, that the Washoe County Parcel Map Review Committee approve Parcel Map Case Number WTPM21-0016 for Jackpot Trust U/D/T, subject to the conditions of approval included as Exhibit A with the staff report, and make the determination that the following criteria is or will be adequately provided for pursuant to Washoe County Code, Section 110.606.30(e).

(Motion with Findings on Pages 9 & 10)

Staff Report Contents

Parcel Map	3
Site Plan	4
Tentative Parcel Map Evaluation	4
Development Information	5
Southeast Truckee Meadows Area Plan Modifiers	6
Area Plan Evaluation	6
Reviewing Agencies	7
Recommendation	10
Motion	10
Appeal Process	10

Exhibits Contents

Conditions of Approval	Exhibit A
Agency Comments	Exhibit B
Project Application	Exhibit C

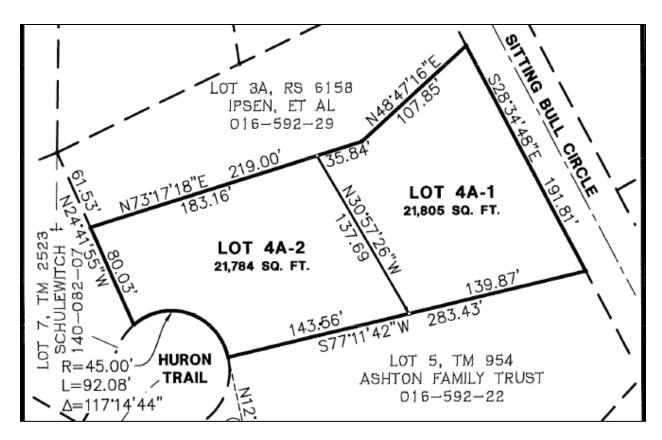
Parcel Map

The purpose of a parcel map is to allow for the division of land into four lots or less, merger and re-division of existing lots, and common-interest communities consisting of four or fewer units pursuant to Washoe County Code Chapter 110, Article 606, *Parcel Maps*. A tentative parcel map must be submitted to the Planning and Building Division for the purpose of review prior to or concurrent with the final parcel map. Every tentative parcel map must be prepared by a professional land surveyor. The parcel map process exists to establish reasonable standards of design and procedures for dividing land in order to further the orderly layout and use of land and ensure proper legal descriptions and monumenting of divided land. Additionally, the process helps to safeguard the public health, safety and general welfare by establishing minimum standards of design and development for any parcel map platted in the unincorporated area of Washoe County. If the Washoe County Parcel Map Review Committee grants an approval of the tentative parcel map, that approval is subject to conditions of approval. Conditions of approval are requirements that may need to be completed during different stages of the proposed project. Those stages are typically:

- Prior to recordation of a final map.
- Prior to obtaining a final inspection and/or a certificate of occupancy on a structure.
- Prior to the issuance of a business license or other permits/licenses.
- Some conditions of approval are referred to as "operational conditions." These
 conditions must be continually complied with for the life of the project.

Within 22 months from the date of approval of the tentative parcel map, the applicant must submit a final parcel map along with any required supporting materials to the Planning and Building Division and the County Engineer showing that all conditions imposed by the Washoe County Parcel Map Review Committee have been met. Approval or conditional approval of a tentative parcel map imposes no obligation on the part of the Director of the Planning and Building Division or the Washoe County Board of County Commissioners to approve the final parcel map or to accept any public dedication shown on the tentative or final parcel map. Failure to submit a complete final parcel map and pay the required fees within the 22-month time period shall cease any further action on the map and shall render the tentative parcel map as expired.

The conditions of approval for Tentative Parcel Map Case Number WTPM21-0016 are attached to this staff report and will be included with the action order if approved by the Parcel Map Review Committee.



Site Plan

Tentative Parcel Map Evaluation

Requirement	Evaluation
Area Plan	Southeast Truckee Meadows
TMSA	Inside
Regulatory Zone	Medium Density Suburban (MDS)
Maximum Lot Potential	2, per the Southeast Truckee Meadows Area Plan Modifiers
Number of Lots on Parcel Map	2
Minimum Lot Size Required	14,375 sq. ft., per the Southeast Truckee Meadows Area Plan Modifiers
Minimum Lot Size on Parcel Map	21,786 sq. ft.
Minimum Lot Width Required	80 ft.
Minimum Lot Width on Parcel Map	135 ft.
Development Suitability Map	Slopes Greater than 15%
Hydrographic Basin	Truckee River Hydrographic Basin

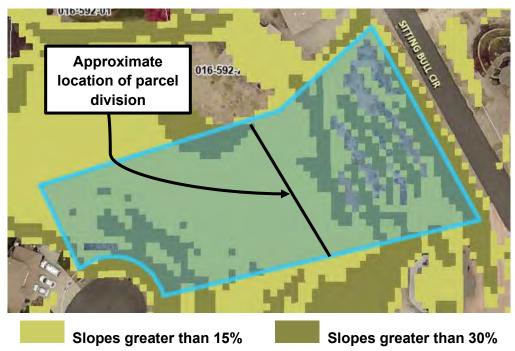
The tentative parcel map meets all minimum requirements for the Medium Density Suburban (MDS) regulatory zone.

The proposed division of land is not a second or subsequent division of a parcel map approved within the last five years.

Development Information

The subject parcel is not developed. The required setbacks for the Medium Density Suburban (MDS) regulatory zone are 20 feet for front and rear yard setbacks and 8 feet for the side yard setbacks.

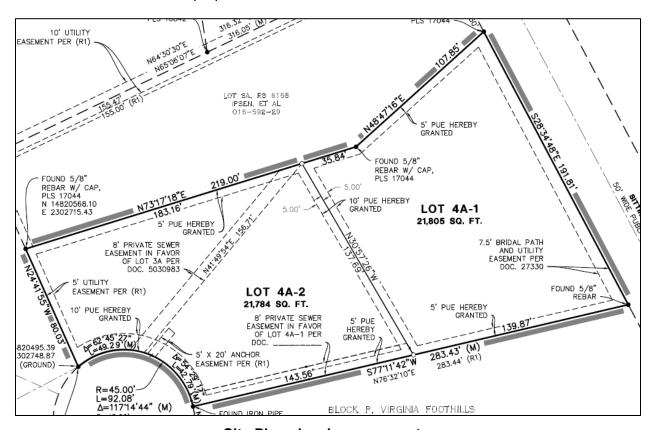
The parcel is covered by slopes greater than 15%. Certain portions of proposed Lot 4A-1 on the east side of the property show slopes greater than 30%. However, the site was previously graded in a way that makes the lot more buildable. Staff visited the site, and several flattened areas have been cut into the slope and appear to provide opportunity for a home to be built more easily. The lots to the north and south of the subject parcel each have homes built on land graded in a similar fashion.





View of proposed Lot 4A-1, Looking southeast

Proposed Lot 4A-2 is the western side of the property. There is a sewer easement that runs through Lot 4A-2 as shown in the image below. Additionally, there are slopes greater than 30% in the southwest portion of this proposed lot, near the cul-de-sac on Huron Trail, and in the northeast corner of the proposed lot. However, there would be space to build a home in the middle and east side of the proposed lot.



Site Plan showing easements

Southeast Truckee Meadows Area Plan Modifiers

The subject parcel is located within the Southeast Truckee Meadows Area Plan. The following are the pertinent Southeast Truckee Meadows Area Plan Modifiers:

- Section 110.212.05(a) Density The maximum number of dwelling units that may be located in the Medium Density Suburban Regulatory Zone in the Southeast Truckee Meadows planning area is two (2) units per acre.
- Section 110.212.05(b) Minimum Lot Area The minimum lot area allowed in the Medium Density Suburban Regulatory Zone in the Southeast Truckee Meadows planning area is fourteen thousand three hundred seventy-five (14,375) square feet.

If this parcel map is approved, then the 1.001-acre lot will be divided into two parcels, which will allow two dwelling units per acre. The two proposed parcels each meet the minimum lot area.

Area Plan Evaluation

The subject parcel is located within the Southeast Truckee Meadows Area Plan. The following are the pertinent policies from the Area Plan:

Relevant Area Plan Policies Reviewed

Policy	Brief Policy Description	Complies	Condition of Approval
SETM 2.13	Ensure that future residential development within the medium density suburban land use designation is constructed at a maximum of two single-family dwelling units per acre. Lot sizes shall not be less than one-third acre and this size may be allowed only under the following conditions: a. New subdivisions must provide one-half acre minimum lot sizes on exterior lots when abutting a developed medium density suburban land use designation with one-half acre or greater lot sizes (roads or open space do not create non-abutting parcels). b. Exterior lots may be reduced to one-third acre when abutting a developed higher intensity land use designation or a ten-acre or larger undeveloped medium density suburban designation.	Yes	The proposed parcel map would result in two approximately 0.5-acre lots (0.50009 acres and 0.50057 acres). Requirements for lot size and building density will be met.
SETM 10.5	As new development occurs in the Southeast Truckee Meadows planning area, the Washoe County Department of Regional Parks and Open Space will review development proposals for potential trail connections.	Yes	Washoe County Regional Parks and Open Space staff reviewed the application and provided no comments or conditions.
SETM 16.3	The creation of parcels and lots in the Southeast Truckee Meadows planning area shall require the dedication of water rights to Washoe County in quantities that are consistent with the water use standards set by the State Engineer and/or Washoe County.	Yes	The applicant has indicated that the water service will be municipal. Washoe County Water Rights staff has reviewed the application and has provided conditions (Exhibit A) requiring the applicant to submit appropriate TMWA documentation for water service.
SETM 16.4	In the Southeast Truckee Meadows planning area, dedication of water rights to Washoe County at the time of building permit approval or final map recordation is required.	Yes	"See note above regarding TMWA water service."

Reviewing Agencies

The following agencies/individuals received a copy of the project application for review and evaluation.

Agency	Sent to Review	Responded	Provided Conditions	Contact
Nevada Div. of Wildlife	\boxtimes			
Washoe County Parks & Open Spaces	\boxtimes			Sophia Kirschenman / skirschenman@washoeco unty.gov
Washoe County Water	\boxtimes	\boxtimes	\boxtimes	Timber Weiss /

Rights			tweiss@washoecounty.gov
Washoe County Engineering	\boxtimes	\boxtimes	Matt Philumalee / mphilumalee@washoecounty.gov
Washoe County Sherriff			
WCHD – Environment Health			James English / jenglish@washoecounty.g ov
WCHD- EMS		\boxtimes	Jackie Lawson / jlawson@washoecounty.g ov
Truckee Meadows Fire Protection District	\boxtimes	\boxtimes	Brittany Lemon / BLemon@tmfpd.us
RTC Washoe	\boxtimes		
Truckee Meadows Regional Planning	\boxtimes		
Washoe-Storey Conservation District	\boxtimes		Jim Shaffer & Bret Tyler / shafferjam51@gmail.com & brettyler2@gmail.com

All conditions required by the contacted agencies can be found in Exhibit A, Conditions of Approval.

Staff Comment on Required Findings

WCC Section 110.606.30(e) requires that all of the following findings be made to the satisfaction of the Washoe County Parcel Map Review Committee before granting approval of the request. Staff has completed an analysis of the application and has determined that the proposal is in compliance with the required findings as follows.

- 1) General improvement considerations for all parcel maps including, but not limited to:
 - i. Environmental and health laws and regulations concerning water and air pollution, the disposal of solid waste, facilities to supply water, community or public sewage disposal and, where applicable, individual systems for sewage disposal.
 - <u>Staff Comment</u>: Compliance with environmental and health laws and regulations concerning water and air pollution, the disposal of solid waste, facilities to supply water, community or public sewage disposal and, where applicable, individual systems for sewage disposal will be ensured, as appropriate, with the recordation of the map and/or upon development on each parcel of land. The application was reviewed by the appropriate agencies and no recommendation for denial was received.
 - ii. The availability of water which meets applicable health standards and is sufficient for the reasonably foreseeable needs of the parcels of land being created.
 - <u>Staff Comment</u>: Municipal water service will be provided by the Truckee Meadows Water Authority (TMWA). Conditions of approval to require documentation of TMWA's water service to the parcels has been included with the recommendation.
 - iii. The availability and accessibility of utilities.
 - <u>Staff Comment</u>: The existing and proposed lots will be served by municipal water and sewer. Power will be provided through NV Energy.
- iv. The availability and accessibility of public services such as schools, police and fire protection, transportation, recreation and parks.

<u>Staff Comment</u>: The proposed parcel map would create one additional lot, which is anticipated to have minimal impacts on local services. There are existing public services such as schools, police and fire protection, transportation, recreation and parks available to the Southeast Truckee Meadows Planning Area.

v. Conformity with the zoning ordinances and master plan.

<u>Staff Comment</u>: The proposed division of land conforms with the applicable provisions of the Washoe County Development Code and Master Plan and with the regulatory zoning on the property.

vi. General conformity with the governing body's master plan of streets and highways.

<u>Staff Comment</u>: The application was reviewed by the appropriate agencies and no recommendation for denial was received, the proposal is in conformance with the area plan and master plans for streets and highways.

vii. The effect of the proposed division of land on existing public streets and the need for new streets or highways to serve the parcels of land being created.

<u>Staff Comment</u>: The application was reviewed by the appropriate agencies, including Washoe County Engineering and Capital Projects Division, and no recommendation for new streets or highways was received.

viii. Physical characteristics of the land such as floodplain, slope and soil.

<u>Staff Comment</u>: The majority of the project site is identified as "Slopes Greater than 15%" by the Southeast Truckee Meadows Area Plan Development Suitability Map. However, the parcels on either side of the project site have similar slopes, and they are currently developed with single-family homes. The proposed parcels at this project site could be developed in similar fashion.

ix. The recommendations and comments of those entities reviewing the tentative parcel map pursuant to NRS 278.330 and 278.348, inclusive.

<u>Staff Comment</u>. These provisions of statute refer to the preparation of tentative maps. All recommended conditions of approval from the reviewing agencies have been included with the staff report.

x. The availability and accessibility of fire protection including, but not limited to, the availability and accessibility of water and services for the prevention and containment of fires including fires in wild lands.

<u>Staff Comment</u>: The application was reviewed by the Truckee Meadows Fire Protection District, and no recommendation for denial was received.

xi. Community antenna television (CATV) conduit and pull wire.

<u>Staff Comment</u>: The application was reviewed by the appropriate agencies, and no recommendation for denial was received. All appropriate easements shall be provided prior to approval of the final map.

xii. Recreation and trail easements.

<u>Staff Comment</u>: The application was reviewed by Washoe County Regional Parks and Open Space (Parks) staff, and no conditions or recommendation for denial was received.

Recommendation

After a thorough analysis and review, Parcel Map Case Number WTPM21-0016 is being recommended for approval with conditions. Staff offers the following motion for the Parcel Map Review Committee's consideration.

Motion

I move that, after giving reasoned consideration to the information contained within the staff report and the information received during the public meeting, that the Washoe County Parcel Map Review Committee approve Parcel Map Case Number WTPM21-0016 for Jackpot Trust U/D/T, subject to the conditions of approval included as Exhibit A with the staff report, and make the determination that the following criteria is or will be adequately provided for pursuant to Washoe County Code, Section 110.606.30(e):

- 1) General improvement considerations for all parcel maps including, but not limited to:
 - i. Environmental and health laws and regulations concerning water and air pollution, the disposal of solid waste, facilities to supply water, community or public sewage disposal and, where applicable, individual systems for sewage disposal;
 - ii. The availability of water which meets applicable health standards and is sufficient for the reasonably foreseeable needs of the parcels of land being created;
 - iii. The availability and accessibility of utilities;
 - iv. The availability and accessibility of public services such as schools, police and fire protection, transportation, recreation and parks;
 - v. Conformity with the zoning ordinances and master plan;
 - vi. General conformity with the governing body's master plan of streets and highways;
 - vii. The effect of the proposed division of land on existing public streets and the need for new streets or highways to serve the parcels of land being created;
 - viii. Physical characteristics of the land such as floodplain, slope and soil;
 - ix. The recommendations and comments of those entities reviewing the tentative parcel map pursuant to NRS 278.330 and 278.348, inclusive;
 - x. The availability and accessibility of fire protection including, but not limited to, the availability and accessibility of water and services for the prevention and containment of fires including fires in wild lands;
 - xi. Community antenna television (CATV) conduit and pull wire; and
 - xii. Recreation and trail easements.

Appeal Process

Parcel Map Review Committee action will be effective 10 calendar days after the written decision is filed with the Secretary to the Parcel Map Review Committee, unless the action is appealed to the Washoe County Board of County Commissioners, in which case the outcome of the appeal shall be determined by the Board of County Commissioners. Any appeal must be filed in writing within 10 calendar days from the date the written decision is filed with and signed by the Secretary of the Parcel Map Review Committee and mailed to the applicant.

Applicant/Owner: Jackpot Trust U/D/T Email: Jackpot Trust U/D/T dgdow@yahoo.com

Staff Report Date: November 15, 2021

Consultant: MAPCA Surveys, Inc.,

Email: bedard@mapcasurveys.com



Conditions of Approval

Tentative Parcel Map Case Number WTPM21-0016

The tentative parcel map approved under Parcel Map Case Number WTPM21-0016 shall be carried out in accordance with the conditions of approval granted by the Washoe County Parcel Map Review Committee on December 9, 2021. Conditions of approval are requirements placed on a permit or development by each reviewing agency. These conditions of approval may require submittal of documents, applications, fees, inspections, amendments to plans, and more. These conditions do not relieve the applicant of the obligation to obtain any other approvals and licenses from relevant authorities required under any other act or to abide by all other generally applicable codes, and neither these conditions nor the approval by the County of this project/use override or negate any other applicable restrictions on uses or development on the property.

<u>Unless otherwise specified</u>, all conditions related to the approval of this tentative parcel map shall be met or financial assurance must be provided to satisfy the conditions of approval prior to the recordation of a final parcel map. The agency responsible for determining compliance with a specific condition shall determine whether the condition must be fully completed or whether the applicant shall be offered the option of providing financial assurance. All agreements, easements, or other documentation required by these conditions shall have a copy filed with the County Engineer and the Planning and Building Division.

Compliance with the conditions of approval related to this tentative parcel map is the responsibility of the applicant, his/her successor in interest, and all owners, assignees, and occupants of the property and their successors in interest. Failure to comply with any of the conditions imposed in the approval of the tentative parcel map may result in the institution of revocation procedures.

Washoe County reserves the right to review and revise the conditions of approval related to this tentative parcel map should it be determined that a subsequent license or permit issued by Washoe County violates the intent of this approval.

For the purpose of conditions imposed by Washoe County, "may" is permissive and "shall" or "must" is mandatory.

Conditions of approval are usually complied with at different stages of the proposed project. Those stages are typically:

- Prior to recordation of a final map.
- Prior to obtaining a final inspection and/or a certificate of occupancy.
- Prior to the issuance of a business license or other permits/licenses.
- Some "conditions of approval" are referred to as "operational conditions." These conditions must be continually complied with for the life of the project.

The Washoe County Commission oversees many of the reviewing agencies/departments with the exception of the following agencies.

 The DISTRICT BOARD OF HEALTH, through the Washoe County Health District, has jurisdiction over all public health matters in the Health District. Any conditions set by the Health District must be appealed to the District Board of Health. FOLLOWING ARE CONDITIONS OF APPROVAL REQUIRED BY THE REVIEWING AGENCIES. EACH CONDITION MUST BE MET TO THE SATISFACTION OF THE ISSUING AGENCY.

Washoe County Planning and Building Division

1. The following conditions are requirements of the Planning and Building Division, which shall be responsible for determining compliance with these conditions.

Contact: Katy Stark, Planner, 775.328.3618, krstark@washoecounty.gov

- a. The applicant shall attach a copy of the action order approving this project to all permits and applications (including building permits) applied for as part of this tentative parcel map.
- b. The final map shall be in substantial compliance with all plans and documents submitted as part of this tentative parcel map application, and with any amendments imposed by the Parcel Map Review Committee. All documentation necessary to satisfy the conditions noted below shall accompany the final map when submitted to the County Engineer and the Planning and Building Division.
- c. The applicant shall comply with all the conditions of approval and shall submit a final map for signature by the Director of the Planning and Building Division within 22 months from the date of approval by the Parcel Map Review Committee. Each agency responsible for imposing conditions may determine whether its conditions must be fully completed or whether the applicant shall be offered the option of providing financial assurances as a means of assuring compliance.
- d. The final map shall contain the following jurat:

DIRECTOR OF PLANNING AND BUILDING CERTIFICATE

THE FINAL PARCEL MAP CASE NO. WTPM21-0016 MEETS ALL APPLICABLE STATUTES, ORDINANCES AND CODE PROVISIONS; IS IN SUBSTANTIAL CONFORMANCE WITH THE TENTATIVE MAP AND ITS CONDITIONS, WHICH ARE INCORPORATED HEREIN BY THIS REFERENCE, AND THOSE CONDITIONS HAVE BEEN SATISFIED FOR RECORDATION OF THIS MAP. THE OFFER(S) OF DEDICATION IS (ARE) REJECTED AT THIS TIME, BUT WILL REMAIN OPEN IN ACCORDANCE WITH NEVADA REVISED STATUTES CHAPTER 278.

THIS FINAL MAP IS APPI	ROVED AND ACCEPTED THIS	DAY OF
	, BY THE DIRECTOR OF I	PLANNING AND
BUILDINIG OF WASHOE	COUNTY, NEVADA, IN ACCC	RDANCE WITH
NEVADA REVISED STATU	TES 278.471 THROUGH 278.4725	5.

MOJRA HAUENSTEIN, DIRECTOR, PLANNING AND BUILDING DIVISION

- e. The applicant shall provide verification to the Planning and Building Division that all conditions from the Truckee Meadows Fire Protection District have been satisfied.
- f. The applicant has indicated that the proposed improvements will not exceed the major grading thresholds that require a special use permit. If the final construction drawings for the map include grading that exceeds the *Major Grading Permit Thresholds* listed in Article 438 Grading Standards, the applicant shall apply for a special use permit for grading; this approval may take up to three months to process. In addition, all related

- standards within the Washoe County Development Code shall be met on the construction drawings.
- g. The approval for this tentative parcel map does not include improvements for driveways to building pads. Grading for access to building pads, if they exceed the criteria stated in the previous condition, shall require a special use permit.

Washoe County Engineering and Capital Projects

2. The following conditions are requirements of the Engineering and Capital Projects, which shall be responsible for determining compliance with these conditions.

Contact: Matt Philumalee, PLS, 775.328.2315, MPhilumalee@washoecounty.gov

- a. Comply with the conditions of the Washoe County technical check for this map.
- b. Add a note to the map stating: A surface drainage easement is hereby granted across all parcels created by this map.
- c. All boundary corners must be set.
- d. Place a note on the map stating that the natural drainage will not be impeded.
- e. Add a note to the map stating: No habitable structures shall be located on a fault that was active during the Holocene Epoch of geological time.
- f. Add a Security Interest Holder's Certificate to the map if applicable.
- g. Add the following note to the map; "All properties, regardless if they are located within or outside of a FEMA designated flood zone, may be subject to flooding. The property owner is required to maintain all drainage easements and natural drainages and not perform or allow unpermitted and unapproved modifications to the property that may have detrimental impacts to surrounding properties."

Washoe County Water Rights

3. The following conditions are requirements of Washoe County Water Rights, which shall be responsible for determining compliance with these conditions.

Contact: Timber Weiss, 775.954.4626, tweiss@washoecounty.gov

a. The Parcel Map shall contain Truckee Meadows Water Authority's (TMWA) note regarding all conditions necessary for provision of water service to the parcels. TMWA's note requires that all water rights and water service conditions to be met prior to approval of building permits on the resulting parcels. Or a valid water will serve letter from TMWA for the resulting parcels is also acceptable at any time before or after the approval the Parcel Map but prior to granting of any Building Permits.

Washoe County Health District

4. The following conditions are requirements of Environmental Health Services, which shall be responsible for determining compliance with these conditions.

Contact: James English, 775.328.2610, jenglish@washoecounty.gov

a. Property to be served by municipal water and sewer disposal systems as described in the application.

Truckee Meadows Fire Protection District

5. The following condition is a requirement of the Truckee Meadows Fire Protection District, which shall be responsible for determining compliance with this condition.

Contact Name: Brittany Lemon, 775.326.6079, blemon@tmfpd.us

a.	This project shall meet and comply with all requirements of currently adopted TMFPD
	fire codes, ordinances, and standards at the time of construction to include infrastructure
	for fire apparatus access roads and water supply. https://tmfpd.us/fire-code/

*** End of Conditions ***



WASHOE COUNTY

COMMUNITY SERVICES DEPARTMENT Engineering and Capital Projects

1001 EAST 9TH STREET RENO, NEVADA 89512 PHONE (775) 328-3600 FAX (775) 328.3699

INTEROFFICE MEMORANDUM

PARCEL MAP REVIEW

DATE: November 1, 2021

TO: Katy Stark, Planner - Department of Community Services

FROM: Matt Philumalee, PLS, Engineering and Capital Projects Division

SUBJECT: Parcel Map for: JACK POT TRUST

Parcel Map Case No.: WTPM21-0016

APN:016-592-28

Review Date: 10/19/2021

The Engineering and Capital Projects Division has reviewed the subject parcel map and the following conditions must be successfully completed prior to final approval of this application by the Division.

- 1. Comply with the conditions of the Washoe County technical check for this map.
- 2. Add a note to the map stating: A surface drainage easement is hereby granted across all parcels created by this map.
- 3. All boundary corners must be set.
- 4. Place a note on the map stating that the natural drainage will not be impeded.
- 5. Add a note to the map stating: No habitable structures shall be located on a fault that was active during the Holocene Epoch of geological time.
- 6. Add a Security Interest Holder's Certificate to the map if applicable.
- 7. Add the following note to the map; "All properties, regardless if they are located within or outside of a FEMA designated flood zone, may be subject to flooding. The property owner is required to maintain all drainage easements and natural drainages and not perform or allow unpermitted and unapproved modifications to the property that may have detrimental impacts to surrounding properties."







From: Lemon, Brittany
To: Stark, Katherine
Cc: Way, Dale

Subject: WTPM-21-0016 (Jackpot Trust) Conditions of Approval

Date: Monday, October 25, 2021 3:51:02 PM

Attachments: <u>image001.png</u>

Hi Katy,

"This project shall meet and comply with all requirements of currently adopted TMFPD fire codes, ordinances, and standards at the time of construction to include infrastructure for fire apparatus access roads and water supply."

https://tmfpd.us/fire-code/

Thank you!

Brittany Lemon

Fire Captain - Fire Prevention | Truckee Meadows Fire & Rescue

blemon@tmfpd.us | Office: 775.326.6079 | Cell: 775.379.0584

3663 Barron Way, Reno, NV 89511



"Committed to excellence, service, and the protection of life and property in our community"



November 13, 2021

Washoe County Community Services Planning and Development Division PO Box 11130 Reno, NV 89520-0027

RE: Jackpot Trust; 016-592-28

Tentative Parcel Map; WTPM21-0016

Dear Washoe County Staff:

The following conditions are requirements of the Washoe County Health District, Environmental Health Division, (WCHD) which shall be responsible for determining compliance with these conditions.

Contact Name - James English - jenglish@washoecounty.us

- a) Condition #1: Property to be served by municipal water and sewer disposal systems as described in the application.
- b) Condition #2: Based on water and sewage disposal for the property, the WCHD has no objections or conditions for this application as proposed.

If you have any questions or would like clarification regarding the foregoing, please contact James English, EHS Supervisor at jenglish@washoecounty.us regarding all Health District comments.

Sincerely,

James English, REH EHS Supervisor

Environmental Health Services Washoe County Health District

 From:
 Program, EMS

 To:
 Stark, Katherine

 Cc:
 Program, EMS

Subject: FW: October Agency Review Memo 1
Date: Tuesday, October 19, 2021 2:31:02 PM

Attachments: <u>image001.png</u>

image002.png image003.png image004.png image005.png

October Agency Review Memo I.pdf

Good afternoon,

The EMS Oversight Program has reviewed Tentative Parcel Map Case Number WTPM21-0016 (Jackpot Trust) and has no comments or concerns regarding this project.

Thank you,

Jackie Lawson

Office Support Specialist | Division of Epidemiology & Public Health Preparedness | Washoe County Health District Jlawson@washeocounty.gov | O: (775) 326-6051 | 1001 E. Ninth St., Bldg B, Reno, NV 89512



Please take our customer satisfaction survey by clicking here

From: Kerfoot, Lacey < LKerfoot@washoecounty.gov>

Sent: Monday, October 18, 2021 8:29 AM

To: English, James <JEnglish@washoecounty.gov>; Rubio, Wesley S <WRubio@washoecounty.gov>; Kelly, David A <DAKelly@washoecounty.gov>; Program, EMS <EMSProgram@washoecounty.gov>

Cc: EHS Plan Review < EHSPlanReview@washoecounty.gov>

Subject: October Agency Review Memo 1

Good morning,

Please find the attached Agency Review Memo with cases received in October by Washoe County Community Services Department, Planning and Building Division.

You've each been asked to review the applications for the items indicated below. The item description and links to the application are provided in the memo. Comments for items #1-4 are due by November 1st. Comments for items #5-8 are due by November 2nd.

Please remember to send any agency review responses/comments directly to the Planner for the

case, rather than replying to me.

~~~~~

Environmental Health – Items 1, 5, 6, 7 and 8

EMS – Items 1, 3, 6 and 7

Regards,



### **Lacey Kerfoot**

Office Support Specialist | Community Services Department

<u>LKerfoot@washoecounty.gov</u> | Office: 775-328-3606 | Fax: 775-328-6133

1001 E. 9<sup>th</sup> Street, Reno, NV 89512

Visit us first online: <a href="https://www.washoecounty.gov/csd">www.washoecounty.gov/csd</a>

For Planning call (775) 328-3600, Email: Planning@washoecounty.gov







Have some kudos to share about a Community Services Department employee or experience? Submit a Nomination

From: <u>Kirschenman, Sophia</u>
To: <u>Stark, Katherine</u>

Subject: Parks Comments Re: WTPM21-0016 (Jackpot Trust)

**Date**: Tuesday, October 26, 2021 1:54:57 PM

Attachments: Outlook-w02gzqvc.png

Outlook-hek10ftd.png Outlook-rc5b5npc.png Outlook-z2wjdyzp.png Outlook-cdslo1zm.png

Hi Katy,

I've reviewed WTPM21-0016 (Jackpot Trust) on behalf of Washoe County Regional Parks and Open Space and have no comments or conditions. It was interesting to see the bridal easements on the property, but I don't think there's any intention on Washoe County's end of establishing an official trail system through that area (it also looks like the bridal path easements are only for the benefit of the property owners in the subdivision, although I'd have to check with legal to be sure on that one).

Thank you,



Sophia Kirschenman

Park Planner | Community Services Department 775.328.3623 | 1001 E. 9th Street, Reno, NV 89512



Tell us how we did by taking a quick survey.

Please consider the environment before printing this e-mail.



# Washoe-Storey Conservation District

Bret Tyler Chairmen Jim Shaffer Treasurer Cathy Canfield Storey app Jean Herman Washie app

1365 Corputate Blyd. RecoNV 89502 775 857-8500 ext. 131 nevedacors en atton.com

November 2, 2021

Washoe County Community Services Department

C/O Katy Stark, Planner

1001 E Ninth Street, Bldg. A

Reno, NV 89512

R: WTPM21-0016 Jackpot Trust

Dear Katy,

In reviewing the 1.0 acre parcel to divide into two parcels, the Conservation District has no comments.

Thank you for providing us the opportunity to review the project that may have impacts on our natural resources and if there are questions call us at (775) 750-8272.

Sincerely,

Shaffer-Tyler



# **WASHOE COUNTY**

# COMMUNITY SERVICES INTEGRITY COMMUNICATION SERVICE

P.O. Box 11130 Reno, Nevada 89520-0027 Phone: (775) 328-3600 Fax: (775) 328-3699

October 28, 2021

TO: Courtney Weiche, Senior Planner, CSD, Planning & Development Division

FROM: Timber Weiss, Licensed Engineer, CSD

SUBJECT: Tentative Parcel Map Case Number WTPM21-0016 (Jackpot Trust)

### **Project description:**

The applicant is proposing to approve a tentative parcel map dividing a 1.001-acre parcel into two parcels: Lot 4A-1-0.5006 acres and Lot 4A-2-0.5001 acres.

The property is located at 14451 Sitting Bull Circle, Reno, NV 89521, Assessor's Parcel Number: 016-592-28.

The Community Services Department (CSD) recommends approval of this project with the following Water Rights conditions:

Comment: The application indicates that Municipal water service will be provided by the Truckee Meadows Water Authority (TMWA).

Conditions: The Parcel Map shall contain TMWA's note regards all conditions necessary for provision of water service to the parcels. TMWA's note requires that all water rights and water service conditions to be met prior to approval of building permits on the resulting parcels. Or a valid water will serve letter from TMWA for the resulting parcels is also acceptable at any time before or after the approval the Parcel Map but prior to granting of any Building Permits.

### **Tentative Parcel Map**

Washoe County Code (WCC) Chapter 110, Article 606, Tentative Parcel Map, prescribes the requirements for and waiver of, parcel maps. A parcel map shall be required for all subdivisions, merger, and re-subdivision of existing lots, and common-interest communities consisting of four (4) or fewer units. The Parcel Map Review Committee shall approve, conditionally approve, or deny the tentative parcel map within sixty (60) days of the date that the application is determined to be complete. See WCC 110.606, for further information.

### **Development Application Submittal Requirements**

This sheet must accompany the original application and be signed by the Professional Land Surveyor.

- ✓ 1. Fees: See Master Fee Schedule. Bring payment with your application to Community Services Department (CSD). Make check payable to Washoe County. There may also be a fee due to the Engineering Department for Technical Plan Check.
- ✓ 2. **Development Application:** A completed Washoe County Development Application form.
- ✓3. Owner Affidavit: The Owner Affidavit must be signed and notarized by all owners of the property subject to the application request.
  - 4. **Proof of Property Tax Payment:** The applicant must provide a written statement from the Washoe County Treasurer's Office indicating all property taxes for the current quarter of the fiscal year on the land have been paid.
  - 5. Application Materials: The completed Tentative Parcel Map Application materials.
  - 6. **Title Report:** A preliminary title report, with an effective date of no more than one hundred twenty (120) days of the submittal date, by a title company which provides the following information:
    - Name and address of property owners.
    - Legal description of property.
    - Description of all easements and/or deed restrictions.
    - Description of all liens against property.
    - Any covenants, conditions and restrictions (CC&Rs) that apply.

Submit Title Report with "Original Packet" only. You may be requested to provide additional copies, but do not include Title Report in other copies of the packet.

|                                                                                                                                  | CO | pies | , but do not include Title Report in other copies of the packet.                                                                                                                                                                                                   |
|----------------------------------------------------------------------------------------------------------------------------------|----|------|--------------------------------------------------------------------------------------------------------------------------------------------------------------------------------------------------------------------------------------------------------------------|
| 7. <b>Development Plan Specifications:</b> (If the requirement is "Not Applicable," please check the preceding the requirement.) |    |      |                                                                                                                                                                                                                                                                    |
|                                                                                                                                  |    | a.   | Map to be drawn using engineering scales (e.g. scale 1" = 100', 1" = 200', or 1" = 500' unless a prior approval is granted by the County Surveyor) showing all streets and ingress/egress to the property and must meet NRS standards as specified in NRS 278.466. |
|                                                                                                                                  |    | b.   | Property boundary lines, distances and bearings.                                                                                                                                                                                                                   |
|                                                                                                                                  |    | c.   | Contours at five (5) foot intervals or two (2) foot intervals where, in the opinion of the County Engineer, topography is a major factor in the development.                                                                                                       |
|                                                                                                                                  |    | d.   | The cross sections of all right-of-ways, streets, alleys or private access ways within the proposed development, proposed name and approximate grade of each, and approximate radius of all curves and diameter of each cul-de-sac.                                |
|                                                                                                                                  |    | e.   | The width and approximate location of all existing or proposed easements, whether public or private, for roads, drainage, sewers, irrigation, or public utility purposes.                                                                                          |
|                                                                                                                                  |    | f.   | If any portion of the land within the boundary of the development is subject to inundation or<br>storm water overflow, as shown on the adopted Federal Emergency Management Agency's                                                                               |

Flood Boundary and Floodway Maps, that fact and the land so affected shall be clearly

| 0 0 0                                     | g. Th<br>in                                  | each water course within the boundaries of the development.  e location and outline to scale of each existing building or structure that is not to be moved                                                                                                                                                                                                                                                                                                                                                                                                                                                                                                            |
|-------------------------------------------|----------------------------------------------|------------------------------------------------------------------------------------------------------------------------------------------------------------------------------------------------------------------------------------------------------------------------------------------------------------------------------------------------------------------------------------------------------------------------------------------------------------------------------------------------------------------------------------------------------------------------------------------------------------------------------------------------------------------------|
| 0                                         | h. Ex                                        | the development.                                                                                                                                                                                                                                                                                                                                                                                                                                                                                                                                                                                                                                                       |
|                                           |                                              | isting roads, trails or rights-of-way within the development shall be designated on the map.                                                                                                                                                                                                                                                                                                                                                                                                                                                                                                                                                                           |
|                                           | i. Vi                                        | sinity map showing the proposed development in relation to the surrounding area.                                                                                                                                                                                                                                                                                                                                                                                                                                                                                                                                                                                       |
| UIA DI                                    | j. Da                                        | te, north arrow, scale, and number of each sheet in relation to the total number of sheets.                                                                                                                                                                                                                                                                                                                                                                                                                                                                                                                                                                            |
| W/ Cur                                    |                                              | cation of snow storage areas sufficient to handle snow removed from public and private eets, if applicable.                                                                                                                                                                                                                                                                                                                                                                                                                                                                                                                                                            |
| 0                                         | ar                                           | known areas of potential hazard including, but not limited to, earth slide areas, avalanche as or otherwise hazardous slopes, shall be clearly designated on the map. Additionally, ive fault lines (post-Holocene) shall be delineated on the map.                                                                                                                                                                                                                                                                                                                                                                                                                    |
| pac                                       |                                              | nes: A completed "Request to Reserve New Street Name(s)" form (included in application Please print all street names on the Tentative Map. Note whether they are existing or                                                                                                                                                                                                                                                                                                                                                                                                                                                                                           |
| dpi.<br>Eac<br>The<br>on t<br>plar<br>poc | . One ch pack ese mat the 8½ n, devecket(s). | Four (4) packets and a flash drive – any digital documents need to have a resolution of 300 (1) packet must be labeled "Original" and contain a signed and notarized Owner Affidavit. It shall include an 8.5" x 11" reduction of any large format sheets included in the application. It is readable. Labeling on these reproductions should be no smaller than 8 point (x 11" display. Each packet shall include: one (1) 8.5" x 11" reduction of any applicable site opment plan, and/or application map. Large format sheets should be included in a slide Any specialized reports identified above shall be included as attachments or appendices otated as such. |
| Notes:                                    | (i)                                          | Application and map submittals must comply with all specific criteria as established in the Washoe County Development Code and/or the Nevada Revised Statutes.                                                                                                                                                                                                                                                                                                                                                                                                                                                                                                         |
|                                           | (ii                                          | Based on the specific nature of the development request, Washoe County reserves the right to specify additional submittal packets, additional information and/or specialized studies to clarify the potential impacts and potential conditions of development to                                                                                                                                                                                                                                                                                                                                                                                                       |
|                                           |                                              | minimize or mitigate impacts resulting from the project. No application shall be processed until the information necessary to review and evaluate the proposed project is deemed complete by the Director of Planning and Building.                                                                                                                                                                                                                                                                                                                                                                                                                                    |

## **Washoe County Development Application**

Your entire application is a public record. If you have a concern about releasing personal information, please contact Planning and Building staff at 775.328.6100.

| Project Information                                    | 5                          | Staff Assigned Case No.:                                              |                       |  |
|--------------------------------------------------------|----------------------------|-----------------------------------------------------------------------|-----------------------|--|
| Project Name: Parcel Map for Jackpot Trust U/D/T       |                            |                                                                       |                       |  |
|                                                        |                            | ary Line Adjustment for Ipsen and<br>of Survey Map #6158, Official Re |                       |  |
| Project Address: 14415 Sitting                         | Bull Circle, Washoe        | County, Nevada 89521                                                  |                       |  |
| Project Area (acres or square fe                       | et): 43,589 square fe      | et                                                                    |                       |  |
| Project Location (with point of re                     | ference to major cross     | streets AND area locator):                                            |                       |  |
| The lot fronts Sitting Bull Circle and Hur             | on Trail, approximately 3, | 300 feet east of the intersection of Toll R                           | oad and Geiger Grade. |  |
| Assessor's Parcel No.(s):                              | Parcel Acreage:            | Assessor's Parcel No.(s):                                             | Parcel Acreage:       |  |
| 016-592-28                                             | 1.00                       |                                                                       |                       |  |
|                                                        |                            |                                                                       |                       |  |
| Indicate any previous Washo<br>Case No.(s). WBLA19-017 | e County approval          | s associated with this applicat                                       | ion:                  |  |
|                                                        | <b>ormation</b> (attach    | additional sheets if necess                                           | ary)                  |  |
| Property Owner:                                        |                            | Professional Consultant:                                              |                       |  |
| Name: Jackpot Trust U/D/T                              |                            | Name: MAPCA Surveys, Inc.                                             |                       |  |
| Address:18124 Wedge Parkwa                             | ay Unit 427                | Address: 580 Mt. Rose Street                                          |                       |  |
| Reno, NV                                               | Zip: 89511                 | Reno, NV                                                              | Zip: 89509            |  |
| Phone:                                                 | Fax:                       | Phone: 775.432.2067                                                   | Fax:                  |  |
| Email:dgdow@yahoo.com                                  |                            | Email:bedard@mapcasurveys                                             | .com                  |  |
| Cell: 415.235.8636                                     | Other:                     | Cell: 775.741.7898                                                    | Other:                |  |
| Contact Person: David Dow                              |                            | Contact Person: James Bedar                                           | d, PLS                |  |
| Applicant/Developer:                                   |                            | Other Persons to be Contact                                           | ed:                   |  |
| Name: Same as Owner                                    |                            | Name:                                                                 |                       |  |
| Address:                                               |                            | Address:                                                              |                       |  |
|                                                        | Zip:                       |                                                                       | Zip:                  |  |
| Phone:                                                 | Fax:                       | Phone:                                                                | Fax:                  |  |
| Email:                                                 |                            | Email:                                                                |                       |  |
| Cell:                                                  | Other:                     | Cell:                                                                 | Other:                |  |
| Contact Person:                                        |                            | Contact Person:                                                       |                       |  |
|                                                        | For Office                 | Use Only                                                              |                       |  |
| Date Received:                                         | Initial:                   | Planning Area:                                                        |                       |  |
| County Commission District:                            |                            | Master Plan Designation(s):                                           |                       |  |
| CAB(s):                                                |                            | Regulatory Zoning(s):                                                 |                       |  |

# **Property Owner Affidavit**

| Applicant Name: David Dow                                                                                                                                                                                                                                                                                                                                                                                                    |                                                                                |  |  |  |
|------------------------------------------------------------------------------------------------------------------------------------------------------------------------------------------------------------------------------------------------------------------------------------------------------------------------------------------------------------------------------------------------------------------------------|--------------------------------------------------------------------------------|--|--|--|
| -                                                                                                                                                                                                                                                                                                                                                                                                                            |                                                                                |  |  |  |
| The receipt of this application at the time of submittal requirements of the Washoe County Development applicable area plan, the applicable regulatory zoning be processed.                                                                                                                                                                                                                                                  | Code, the Washoe County Master Plan or the                                     |  |  |  |
| STATE OF NEVADA )                                                                                                                                                                                                                                                                                                                                                                                                            |                                                                                |  |  |  |
| COUNTY OF WASHOE )                                                                                                                                                                                                                                                                                                                                                                                                           |                                                                                |  |  |  |
| L David Dow, as Trustee of the Jackpot Trust U/D/T dated                                                                                                                                                                                                                                                                                                                                                                     | August 29, 2006                                                                |  |  |  |
| (please pri                                                                                                                                                                                                                                                                                                                                                                                                                  | int name)                                                                      |  |  |  |
| being duly sworn, depose and say that I am the owner* of the property or properties involved in this application as listed below and that the foregoing statements and answers herein contained and the information herewith submitted are in all respects complete, true, and correct to the best of my knowledge and belief. I understand that no assurance or guarantee can be given by members of Planning and Building. |                                                                                |  |  |  |
| (A separate Affidavit must be provided by each                                                                                                                                                                                                                                                                                                                                                                               | ch property owner named in the title report.)                                  |  |  |  |
| Assessor Parcel Number(s): 016-592-28                                                                                                                                                                                                                                                                                                                                                                                        |                                                                                |  |  |  |
| Pri                                                                                                                                                                                                                                                                                                                                                                                                                          | nted Name DAVID Dow                                                            |  |  |  |
|                                                                                                                                                                                                                                                                                                                                                                                                                              | Signed                                                                         |  |  |  |
|                                                                                                                                                                                                                                                                                                                                                                                                                              | Address 15 700 MINNETONKA                                                      |  |  |  |
|                                                                                                                                                                                                                                                                                                                                                                                                                              | RENO NV 89521                                                                  |  |  |  |
| Subscribed and sworn to before me this                                                                                                                                                                                                                                                                                                                                                                                       | (Notary Stamp)                                                                 |  |  |  |
| Notary Public in and for said county and state                                                                                                                                                                                                                                                                                                                                                                               | ERIKA A. LOPEZ                                                                 |  |  |  |
| My commission expires: 6.10.2024                                                                                                                                                                                                                                                                                                                                                                                             | Appointment Recorded in Washoe County No: 20-0632-02 - Expires August 10, 2024 |  |  |  |
| *Owner refers to the following: (Please mark appropriate box.)                                                                                                                                                                                                                                                                                                                                                               |                                                                                |  |  |  |
| Owner                                                                                                                                                                                                                                                                                                                                                                                                                        |                                                                                |  |  |  |
| ☐ Corporate Officer/Partner (Provide copy of red                                                                                                                                                                                                                                                                                                                                                                             |                                                                                |  |  |  |
| ☐ Power of Attorney (Provide copy of Power of A                                                                                                                                                                                                                                                                                                                                                                              | • •                                                                            |  |  |  |
| <ul> <li>Owner Agent (Provide notarized letter from pr</li> </ul>                                                                                                                                                                                                                                                                                                                                                            | operty owner giving legal authority to agent.)                                 |  |  |  |
| ☐ Property Agent (Provide copy of record document indicating authority to sign.)                                                                                                                                                                                                                                                                                                                                             |                                                                                |  |  |  |
| ☐ Letter from Government Agency with Stewardship                                                                                                                                                                                                                                                                                                                                                                             |                                                                                |  |  |  |

9/20/21, 3:07 PM Account Detail

> Washoe County Treasurer P.O. Box 30039, Reno, NV 89520-3039 ph: (775) 328-2510 fax: (775) 328-2500 Email: tax@washoecounty.us

### **Washoe County Treasurer** Tammi Davis

### Account Detail



### **Pay Online**

| Washoe County Parcel Information |        |                         |  |  |
|----------------------------------|--------|-------------------------|--|--|
| Parcel ID                        | Status | Last Update             |  |  |
| 01659228                         | Active | 9/20/2021 1:38:32<br>AM |  |  |

**Current Owner:** 

JACKPOT TRUST

SITUS: 14415 SITTING BULL CIR WASHOE COUNTY NV

18124 WEDGE PKWY UNIT 427

RENO, NV 89511

**Taxing District** 

4000

Geo CD:

| Tax Bill (C | lick on desire | d tax year for | due dates and fu | ırther detail | s)          |
|-------------|----------------|----------------|------------------|---------------|-------------|
| Tax Year    | Net Tax        | Total Paid     | Penalty/Fees     | Interest      | Balance Due |
| 2021        | \$474.26       | \$474.26       | \$0.00           | \$0.00        | \$0.00      |
| 2020        | \$444.30       | \$444.30       | \$0.00           | \$0.00        | \$0.00      |
|             |                |                |                  | Total         | \$0.00      |

### Disclaimer

- ALERTS: If your real property taxes are delinquent, the search results displayed may not reflect the correct amount owing. Please contact our office for the current amount due.
- For your convenience, online payment is available on this site. E-check payments are accepted without a fee. However, a service fee does apply for online credit card payments. See Payment Information for details.

Pay By Check

Please make checks payable to: WASHOE COUNTY TREASURER

Mailing Address: P.O. Box 30039 Reno, NV 89520-3039

Overnight Address: 1001 E. Ninth St., Ste D140 Reno, NV 89512-2845





### Tentative Parcel Map Application Supplemental Information

(All required information may be separately attached)

| 1. | What is the location (address or distance and direction from nearest intersection)?                                       |
|----|---------------------------------------------------------------------------------------------------------------------------|
|    | 14415 Sitting Bull Circle, approximately 300 feet southerly from the intersection of Sioux Trail and Sitting Bull Circle. |

a. Please list the following:

| APN of Parcel | Land Use Designation    | Existing Acres |
|---------------|-------------------------|----------------|
| 016-592-28    | Single Family Residence | 1.00           |

2. Please describe the existing conditions, structures, and uses located at the site:

The lot is currently vacant. The sloped lot fronts both Sitting Bull Circle and the cul-de-sac on Huron Trail.

3. What are the proposed lot standards?

|                            | Parcel 1    | Parcel 2    | Parcel 3 | Parcel 4 |
|----------------------------|-------------|-------------|----------|----------|
| Proposed Minimum Lot Area  | 21,786 s.f. | 21,802 s.f. |          |          |
| Proposed Minimum Lot Width | 137 ft.     | 135 ft.     |          |          |

4. For parcel with split zoning what is the acreage/square footage of each zoning in the new parcels?

|                      | Parcel 1 | Parcel 2 | Parcel 3 | Parcel 4 |
|----------------------|----------|----------|----------|----------|
| Proposed Zoning Area | n/a      | n/a      |          |          |
| Proposed Zoning Area |          |          |          |          |

5. Was the parcel or lot that is proposed for division created (recorded) within the last 5 years? (If yes, public review of the parcel map will be required. See Planning and Building staff for additional materials that are required to be submitted.)

| Yes | No |
|-----|----|
|     |    |

6. Utilities:

| a. Sewer Service                | Municipal |
|---------------------------------|-----------|
| b. Electrical Service/Generator | NV Energy |
| c. Water Service                | Municipal |

- 7. Please describe the source of the water facilities necessary to serve the proposed tentative parcel map:
  - a. Water System Type:

| Individual wells |           |                                 |
|------------------|-----------|---------------------------------|
| Private water    | Provider: |                                 |
| Public water     | Provider: | Truckee Meadows Water Authority |

|                       | ■ No                                                                                                                                                                                                                                                                                                                                                                                                                                                                                                                                                                                                                                                                                                                                                                                                                                                                                                                                                                                                                                                                                                                                                                                                                                                                                                                                                                                                                                                                                                                                                                                                                                                                                                                                                                                                                                                                                                                                                                                                                                                                                                                           | ow                                                                                                                        | □ 1-3 ye                                                                                  | ears                                                                                              | ☐ 3-5 years                                                                                                                                      | ☐ 5+ years                                     |  |
|-----------------------|--------------------------------------------------------------------------------------------------------------------------------------------------------------------------------------------------------------------------------------------------------------------------------------------------------------------------------------------------------------------------------------------------------------------------------------------------------------------------------------------------------------------------------------------------------------------------------------------------------------------------------------------------------------------------------------------------------------------------------------------------------------------------------------------------------------------------------------------------------------------------------------------------------------------------------------------------------------------------------------------------------------------------------------------------------------------------------------------------------------------------------------------------------------------------------------------------------------------------------------------------------------------------------------------------------------------------------------------------------------------------------------------------------------------------------------------------------------------------------------------------------------------------------------------------------------------------------------------------------------------------------------------------------------------------------------------------------------------------------------------------------------------------------------------------------------------------------------------------------------------------------------------------------------------------------------------------------------------------------------------------------------------------------------------------------------------------------------------------------------------------------|---------------------------------------------------------------------------------------------------------------------------|-------------------------------------------------------------------------------------------|---------------------------------------------------------------------------------------------------|--------------------------------------------------------------------------------------------------------------------------------------------------|------------------------------------------------|--|
| c.                    | Washoe County Capital Improvements Program project?                                                                                                                                                                                                                                                                                                                                                                                                                                                                                                                                                                                                                                                                                                                                                                                                                                                                                                                                                                                                                                                                                                                                                                                                                                                                                                                                                                                                                                                                                                                                                                                                                                                                                                                                                                                                                                                                                                                                                                                                                                                                            |                                                                                                                           |                                                                                           |                                                                                                   |                                                                                                                                                  |                                                |  |
|                       | ☐ Ye                                                                                                                                                                                                                                                                                                                                                                                                                                                                                                                                                                                                                                                                                                                                                                                                                                                                                                                                                                                                                                                                                                                                                                                                                                                                                                                                                                                                                                                                                                                                                                                                                                                                                                                                                                                                                                                                                                                                                                                                                                                                                                                           | is .                                                                                                                      |                                                                                           |                                                                                                   | ■ No                                                                                                                                             |                                                |  |
| Wha                   | at sewer                                                                                                                                                                                                                                                                                                                                                                                                                                                                                                                                                                                                                                                                                                                                                                                                                                                                                                                                                                                                                                                                                                                                                                                                                                                                                                                                                                                                                                                                                                                                                                                                                                                                                                                                                                                                                                                                                                                                                                                                                                                                                                                       | services are                                                                                                              | necessary to a                                                                            | ccommoda                                                                                          | ite the proposed tentat                                                                                                                          | ive parcel map?                                |  |
|                       |                                                                                                                                                                                                                                                                                                                                                                                                                                                                                                                                                                                                                                                                                                                                                                                                                                                                                                                                                                                                                                                                                                                                                                                                                                                                                                                                                                                                                                                                                                                                                                                                                                                                                                                                                                                                                                                                                                                                                                                                                                                                                                                                | System Type                                                                                                               |                                                                                           |                                                                                                   | AT THE RESERVE OF SHIPS                                                                                                                          | Con Sansanare                                  |  |
|                       | □ Individual septic                                                                                                                                                                                                                                                                                                                                                                                                                                                                                                                                                                                                                                                                                                                                                                                                                                                                                                                                                                                                                                                                                                                                                                                                                                                                                                                                                                                                                                                                                                                                                                                                                                                                                                                                                                                                                                                                                                                                                                                                                                                                                                            |                                                                                                                           |                                                                                           |                                                                                                   |                                                                                                                                                  |                                                |  |
|                       |                                                                                                                                                                                                                                                                                                                                                                                                                                                                                                                                                                                                                                                                                                                                                                                                                                                                                                                                                                                                                                                                                                                                                                                                                                                                                                                                                                                                                                                                                                                                                                                                                                                                                                                                                                                                                                                                                                                                                                                                                                                                                                                                | ıblic system                                                                                                              | Provider:                                                                                 | Washo                                                                                             | e County                                                                                                                                         |                                                |  |
| b.                    | Available                                                                                                                                                                                                                                                                                                                                                                                                                                                                                                                                                                                                                                                                                                                                                                                                                                                                                                                                                                                                                                                                                                                                                                                                                                                                                                                                                                                                                                                                                                                                                                                                                                                                                                                                                                                                                                                                                                                                                                                                                                                                                                                      | e:                                                                                                                        |                                                                                           |                                                                                                   |                                                                                                                                                  |                                                |  |
|                       | ■ No                                                                                                                                                                                                                                                                                                                                                                                                                                                                                                                                                                                                                                                                                                                                                                                                                                                                                                                                                                                                                                                                                                                                                                                                                                                                                                                                                                                                                                                                                                                                                                                                                                                                                                                                                                                                                                                                                                                                                                                                                                                                                                                           | w                                                                                                                         | □ 1-3 ye                                                                                  | ears                                                                                              | ☐ 3-5 years                                                                                                                                      | ☐ 5+ years                                     |  |
|                       | Washaa                                                                                                                                                                                                                                                                                                                                                                                                                                                                                                                                                                                                                                                                                                                                                                                                                                                                                                                                                                                                                                                                                                                                                                                                                                                                                                                                                                                                                                                                                                                                                                                                                                                                                                                                                                                                                                                                                                                                                                                                                                                                                                                         | County Cani                                                                                                               | tal Improveme                                                                             | nte Brogran                                                                                       | n project?                                                                                                                                       |                                                |  |
| C.                    |                                                                                                                                                                                                                                                                                                                                                                                                                                                                                                                                                                                                                                                                                                                                                                                                                                                                                                                                                                                                                                                                                                                                                                                                                                                                                                                                                                                                                                                                                                                                                                                                                                                                                                                                                                                                                                                                                                                                                                                                                                                                                                                                | Tarrier Killer Hall                                                                                                       | tai iiripioveine                                                                          |                                                                                                   | 2000                                                                                                                                             |                                                |  |
|                       | □ Ye                                                                                                                                                                                                                                                                                                                                                                                                                                                                                                                                                                                                                                                                                                                                                                                                                                                                                                                                                                                                                                                                                                                                                                                                                                                                                                                                                                                                                                                                                                                                                                                                                                                                                                                                                                                                                                                                                                                                                                                                                                                                                                                           | S                                                                                                                         |                                                                                           |                                                                                                   | ■ No                                                                                                                                             |                                                |  |
| a.                    | Permit #                                                                                                                                                                                                                                                                                                                                                                                                                                                                                                                                                                                                                                                                                                                                                                                                                                                                                                                                                                                                                                                                                                                                                                                                                                                                                                                                                                                                                                                                                                                                                                                                                                                                                                                                                                                                                                                                                                                                                                                                                                                                                                                       |                                                                                                                           |                                                                                           |                                                                                                   | acre-feet per year                                                                                                                               |                                                |  |
| b.                    | Certifica                                                                                                                                                                                                                                                                                                                                                                                                                                                                                                                                                                                                                                                                                                                                                                                                                                                                                                                                                                                                                                                                                                                                                                                                                                                                                                                                                                                                                                                                                                                                                                                                                                                                                                                                                                                                                                                                                                                                                                                                                                                                                                                      | te#                                                                                                                       |                                                                                           |                                                                                                   | acre-feet per year                                                                                                                               |                                                |  |
| C.                    | Surface                                                                                                                                                                                                                                                                                                                                                                                                                                                                                                                                                                                                                                                                                                                                                                                                                                                                                                                                                                                                                                                                                                                                                                                                                                                                                                                                                                                                                                                                                                                                                                                                                                                                                                                                                                                                                                                                                                                                                                                                                                                                                                                        | Claim #                                                                                                                   |                                                                                           |                                                                                                   | core foot per uper                                                                                                                               |                                                |  |
|                       | Other, #                                                                                                                                                                                                                                                                                                                                                                                                                                                                                                                                                                                                                                                                                                                                                                                                                                                                                                                                                                                                                                                                                                                                                                                                                                                                                                                                                                                                                                                                                                                                                                                                                                                                                                                                                                                                                                                                                                                                                                                                                                                                                                                       | -                                                                                                                         |                                                                                           |                                                                                                   | acre-feet per year                                                                                                                               |                                                |  |
| d.                    | 0 11101, 11                                                                                                                                                                                                                                                                                                                                                                                                                                                                                                                                                                                                                                                                                                                                                                                                                                                                                                                                                                                                                                                                                                                                                                                                                                                                                                                                                                                                                                                                                                                                                                                                                                                                                                                                                                                                                                                                                                                                                                                                                                                                                                                    | 3,550                                                                                                                     |                                                                                           |                                                                                                   | acre-feet per year                                                                                                                               |                                                |  |
| a.                    | Title of t                                                                                                                                                                                                                                                                                                                                                                                                                                                                                                                                                                                                                                                                                                                                                                                                                                                                                                                                                                                                                                                                                                                                                                                                                                                                                                                                                                                                                                                                                                                                                                                                                                                                                                                                                                                                                                                                                                                                                                                                                                                                                                                     | those rights (                                                                                                            | as filed with th<br>rvation and Na                                                        |                                                                                                   | acre-feet per year                                                                                                                               | of Water Resources                             |  |
| a.                    | Title of t<br>Departm                                                                                                                                                                                                                                                                                                                                                                                                                                                                                                                                                                                                                                                                                                                                                                                                                                                                                                                                                                                                                                                                                                                                                                                                                                                                                                                                                                                                                                                                                                                                                                                                                                                                                                                                                                                                                                                                                                                                                                                                                                                                                                          | those rights (<br>ent of Conse                                                                                            | rvation and Na                                                                            | itural Reso                                                                                       | acre-feet per year                                                                                                                               | of Water Resources                             |  |
| Add Doe               | Title of the Department of the | those rights (<br>nent of Conse<br>ter rights will b<br>roperty conta<br>impact the p                                     | rvation and Na e purchased on in wetlands?                                                | the open ma<br>(If yes, pave on the                                                               | acre-feet per year ngineer in the Division urces): arket, if required. blease attach a prelim wetlands. Impacts to                               | ninary delineation map                         |  |
| Add<br>Doe            | Title of the Department of the | those rights (<br>nent of Conse<br>ter rights will b<br>roperty conta<br>impact the p                                     | rvation and Na<br>e purchased on<br>ain wetlands?<br>proposal will ha<br>S. Army Corps    | the open ma<br>(If yes, pave on the<br>of Enginee                                                 | acre-feet per year ngineer in the Division urces): arket, if required. blease attach a prelim wetlands. Impacts to                               | ninary delineation map<br>the wetlands may req |  |
| Add Doe desc perm Doe | Title of the Department of the | those rights ( tent of Conse ter rights will b roperty conta impact the p d from the U.3  No  ty contain sle is the secon | rvation and Na e purchased on in wetlands? proposal will ha S. Army Corps If yes, include | the open ma<br>(If yes, pave on the<br>of Engineer<br>a separate<br>es in excess<br>dividing this | acre-feet per year ngineer in the Division urces): arket, if required. blease attach a prelim wetlands. Impacts to ers.) e set of attachments ar | ninary delineation map<br>the wetlands may req |  |

| subje<br>Hydr                                             | ect to a<br>ologic R                                                                                                                                                                                                                                                                                                                                                                                                                                                                                                                                                                                                                                                                                                                                                                                                                                                                                                                                                                                                                                                                                                                                                                                                                                                                                                                                                                                                                                                                                                                                                                                                                                                                                                                                                                                                                                                                                                                                                                                                                                                                                                          | valanche<br>esource                                                                                                                                                                                                                                                                                                                                                                                                                                                                                                                                                                                                                                                                                                                                                                                                                                                                                                                                                                                                                                                                                                                                                                                                                                                                                                                                                                                                                                                                                                                                                                                                                                                                                                                                                                                                                                                                                                                                                                                                                                                                                                            | es, I<br>as c                                                                                                                                                                                                                                                                                                                                                                                                                                                                                                                                                                                                                                                                                                                                                                                                                                                                                                                                                                                                                                                                                                                                                                                                                                                                                                                                                                                                                                                                                                                                                                                                                                                                                                                                                                                                                                                                                                                                                                                                                                                                                                                  | eologic hazards such as active faults; hillside or mountainous areas; is it andslides, or flash floods; is it near a water body, stream, Significant lefined in Article 418, or riparian area such as the Truckee River, and/or an arge                                                                                                                                                                                                                                                                                                                                                                                                                                                                                                                                                                                                          |
|-----------------------------------------------------------|-------------------------------------------------------------------------------------------------------------------------------------------------------------------------------------------------------------------------------------------------------------------------------------------------------------------------------------------------------------------------------------------------------------------------------------------------------------------------------------------------------------------------------------------------------------------------------------------------------------------------------------------------------------------------------------------------------------------------------------------------------------------------------------------------------------------------------------------------------------------------------------------------------------------------------------------------------------------------------------------------------------------------------------------------------------------------------------------------------------------------------------------------------------------------------------------------------------------------------------------------------------------------------------------------------------------------------------------------------------------------------------------------------------------------------------------------------------------------------------------------------------------------------------------------------------------------------------------------------------------------------------------------------------------------------------------------------------------------------------------------------------------------------------------------------------------------------------------------------------------------------------------------------------------------------------------------------------------------------------------------------------------------------------------------------------------------------------------------------------------------------|--------------------------------------------------------------------------------------------------------------------------------------------------------------------------------------------------------------------------------------------------------------------------------------------------------------------------------------------------------------------------------------------------------------------------------------------------------------------------------------------------------------------------------------------------------------------------------------------------------------------------------------------------------------------------------------------------------------------------------------------------------------------------------------------------------------------------------------------------------------------------------------------------------------------------------------------------------------------------------------------------------------------------------------------------------------------------------------------------------------------------------------------------------------------------------------------------------------------------------------------------------------------------------------------------------------------------------------------------------------------------------------------------------------------------------------------------------------------------------------------------------------------------------------------------------------------------------------------------------------------------------------------------------------------------------------------------------------------------------------------------------------------------------------------------------------------------------------------------------------------------------------------------------------------------------------------------------------------------------------------------------------------------------------------------------------------------------------------------------------------------------|--------------------------------------------------------------------------------------------------------------------------------------------------------------------------------------------------------------------------------------------------------------------------------------------------------------------------------------------------------------------------------------------------------------------------------------------------------------------------------------------------------------------------------------------------------------------------------------------------------------------------------------------------------------------------------------------------------------------------------------------------------------------------------------------------------------------------------------------------------------------------------------------------------------------------------------------------------------------------------------------------------------------------------------------------------------------------------------------------------------------------------------------------------------------------------------------------------------------------------------------------------------------------------------------------------------------------------------------------------------------------------------------------------------------------------------------------------------------------------------------------------------------------------------------------------------------------------------------------------------------------------------------------------------------------------------------------------------------------------------------------------------------------------------------------------------------------------------------------------------------------------------------------------------------------------------------------------------------------------------------------------------------------------------------------------------------------------------------------------------------------------|--------------------------------------------------------------------------------------------------------------------------------------------------------------------------------------------------------------------------------------------------------------------------------------------------------------------------------------------------------------------------------------------------------------------------------------------------------------------------------------------------------------------------------------------------------------------------------------------------------------------------------------------------------------------------------------------------------------------------------------------------------------------------------------------------------------------------------------------------|
|                                                           | Yes                                                                                                                                                                                                                                                                                                                                                                                                                                                                                                                                                                                                                                                                                                                                                                                                                                                                                                                                                                                                                                                                                                                                                                                                                                                                                                                                                                                                                                                                                                                                                                                                                                                                                                                                                                                                                                                                                                                                                                                                                                                                                                                           | ■ No                                                                                                                                                                                                                                                                                                                                                                                                                                                                                                                                                                                                                                                                                                                                                                                                                                                                                                                                                                                                                                                                                                                                                                                                                                                                                                                                                                                                                                                                                                                                                                                                                                                                                                                                                                                                                                                                                                                                                                                                                                                                                                                           | С                                                                                                                                                                                                                                                                                                                                                                                                                                                                                                                                                                                                                                                                                                                                                                                                                                                                                                                                                                                                                                                                                                                                                                                                                                                                                                                                                                                                                                                                                                                                                                                                                                                                                                                                                                                                                                                                                                                                                                                                                                                                                                                              | If yes, include a separate set of attachments and maps.                                                                                                                                                                                                                                                                                                                                                                                                                                                                                                                                                                                                                                                                                                                                                                                          |
| Cour                                                      | ity Deve                                                                                                                                                                                                                                                                                                                                                                                                                                                                                                                                                                                                                                                                                                                                                                                                                                                                                                                                                                                                                                                                                                                                                                                                                                                                                                                                                                                                                                                                                                                                                                                                                                                                                                                                                                                                                                                                                                                                                                                                                                                                                                                      | lopment                                                                                                                                                                                                                                                                                                                                                                                                                                                                                                                                                                                                                                                                                                                                                                                                                                                                                                                                                                                                                                                                                                                                                                                                                                                                                                                                                                                                                                                                                                                                                                                                                                                                                                                                                                                                                                                                                                                                                                                                                                                                                                                        | arcel<br>: Cod                                                                                                                                                                                                                                                                                                                                                                                                                                                                                                                                                                                                                                                                                                                                                                                                                                                                                                                                                                                                                                                                                                                                                                                                                                                                                                                                                                                                                                                                                                                                                                                                                                                                                                                                                                                                                                                                                                                                                                                                                                                                                                                 | map involve common open space as defined in Article 408 of the Washoe e? (If so, please identify all proposed non-residential uses and all the open                                                                                                                                                                                                                                                                                                                                                                                                                                                                                                                                                                                                                                                                                              |
|                                                           | Yes                                                                                                                                                                                                                                                                                                                                                                                                                                                                                                                                                                                                                                                                                                                                                                                                                                                                                                                                                                                                                                                                                                                                                                                                                                                                                                                                                                                                                                                                                                                                                                                                                                                                                                                                                                                                                                                                                                                                                                                                                                                                                                                           | ☑ No                                                                                                                                                                                                                                                                                                                                                                                                                                                                                                                                                                                                                                                                                                                                                                                                                                                                                                                                                                                                                                                                                                                                                                                                                                                                                                                                                                                                                                                                                                                                                                                                                                                                                                                                                                                                                                                                                                                                                                                                                                                                                                                           | о                                                                                                                                                                                                                                                                                                                                                                                                                                                                                                                                                                                                                                                                                                                                                                                                                                                                                                                                                                                                                                                                                                                                                                                                                                                                                                                                                                                                                                                                                                                                                                                                                                                                                                                                                                                                                                                                                                                                                                                                                                                                                                                              | If yes, include a separate set of attachments and maps.                                                                                                                                                                                                                                                                                                                                                                                                                                                                                                                                                                                                                                                                                                                                                                                          |
|                                                           |                                                                                                                                                                                                                                                                                                                                                                                                                                                                                                                                                                                                                                                                                                                                                                                                                                                                                                                                                                                                                                                                                                                                                                                                                                                                                                                                                                                                                                                                                                                                                                                                                                                                                                                                                                                                                                                                                                                                                                                                                                                                                                                               |                                                                                                                                                                                                                                                                                                                                                                                                                                                                                                                                                                                                                                                                                                                                                                                                                                                                                                                                                                                                                                                                                                                                                                                                                                                                                                                                                                                                                                                                                                                                                                                                                                                                                                                                                                                                                                                                                                                                                                                                                                                                                                                                |                                                                                                                                                                                                                                                                                                                                                                                                                                                                                                                                                                                                                                                                                                                                                                                                                                                                                                                                                                                                                                                                                                                                                                                                                                                                                                                                                                                                                                                                                                                                                                                                                                                                                                                                                                                                                                                                                                                                                                                                                                                                                                                                | sed, will the community be gated? If so, is a public trail system easement livision?                                                                                                                                                                                                                                                                                                                                                                                                                                                                                                                                                                                                                                                                                                                                                             |
| N/A                                                       |                                                                                                                                                                                                                                                                                                                                                                                                                                                                                                                                                                                                                                                                                                                                                                                                                                                                                                                                                                                                                                                                                                                                                                                                                                                                                                                                                                                                                                                                                                                                                                                                                                                                                                                                                                                                                                                                                                                                                                                                                                                                                                                               |                                                                                                                                                                                                                                                                                                                                                                                                                                                                                                                                                                                                                                                                                                                                                                                                                                                                                                                                                                                                                                                                                                                                                                                                                                                                                                                                                                                                                                                                                                                                                                                                                                                                                                                                                                                                                                                                                                                                                                                                                                                                                                                                |                                                                                                                                                                                                                                                                                                                                                                                                                                                                                                                                                                                                                                                                                                                                                                                                                                                                                                                                                                                                                                                                                                                                                                                                                                                                                                                                                                                                                                                                                                                                                                                                                                                                                                                                                                                                                                                                                                                                                                                                                                                                                                                                |                                                                                                                                                                                                                                                                                                                                                                                                                                                                                                                                                                                                                                                                                                                                                                                                                                                  |
|                                                           |                                                                                                                                                                                                                                                                                                                                                                                                                                                                                                                                                                                                                                                                                                                                                                                                                                                                                                                                                                                                                                                                                                                                                                                                                                                                                                                                                                                                                                                                                                                                                                                                                                                                                                                                                                                                                                                                                                                                                                                                                                                                                                                               |                                                                                                                                                                                                                                                                                                                                                                                                                                                                                                                                                                                                                                                                                                                                                                                                                                                                                                                                                                                                                                                                                                                                                                                                                                                                                                                                                                                                                                                                                                                                                                                                                                                                                                                                                                                                                                                                                                                                                                                                                                                                                                                                |                                                                                                                                                                                                                                                                                                                                                                                                                                                                                                                                                                                                                                                                                                                                                                                                                                                                                                                                                                                                                                                                                                                                                                                                                                                                                                                                                                                                                                                                                                                                                                                                                                                                                                                                                                                                                                                                                                                                                                                                                                                                                                                                | policies of the adopted area plan in which the project is located that require policies and how does the project comply.                                                                                                                                                                                                                                                                                                                                                                                                                                                                                                                                                                                                                                                                                                                         |
|                                                           | Yes                                                                                                                                                                                                                                                                                                                                                                                                                                                                                                                                                                                                                                                                                                                                                                                                                                                                                                                                                                                                                                                                                                                                                                                                                                                                                                                                                                                                                                                                                                                                                                                                                                                                                                                                                                                                                                                                                                                                                                                                                                                                                                                           | ☑ No                                                                                                                                                                                                                                                                                                                                                                                                                                                                                                                                                                                                                                                                                                                                                                                                                                                                                                                                                                                                                                                                                                                                                                                                                                                                                                                                                                                                                                                                                                                                                                                                                                                                                                                                                                                                                                                                                                                                                                                                                                                                                                                           | )                                                                                                                                                                                                                                                                                                                                                                                                                                                                                                                                                                                                                                                                                                                                                                                                                                                                                                                                                                                                                                                                                                                                                                                                                                                                                                                                                                                                                                                                                                                                                                                                                                                                                                                                                                                                                                                                                                                                                                                                                                                                                                                              | If yes, include a separate set of attachments and maps.                                                                                                                                                                                                                                                                                                                                                                                                                                                                                                                                                                                                                                                                                                                                                                                          |
|                                                           |                                                                                                                                                                                                                                                                                                                                                                                                                                                                                                                                                                                                                                                                                                                                                                                                                                                                                                                                                                                                                                                                                                                                                                                                                                                                                                                                                                                                                                                                                                                                                                                                                                                                                                                                                                                                                                                                                                                                                                                                                                                                                                                               |                                                                                                                                                                                                                                                                                                                                                                                                                                                                                                                                                                                                                                                                                                                                                                                                                                                                                                                                                                                                                                                                                                                                                                                                                                                                                                                                                                                                                                                                                                                                                                                                                                                                                                                                                                                                                                                                                                                                                                                                                                                                                                                                |                                                                                                                                                                                                                                                                                                                                                                                                                                                                                                                                                                                                                                                                                                                                                                                                                                                                                                                                                                                                                                                                                                                                                                                                                                                                                                                                                                                                                                                                                                                                                                                                                                                                                                                                                                                                                                                                                                                                                                                                                                                                                                                                | area plan modifiers in the Development Code in which the project is located If so, which modifiers and how does the project comply?                                                                                                                                                                                                                                                                                                                                                                                                                                                                                                                                                                                                                                                                                                              |
| Sou                                                       | theast                                                                                                                                                                                                                                                                                                                                                                                                                                                                                                                                                                                                                                                                                                                                                                                                                                                                                                                                                                                                                                                                                                                                                                                                                                                                                                                                                                                                                                                                                                                                                                                                                                                                                                                                                                                                                                                                                                                                                                                                                                                                                                                        | Planniı                                                                                                                                                                                                                                                                                                                                                                                                                                                                                                                                                                                                                                                                                                                                                                                                                                                                                                                                                                                                                                                                                                                                                                                                                                                                                                                                                                                                                                                                                                                                                                                                                                                                                                                                                                                                                                                                                                                                                                                                                                                                                                                        | ng A                                                                                                                                                                                                                                                                                                                                                                                                                                                                                                                                                                                                                                                                                                                                                                                                                                                                                                                                                                                                                                                                                                                                                                                                                                                                                                                                                                                                                                                                                                                                                                                                                                                                                                                                                                                                                                                                                                                                                                                                                                                                                                                           | rea. 1/2 acre lots required. The parcel map is in compliance.                                                                                                                                                                                                                                                                                                                                                                                                                                                                                                                                                                                                                                                                                                                                                                                    |
|                                                           |                                                                                                                                                                                                                                                                                                                                                                                                                                                                                                                                                                                                                                                                                                                                                                                                                                                                                                                                                                                                                                                                                                                                                                                                                                                                                                                                                                                                                                                                                                                                                                                                                                                                                                                                                                                                                                                                                                                                                                                                                                                                                                                               |                                                                                                                                                                                                                                                                                                                                                                                                                                                                                                                                                                                                                                                                                                                                                                                                                                                                                                                                                                                                                                                                                                                                                                                                                                                                                                                                                                                                                                                                                                                                                                                                                                                                                                                                                                                                                                                                                                                                                                                                                                                                                                                                |                                                                                                                                                                                                                                                                                                                                                                                                                                                                                                                                                                                                                                                                                                                                                                                                                                                                                                                                                                                                                                                                                                                                                                                                                                                                                                                                                                                                                                                                                                                                                                                                                                                                                                                                                                                                                                                                                                                                                                                                                                                                                                                                | ticle 418, Significant Hydrologic Resources? If yes, please address Special thin Section 110.418.30 in a separate attachment.                                                                                                                                                                                                                                                                                                                                                                                                                                                                                                                                                                                                                                                                                                                    |
|                                                           | Yes                                                                                                                                                                                                                                                                                                                                                                                                                                                                                                                                                                                                                                                                                                                                                                                                                                                                                                                                                                                                                                                                                                                                                                                                                                                                                                                                                                                                                                                                                                                                                                                                                                                                                                                                                                                                                                                                                                                                                                                                                                                                                                                           | ■ No                                                                                                                                                                                                                                                                                                                                                                                                                                                                                                                                                                                                                                                                                                                                                                                                                                                                                                                                                                                                                                                                                                                                                                                                                                                                                                                                                                                                                                                                                                                                                                                                                                                                                                                                                                                                                                                                                                                                                                                                                                                                                                                           | 0                                                                                                                                                                                                                                                                                                                                                                                                                                                                                                                                                                                                                                                                                                                                                                                                                                                                                                                                                                                                                                                                                                                                                                                                                                                                                                                                                                                                                                                                                                                                                                                                                                                                                                                                                                                                                                                                                                                                                                                                                                                                                                                              | If yes, include a separate set of attachments and maps.                                                                                                                                                                                                                                                                                                                                                                                                                                                                                                                                                                                                                                                                                                                                                                                          |
| Distudings orted ic yads to mane iect oddings wings a spe | rbed ares and I and plands of e excent earth exceeds design and no ecial use                                                                                                                                                                                                                                                                                                                                                                                                                                                                                                                                                                                                                                                                                                                                                                                                                                                                                                                                                                                                                                                                                                                                                                                                                                                                                                                                                                                                                                                                                                                                                                                                                                                                                                                                                                                                                                                                                                                                                                                                                                                  | ea exce<br>andscap<br>laced as<br>earth to<br>avated,<br>nen stru<br>any of<br>plan f<br>ot disclo                                                                                                                                                                                                                                                                                                                                                                                                                                                                                                                                                                                                                                                                                                                                                                                                                                                                                                                                                                                                                                                                                                                                                                                                                                                                                                                                                                                                                                                                                                                                                                                                                                                                                                                                                                                                                                                                                                                                                                                                                             | eedir<br>ping<br>s fill<br>be i<br>whe<br>uctur<br>f the<br>or ro<br>sed<br>for g                                                                                                                                                                                                                                                                                                                                                                                                                                                                                                                                                                                                                                                                                                                                                                                                                                                                                                                                                                                                                                                                                                                                                                                                                                                                                                                                                                                                                                                                                                                                                                                                                                                                                                                                                                                                                                                                                                                                                                                                                                              | Grading  ng additional questions if the project anticipates grading that involves: ng twenty-five thousand (25,000) square feet not covered by streets, (2) More than one thousand (1,000) cubic yards of earth to be in a special flood hazard area; (3) More than five thousand (5,000) mported and placed as fill; (4) More than one thousand (1,000) cubic either or not the earth will be exported from the property; or (5) If a re will be established over four and one-half (4.5) feet high. If your e above criteria, you shall either provide a preliminary grading and eview OR if these criteria are exceeded with the final construction at the Tentative Parcel Map Application, you shall be required to apply grading and you will be delayed up to three months, if approved.  material are you proposing to excavate on site? |
|                                                           | Does Cour space  If priv provi  N/A  Are t comp  Are t that r  Sou  Is the Revie of Cours of | subject to a Hydrologic R area of ground Yes  Does the ten County Deve space parcels  Yes  If private road provided through N/A  Are there any compliance?  Yes  Are there any that require compliance?  Southeast  Is the project Review Consumpliance of the project Review Consumplianc | subject to avalanch Hydrologic Resource area of groundwater  Yes Note Note The Note of Space parcels.)?  The Yes Note Note The The Note Th | subject to avalanches, I Hydrologic Resource as carea of groundwater recharges area of groundwater recharges are proposed provided through the subcompliance? If so, which    Yes   No                                                                                                                                                                                                                                                                                                                                                                                                           |

| N/A                                                                                                                                                                                                                                                                     |
|-------------------------------------------------------------------------------------------------------------------------------------------------------------------------------------------------------------------------------------------------------------------------|
|                                                                                                                                                                                                                                                                         |
| Can the disturbed area be seen from off-site? If yes, from which directions, and which properties or roadways? What measures will be taken to mitigate their impacts?                                                                                                   |
| N/A                                                                                                                                                                                                                                                                     |
| What is the slope (Horizontal/Vertical) of the cut and fill areas proposed to be? What methods will be used to prevent erosion until the revegetation is established?                                                                                                   |
| N/A                                                                                                                                                                                                                                                                     |
| Are you planning any berms and, if so, how tall is the berm at its highest? How will it be stabilized and/or revegetated?                                                                                                                                               |
| N/A                                                                                                                                                                                                                                                                     |
| Are retaining walls going to be required? If so, how high will the walls be, will there be multiple walls with intervening terracing, and what is the wall construction (i.e. rockery, concrete, timber, manufactured block)? How will the visual impacts be mitigated? |
| N/A                                                                                                                                                                                                                                                                     |
| Will the grading proposed require removal of any trees? If so, what species, how many, and of what size?                                                                                                                                                                |
| N/A                                                                                                                                                                                                                                                                     |
| What type of revegetation seed mix are you planning to use and how many pounds per acre do you intend to broadcast? Will you use mulch and, if so, what type?                                                                                                           |
| N/A                                                                                                                                                                                                                                                                     |

| N/A                                      |                                                                                                       |
|------------------------------------------|-------------------------------------------------------------------------------------------------------|
|                                          |                                                                                                       |
| Have you reviewed<br>you incorporated th | I the revegetation plan with the Washoe Storey Conservation District? If yes, have being suggestions? |
| N/A                                      |                                                                                                       |
|                                          |                                                                                                       |
|                                          |                                                                                                       |
| Surveyor:                                |                                                                                                       |
| Name                                     | James Bedard                                                                                          |
|                                          | 580 Mt. Rose Street                                                                                   |
| Name                                     |                                                                                                       |
| Name<br>Address                          | 580 Mt. Rose Street                                                                                   |
| Name<br>Address<br>Phone                 | 580 Mt. Rose Street<br>775.432.2067                                                                   |
| Name Address Phone Cell                  | 580 Mt. Rose Street<br>775.432.2067<br>775.741.7898                                                   |

### EXHIBIT "C"

### DESCRIPTION OF PRIVATE SEWER EASEMENT

A portion of Lot 4A shown on that Record of Survey in support of a Boundary Line Adjustment map 6158, recorded May 19, 2020 as File No. 5030986, official Records of Washoe County, Nevada, situate in the Northeast 1/4 of Section 27, Township 18 North, Range 20 East, Mount Diablo Base & Meridian, County of Washoe, State of Nevada, described as follows:

COMMENCING at a 5/8" rebar with 2" aluminum cap marking the North 1/4 Corner of said Section 27;

THENCE South 00°42′49" West, along the center of section line, a distance of 2096.69 feet, to the northwest corner of Lot 3A show on said map;

THENCE along the westerly line of said Lots 3A and 4A, South 24°41′55" East, a distance of 141.56 feet to the northerly right-of way of Huron Trail, being a point on a 45.00-foot radius curve to the right;

THENCE departing said westerly line, along said right-of-way, along the arc of said curve, from a tangent which bears North 49°58′53″ East, an arc length of 92.08 feet through a central angle of 117°14′44″ to the southwest corner of said Lot 4A, marked by an iron pipe capped "PLS 8321", being the POINT OF BEGINNING;

THENCE along said right-of-way, along the arc of a 45.00-foot radius curve to the left, from a tangent which bears North 12°46′23" West, a distance of 8.04 feet, through a central angle of 10°14′23";

THENCE departing said right-of-way, North 77°11'42" East, a distance of 141.65 feet;

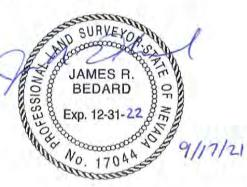
THENCE South 30°57′26" East, a distance of 8.42 feet, to a point on the southerly line of said Lot 4A;

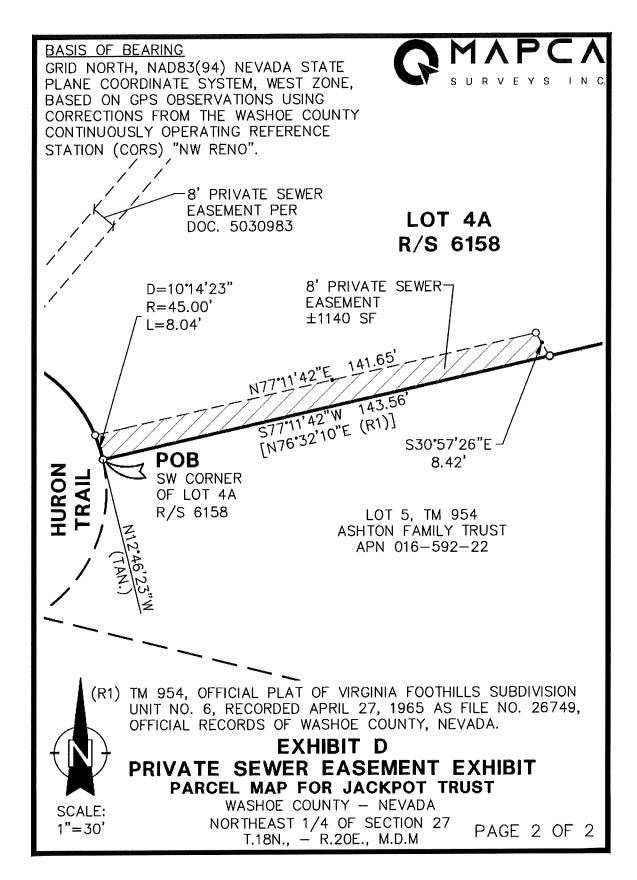
Thence along said southerly line, South 77°11'42" West, a distance of 143.56 feet, to the POINT OF BEGINNING.

Containing 1,140 square feet, more or less.

BASIS OF BEARINGS: Grid North, NAD83 (94 HARN) Nevada State Plane Coordinate System, West Zone, based on GPS observations using corrections from the Washoe County Continuously Operating Reference Station (CORS) "NW Reno".

James R. Bedard Nevada PLS 17044 on behalf of MAPCA Surveys, Inc. 580 Mount Rose St. Reno, Nevada 89509 (775) 432-2067







9.7.2021

# PARCEL MAP FOR JACKPOT TRUST 14415 SITTING BULL CIRCLE, WASHOE COUNTY, NEVADA APN 016-592-28


# LOT CLOSURE CALCULATIONS

### Prepared for:

David Dow, Trustee 18124 Wedge Parkway, Unit 427 Reno, Nevada 89511

### Prepared by:

MAPCA Surveys, Inc. James Bedard, PLS 580 Mt. Rose Street Reno, Nevada 89509



Lot Closure Report - Lot : JACKPOT \_\_\_\_\_\_ Starting location (North, East) = (14820568.351, 2302707.589) (In the table below, the Length of Curves refers to the chord length. and the Bearing of Curves refers to the chord bearing.) Leg Segment Bearing Length Front End\_Northing End\_Easting N73°17'18"E 219.000 No 14820631.325 1 Line 2302917.339 2 Line N48°47'16"E 107.850 No 14820702.382 2302998.472 \$28°34'48"E 191.810 No 14820533.944 2303090.231 3 Line S77°11'42"W 283.430 No 14820471.127 2302813.850 Line 288°36'15" 76.838 No 14820495.640 5 Curve 2302741.027 ARC= 92.084, RAD= 45.000, DELTA= 117°14'44" BC\_TO\_RAD= S77°13'37"W RAD\_TO\_EC= N40°01'07"W SUBTRACT\_ARC\_AREA = 1171.734 N24°41'55"W 80.030 No 14820568.349 6 Line 2302707.587 Ending location (North, East) = ( 14820568.349, 2302707.587 ) **Total Distance** : 974.204 **Total Traverse Stations: 7** Misclosure Direction : N51°35'55"E (from ending location to starting location) Misclosure Distance : 0.003

Error of Closure

\*\*\*\*\*\*\*

= 1.000659 Acres

**ARFA** 

Page 2 of 4

: 43588.717 sq. ft. (straight segment added to close traverse)

Lot Closure Report - Lot : Lot 4A-1

Starting location (North, East) = (14820621.020, 2302883.017)

(In the table below, the Length of Curves refers to the chord length.

and the Bearing of Curves refers to the chord bearing.)

| Leg | Segme | ent Bearing | Length   | Front | End_Northing | End_Easting |
|-----|-------|-------------|----------|-------|--------------|-------------|
|     |       |             |          |       |              |             |
| 1   | Line  | N73°17'18"E | 35.840 l | No    | 14820631.326 | 2302917.343 |
| 2   | Line  | N48°47'16"E | 107.850  | No    | 14820702.383 | 2302998.476 |
| 3   | Line  | S28°34'48"E | 191.810  | No    | 14820533.945 | 2303090.235 |
| 4   | Line  | S77°11'42"W | 139.870  | No    | 14820502.945 | 2302953.844 |
| 5   | Line  | N30°57'26"W | 137.690  | No    | 14820621.021 | 2302883.016 |
|     |       |             |          |       |              |             |

Ending location (North, East) = (14820621.021, 2302883.016)

Total Distance

: 613.060

**Total Traverse Stations: 6** 

Misclosure Direction : S28°06'15"E (from ending location to starting location)

Misclosure Distance : 0.002

Error of Closure : 1:388651.5

AREA : 21805.262 sq. ft. (straight segment added to close traverse)

= 0.500580 Acres

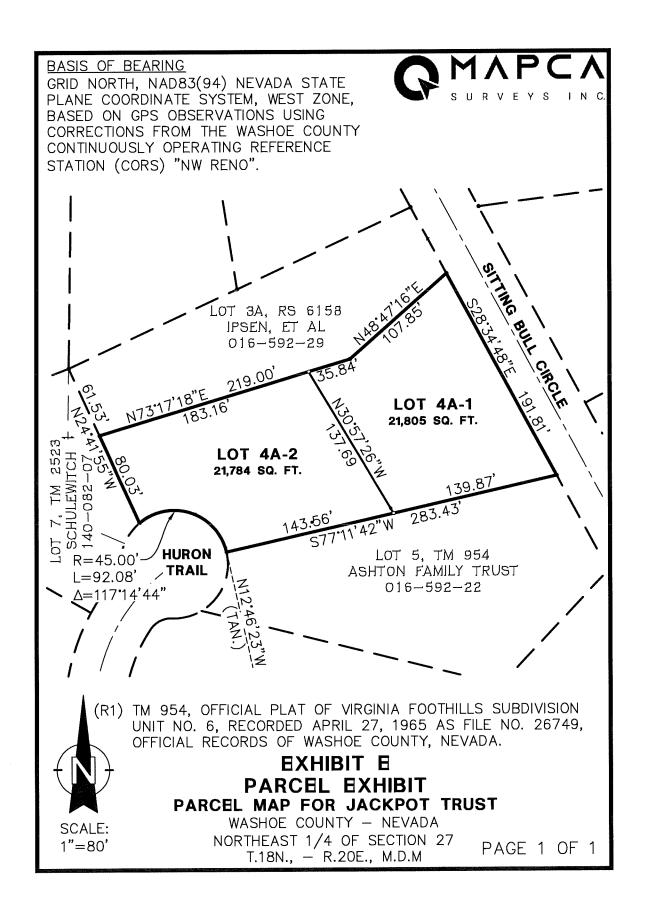
\*\*\*\*\*\*\*\*

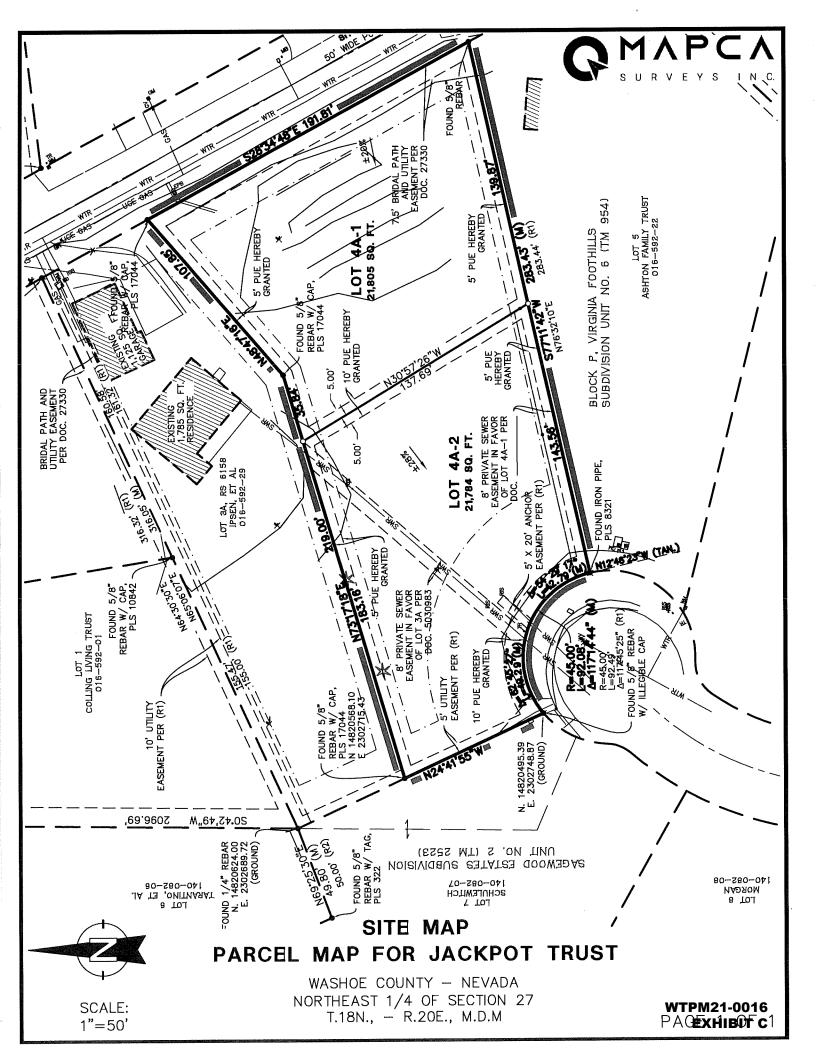
Lot Closure Report - Lot: Lot 4A-2 Starting location (North, East) = (14820568.351, 2302707.589) (In the table below, the Length of Curves refers to the chord length. and the Bearing of Curves refers to the chord bearing.) Length Front End\_Northing End\_Easting Leg Segment Bearing N73°17'18"E 183.160 No 14820621.019 2302883.013 1 Line S30°57'26"E 137.690 No 14820502.943 2302953.841 2 Line 3 Line S77°11'42"W 143.560 No 14820471.125 2302813.851 288°36'15" 76.838 No 14820495.639 2302741.028 4 Curve ARC= 92.084, RAD= 45.000, DELTA= 117°14'44" BC\_TO\_RAD= S77°13'37"W RAD TO EC= N40°01'07"W SUBTRACT ARC AREA = 1171.734 N24°41'55"W 80.030 No 14820568.348 2302707.588 Ending location (North, East) = ( 14820568.348, 2302707.588 ) **Total Distance** : 636.524 Total Traverse Stations: 6 Misclosure Direction : N23°49'21"E (from ending location to starting location) Misclosure Distance : 0.003 Error of Closure : 1:191128.6 : 21783.738 sq. ft. (straight segment added to close traverse) **AREA** 

= 0.500086 Acres

\*\*\*\*\*\*

Page 4 of 4





WE, THE UNDERSIGNED OWNERS OF THE AFFECTED PARCELS SHOWN ON THIS RECORD OF SURVEY DO HEREBY STATE:

- 1. WE HAVE EXAMINED THIS PLAT AND APPROVE AND AUTHORIZE ITS RECORDING;
- 2. WE AGREE TO EXECUTE THE REQUIRED DOCUMENTS CREATING ANY EASEMENT
- 3. WE AGREE TO EXECUTE THE REQUIRED DOCUMENTS ABANDONING ANY EXISTING EASEMENTS PURSUANT TO THE PROVISIONS OF NRS 278.010 TO 278.360, INCLUSIVE;
- 4. ALL PROPERTY TAXES ON THE LAND FOR THE CURRENT FISCAL YEAR HAVE BEEN PAID;
- 5. ANY LENDER WITH AN IMPOUND ACCOUNT FOR THE PAYMENT OF TAXES HAS BEEN NOTIFIED OF THE ADJUSTMENT OF THE BOUNDARY OR THE TRANSFER OF LAND:

6. WE AGREE TO ACCEPT ANY DRAINAGE ONTO THEIR PROPERTY RESULTING FROM

DAVID DOW
TRUSTEE, JACKPOT TRUST u/d/t DATED AUGUST 29, 2006

SHRISTOPHER G. IPSEN

DATE

DATE

Jennyer Helbett HNIFER C. PALLETT

4-2-20 DATE

# NOTARY CERTIFICATE

STATE OF NEVADA
COUNTY OF WESKOL

THIS INSTRUMENT WAS ACKNOWLEDGED BEFORE ME ON THIS \_\_\_\_\_ DAY OF \_\_\_\_\_\_, 2020, BY DAVID DOW AS TRUSTEE OF THE JACKPOT TRUST u/d/t DATED AUGUST 29, 2006.

More Holliday

NOTARY PUBLIC



# NOTARY CERTIFICATE

STATE OF Washer

THIS INSTRUMENT WAS ACKNOWLEDGED BEFORE ME ON THIS \_\_\_\_\_ DAY OF \_\_\_\_\_\_, 2020, BY CHRISTOPHER G. IPSEN AND JENNIFER C. HALLETT.

NOTARY PUBLIC



# DISTRICT BOARD OF HEALTH CERTIFICATE

THIS MAP IS APPROVED BY THE WASHOE COUNTY DISTRICT BOARD OF HEALTH. THIS APPROVAL CONCERNS SEWAGE DISPOSAL, WATER POLLUTION, WATER QUALITY, AND WATER SUPPLY FACILITIES. THIS MAP HAS BEEN FOUND TO MEET ALL APPLICABLE REQUIREMENTS AND PROVISIONS OF THE ENVIRONMENTAL HEALTH SERVICES DIVISION OF THE WASHOE COUNTY HEALTH DISTRICT.

FOR THE DISTRICT BOARD OF HEALTH

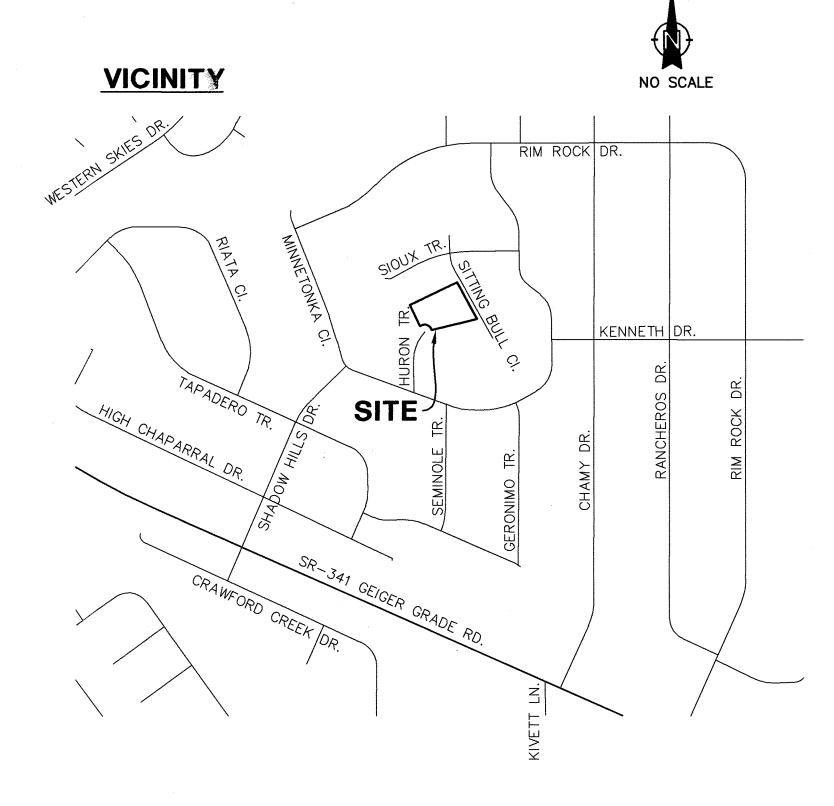
4/9/2026 DATE

Mesley Rubio

Elfs Supervisor

# RECORD OF SURVEY IN SUPPORT OF A BOUNDARY LINE ADJUSTMENT FOR IPSEN AND DOW

LOTS 3 & 4, BLOCK "P", VIRGINIA FOOTHILLS SUBDIVISION UNIT NO. 6, WITHIN THE NE 1/4 OF SECTION 27, T.18 N. - R.20 E., M.D.B.&M. WASHOE COUNTY, NEVADA



# TITLE COMPANY CERTIFICATE

THE UNDERSIGNED HEREBY CERTIFIES THAT THIS PLAT HAS BEEN EXAMINED AND THAT JACKPOT TRUST, CHRISTOPHER G. IPSEN, AND JENNIFER C. HALLETT OWN OF RECORD AN INTEREST IN THE LANDS DELINEATED HEREON, AND THAT THEY ARE THE ONLY OWNERS OF RECORD OF SAID LAND, THAT NO ONE HOLDS OF RECORD A SECURITY INTEREST IN THE LANDS AND THAT THERE ARE NO LIENS OF RECORD AGAINST THE OWNERS FOR DELINQUENT STATE, COUNTY, MUNICIPAL, FEDERAL, OR LOCAL TAXES OR SPECIAL ASSESSMENTS, EXCEPT THE FOLLOWING DOCUMENTS:

5-6-2020

FIRST CENTENNIAL TITLE COMPANY
OF NEVADA

Lisa Quilici

NAME

Secretary
ITS

# NOTES

DOC. 4459007

- 2. NO ADDITIONAL PARCELS ARE CREATED AS A RESULT OF THIS BOUNDARY LINE ADJUSTMENT.

# TAX CERTIFICATE

THE UNDERSIGNED HEREBY CERTIFIES THAT ALL PROPERTY TAXES ON THE LAND FOR THE FISCAL YEAR HAVE BEEN PAID AND THAT THE FULL AMOUNT OF ANY DEFERRED PROPERTY TAXES FOR THE CONVERSION OF THE PROPERTY FROM AGRICULTURAL USE HAS BEEN PAID PURSUANT TO NRS 361A.265.

APN 016-592-23 & 016-592-24

TAMMI DAVIS WASHOE COUNTY TREASURER

My DEPUTO 3

4/7/2020

Margaret Lazza.

NAME
DEPUTY TREASURER

# **GOVERNING AGENCY CERTIFICATE**

THE UNDERSIGNED CERTIFIES THAT THIS MAP HAS BEEN REVIEWED AND APPROVED BY WASHOE COUNTY.

Wayne Handlock
NAME

5-19-20

County Sulveyol



# SURVEYOR'S CERTIFICATE

I, JAMES R. BEDARD, A PROFESSIONAL LAND SURVEYOR REGISTERED IN THE STATE OF NEVADA, CERTIFY THAT:

- 1. THIS PLAT REPRESENTS THE RESULTS OF A SURVEY CONDUCTED UNDER MY SUPERVISION AT THE INSTANCE OF CHRIS IPSEN AND DAVID DOW.
- 2. THE LAND SURVEYED LIES WITHIN THE NORTHEAST 1/4 OF SECTION 27, TOWNSHIP 18 NORTH, RANGE 20 EAST, MOUNT DIABLO BASE AND MERIDIAN, WASHOE COUNTY, NEVADA, AND THE SURVEY WAS COMPLETED ON JUNE 26, 2019.
- 3. THIS PLAT COMPLIES WITH APPLICABLE STATUTES OF THIS STATE AND ANY LOCAL ORDINANCES IN EFFECT ON THE DATE THAT THE SURVEY WAS COMPLETED, AND THE SURVEY WAS CONDUCTED IN ACCORDANCE WITH CHAPTERS 278 AND 625 OF THE NEVADA REVISED STATUTES AND CHAPTER 625 OF THE NEVADA ADMINISTRATIVE CODE.
- 4. THE MONUMENTS DEPICTED ON THE PLAT ARE OF THE CHARACTER SHOWN, OCCUPY THE POSITIONS INDICATED AND ARE OF SUFFICIENT DURABILITY.
- 5. NO NEW PARCELS ARE BEING CREATED AS A RESULT OF THIS BOUNDARY LINE ADJUSTMENT.

JAMES R. BEDARD
NEVADA LICENSED LAND SURVEYOR NO. 17044
ON BEHALF OF MAPCA SURVEYS, INC.

# JAMES R. 0 BEDARD M Exp: 12-31-20 M 1/9/2020

# COUNTY RECORDER'S CERTIFICATE

FILE NO. 5030986, FILED FOR RECORD AT THE REQUEST OF DAVID G DOW ON THIS 19th DAY OF MAY OF MASHOE COUNTY, NEVADA.

FEE: 45.00

KALIE M. WORK WASHOE COUNTY RECORDER

A. Peaslee

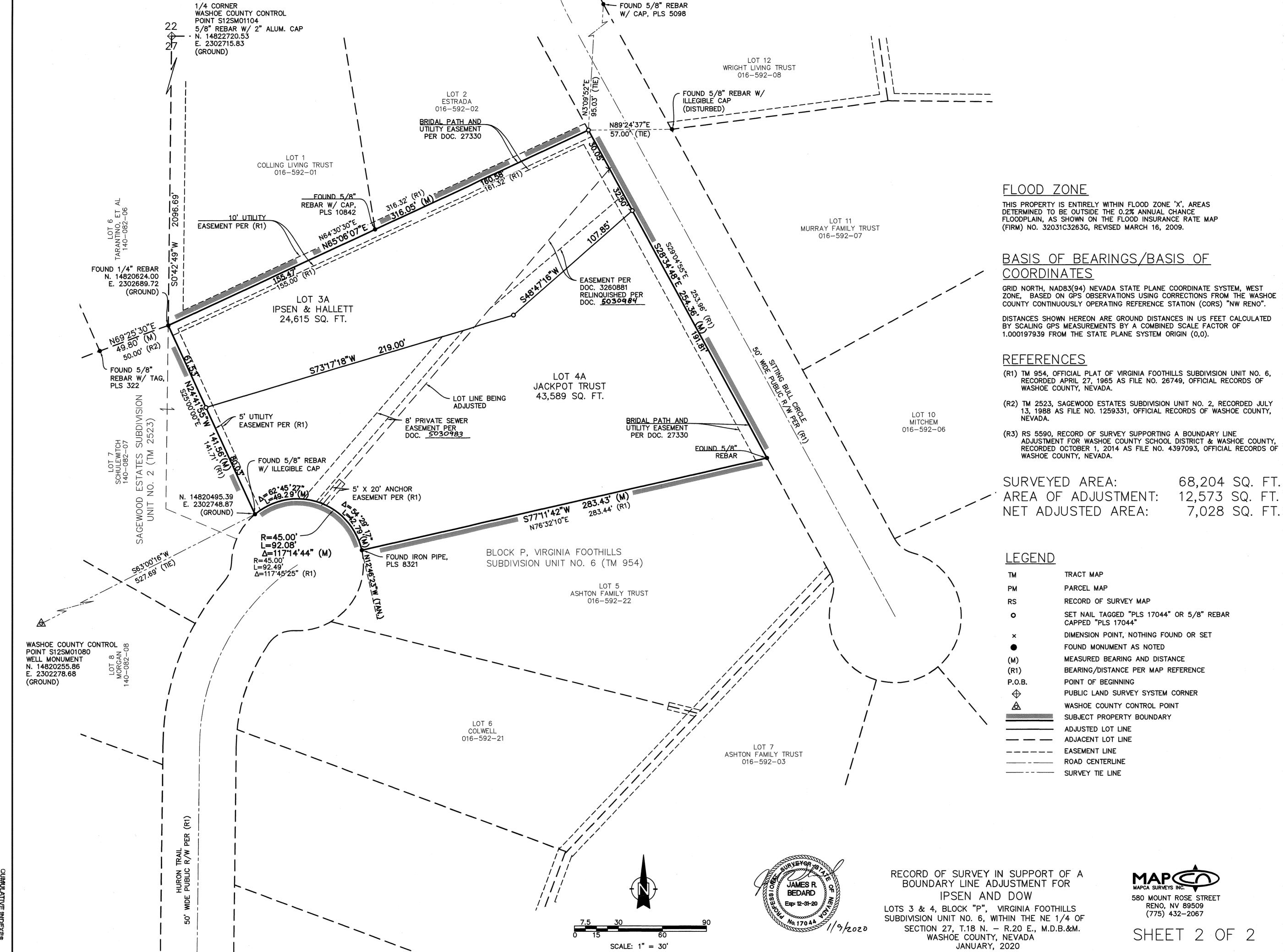
NAME
DEPUTY RECORDER

RECORD OF SURVEY IN SUPPORT OF A BOUNDARY LINE ADJUSTMENT FOR IPSEN AND DOW

LOTS 3 & 4, BLOCK "P", VIRGINIA FOOTHILLS SUBDIVISION UNIT NO. 6, WITHIN THE NE 1/4 OF SECTION 27, T.18 N. - R.20 E., M.D.B.&M. WASHOE COUNTY, NEVADA JANUARY, 2020



SHEET 1 OF 2



Record of Survey Map 6158A

# **OWNER'S CERTIFICATE**

THIS IS TO CERTIFY THAT THE UNDERSIGNED, JACKPOT TRUST U/D/T DATED AUGUST 29, 2006, IS THE OWNER OF THE TRACT OF LAND REPRESENTED ON THIS PLAT AND HAS CONSENTED TO THE PREPARATION AND RECORDATION OF THIS PLAT AND THAT THE SAME IS EXECUTED IN COMPLIANCE WITH AND SUBJECT TO THE PROVISIONS OF N.R.S. CHAPTERS 278; AND HEREBY GRANTS TO ALL PUBLIC UTILITIES, TRUCKEE MEADOWS WATER AUTHORITY, CHARTER COMMUNICATIONS, AND WASHOE COUNTY, PERMANENT EASEMENTS AS SHOWN ON THIS PLAT FOR THE CONSTRUCTION AND MAINTENANCE OF DRAINAGE, POTABLE WATER, AND UTILITIES, TOGETHER WITH THE RIGHT OF ACCESS THERETO FOREVER. THE OWNERS AND THEIR ASSIGNS AGREE TO THE USE OF RESIDENTIAL WATER

JACKPOT TRUST U/D/T DATED AUGUST 29, 2006

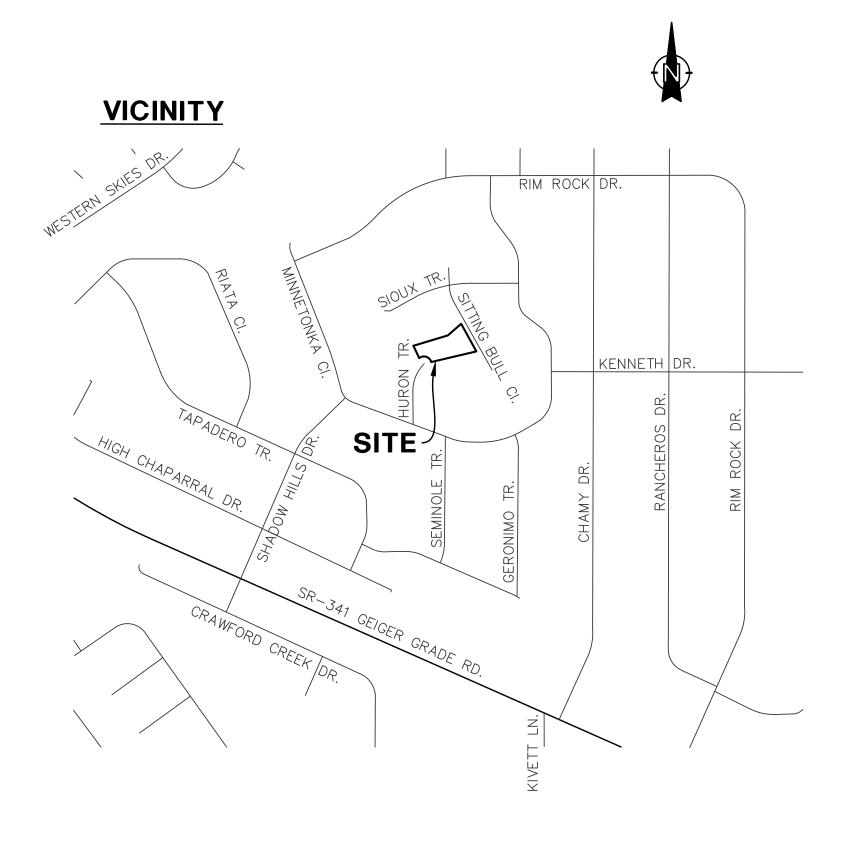
| DAVID DOW, TRUSTEE                                                                                                     | DATE                                                                                 |
|------------------------------------------------------------------------------------------------------------------------|--------------------------------------------------------------------------------------|
|                                                                                                                        |                                                                                      |
| STATE OF                                                                                                               |                                                                                      |
| STATE OF S.S. COUNTY OF                                                                                                |                                                                                      |
|                                                                                                                        | , DAVID DOW, TRUSTEE OF JACKPOT TRUST U/E                                            |
| DATED AUGUST 29, 2006, DID PERSONALLY A                                                                                | PPEAR BEFORE ME AND UPON OATH DID DEPOS<br>ENT. IN WITNESS WHEREOF I HEREUNTO SET MY |
| AND AFFIX MY OFFICIAL SEAL ON THE DATE A                                                                               | AND YEAR FIRST ABOVE WRITTEN.                                                        |
|                                                                                                                        |                                                                                      |
| NOTARY PUBLIC MY COMMISSION EXPIRES:                                                                                   |                                                                                      |
| MIT COMMISSION EXTINES.                                                                                                |                                                                                      |
|                                                                                                                        |                                                                                      |
|                                                                                                                        |                                                                                      |
| TITLE COMPANY CERTI                                                                                                    | FICATE                                                                               |
| THE UNDERSIGNED HEREBY CERTIFIES THAT THE THAT JACKPOT TRUST U/D/T DATED AUGUST                                        |                                                                                      |
| INTEREST IN THE LANDS DELINEATED HEREON, OWNERS OF RECORD OF SAID LAND, THAT NO                                        | AND THAT THEY ARE THE ONLY                                                           |
| INTEREST IN THE LANDS AND THAT THERE AR<br>THE OWNERS FOR DELINQUENT STATE, COUNTY                                     | E NO LIENS OF RECORD AGAINST                                                         |
| TAXES OR SPECIAL ASSESSMENTS, EXCEPT TH                                                                                | É FOLLOWING DOCUMENTS:                                                               |
| NONE.                                                                                                                  |                                                                                      |
| FIRST CENTENNIAL TITLE COMPANY                                                                                         | <br>DATE                                                                             |
| OF NEVADA                                                                                                              |                                                                                      |
| NAME                                                                                                                   |                                                                                      |
| ITS                                                                                                                    |                                                                                      |
|                                                                                                                        |                                                                                      |
|                                                                                                                        |                                                                                      |
|                                                                                                                        |                                                                                      |
| TAX CERTIFICATE                                                                                                        |                                                                                      |
| THE UNDERSIGNED HEREBY CERTIFIES THAT ALFOR THE FISCAL YEAR HAVE BEEN PAID AND                                         |                                                                                      |
| DEFERRED PROPERTY TAXES FOR THE CONVER AGRICULTURAL USE HAS BEEN PAID PURSUAN                                          | RSION OF THE PROPERTY FROM                                                           |
| APN 016-592-28                                                                                                         |                                                                                      |
| T                                                                                                                      |                                                                                      |
| TAMMI DAVIS<br>WASHOE COUNTY TREASURER                                                                                 |                                                                                      |
|                                                                                                                        |                                                                                      |
| BY DEPUTY                                                                                                              | DATE                                                                                 |
| NAME                                                                                                                   |                                                                                      |
| DEPUTY TREASURER                                                                                                       |                                                                                      |
|                                                                                                                        |                                                                                      |
|                                                                                                                        |                                                                                      |
| DISTRICT BOARD OF H                                                                                                    | IEALTH CERTIFICATE                                                                   |
| THIS MAP IS APPROVED BY THE WASHOE COL                                                                                 |                                                                                      |
| THIS APPROVAL CONCERNS SEWAGE DISPOSAL AND WATER SUPPLY FACILITIES. THIS MAP HA APPLICABLE REQUIREMENTS AND PROVISIONS | AS BEEN FOUND TO MEET ALL                                                            |
| SERVICES DIVISION OF THE WASHOE COUNTY                                                                                 |                                                                                      |
|                                                                                                                        |                                                                                      |
| FOR THE DISTRICT BOARD OF HEALTH                                                                                       | DATE                                                                                 |
| NAME                                                                                                                   |                                                                                      |
| 1 AVAINTE                                                                                                              |                                                                                      |
| ITS                                                                                                                    |                                                                                      |
|                                                                                                                        |                                                                                      |

PARCEL MAP FOR

JACKPOT TRUST

A DIVISION OF LOT 4A SHOWN ON RECORD
OF SURVEY / BLA 6158

SECTION 27, T.18 N. - R.20 E., M.D.B.&M.
WASHOE COUNTY, NEVADA
JULY, 2021



# GOVERNING AGENCY CERTIFICATE


THE UNDERSIGNED CERTIFIES THAT THIS MAP HAS BEEN REVIEWED AND APPROVED BY WASHOE COUNTY.

| NAME | DATE |
|------|------|
|      |      |
| ITS  |      |

# SURVEYOR'S CERTIFICATE

I, JAMES R. BEDARD, A PROFESSIONAL LAND SURVEYOR REGISTERED IN THE STATE OF NEVADA, CERTIFY THAT:

- 1. THIS PLAT REPRESENTS THE RESULTS OF A SURVEY CONDUCTED UNDER MY SUPERVISION AT THE INSTANCE OF DAVID DOW.
- 2. THE LAND SURVEYED LIES WITHIN THE NORTHEAST 1/4 OF SECTION 27, TOWNSHIP 18 NORTH, RANGE 20 EAST, MOUNT DIABLO BASE AND MERIDIAN, WASHOE COUNTY, NEVADA, AND THE SURVEY WAS COMPLETED ON JULY 6, 2021.
- 3. THIS PLAT COMPLIES WITH APPLICABLE STATUTES OF THIS STATE AND ANY LOCAL ORDINANCES IN EFFECT ON THE DATE THAT THE GOVERNING BODY GAVE ITS FINAL APPROVAL.
- 4. THE MONUMENTS DEPICTED ON THE PLAT ARE OF THE CHARACTER SHOWN, OCCUPY THE POSITIONS INDICATED AND ARE OF SUFFICIENT DURABILITY.



# **UTILITY COMPANIES' CERTIFICATE**

THE UTILITY EASEMENTS SHOWN ON THIS PLAT HAVE BEEN CHECKED, ACCEPTED, AND APPROVED BY THE UNDERSIGNED CABLE TV, UTILITY COMPANIES, AND TRUCKEE MEADOWS WATER AUTHORITY.

| BY: SIERRA PACIFIC POWER COMPANY D/B/A NV ENERGY    | DATE |
|-----------------------------------------------------|------|
| BY: NEVADA BELL TELEPHONE COMPANY D/B/A AT&T NEVADA | DATE |
| BY: CHARTER COMMUNICATIONS                          | DATE |
| BY: TRUCKEE MEADOWS WATER AUTHORITY                 | DATE |
| BY: WASHOE COUNTY COMMUNITY SERVICES DEPARTMENT     | DATE |

# WATER & SEWER RESOURCE REQUIREMENTS

THE PROJECT / DEVELOPMENT DEPICTED ON THIS MAP IS IN CONFORMANCE WITH THE PROVISIONS OF ARTICLE 422 OF WASHOE COUNTY CHAPTER 110 (DEVELOPMENT CODE).

| WASHOE COUNTY COMMUNITY SERVICES DEPARTMENT | DATE |
|---------------------------------------------|------|

# DIRECTOR OF PLANNING AND BUILDING CERTIFICATE

THE FINAL PARCEL MAP CASE NO. \_\_\_\_\_\_ MEETS ALL APPLICABLE STATUTES, ORDINANCES AND CODE PROVISIONS; IS IN SUBSTANTIAL CONFORMANCE WITH THE TENTATIVE MAP AND ITS CONDITIONS, WHICH ARE INCORPORATED HEREIN BY THIS REFERENCE, AND THOSE CONDITIONS HAVE BEEN SATISFIED FOR RECORDATION OF THIS MAP.

THIS FINAL PARCEL MAP IS APPROVED AND ACCEPTED THIS \_\_\_\_\_\_ DAY OF \_\_\_\_\_, 20\_\_\_, BY THE DIRECTOR OF PLANNING AND BUILDING OF WASHOE COUNTY, NEVADA, IN ACCORDANCE WITH THE NEVADA REVISED STATUTES 278.471 THROUGH 278.4725.

|                                            | _    |  |
|--------------------------------------------|------|--|
| MOJRA HAUENSTEIN                           | DATE |  |
| DIRECTOR OF PLANNING AND BUILDING DIVISION |      |  |

# **COUNTY RECORDER'S CERTIFICATE**

| LE NO, FILED FOR                      | R RECORD AT THE REQUEST OF   |
|---------------------------------------|------------------------------|
| APCA SURVEYS, INC. ON THIS DAY OF .   | , 2021 AT                    |
| MINUTES PAST O'CLOCKM., OFFICIA       | AL RECORDS OF WASHOE COUNTY, |
| EVADA.                                |                              |
| EE:                                   |                              |
| ALIE M. WORK<br>ASHOE COUNTY RECORDER | BY DEPUTY                    |
|                                       | NAME DEPUTY RECORDER         |

SEC SURVEYS IN C. 580 MOUNT ROSE STREET

RENO, NV 89509

(775) 432-2067

PARCEL MAP FOR

JACKPOT TRUST

A DIVISION OF LOT 4A SHOWN ON RECORD
OF SURVEY / BLA 6158

SECTION 27, T.18 N. - R.20 E., M.D.B.&M.
WASHOE COUNTY, NEVADA
JULY, 2021

SHEET 1 OF 2

