TENTATIVE MAP SUBMITTAL

for

Spanish Springs Self Storage LLC APN: 534-571-02

June 8, 2022

Prepared For:
Spanish Springs Self Storage, LLC
270 S Main St. Ste 103
Bountiful, UT 84010



Community Services Department Planning and Building

TENTATIVE PARCEL MAP

(see page 6)

PARCEL MAP WAIVER (see page 11)

APPLICATION



Community Services Department Planning and Building 1001 E. Ninth St., Bldg. A Reno, NV 89512-2845

Telephone: 775.328.6100

Tentative Parcel Map

Washoe County Code (WCC) Chapter 110, Article 606, Tentative Parcel Map, prescribes the requirements for and waiver of, parcel maps. A parcel map shall be required for all subdivisions, merger, and re-subdivision of existing lots, and common-interest communities consisting of four (4) or fewer units. The Parcel Map Review Committee shall approve, conditionally approve, or deny the tentative parcel map within sixty (60) days of the date that the application is determined to be complete. See WCC 110.606, for further information.

Development Application Submittal Requirements

This sheet must accompany the original application and be signed by the Professional Land Surveyor.

- Fees: See Master Fee Schedule. Bring payment with your application to Community Services
 Department (CSD). Make check payable to Washoe County. There may also be a fee due to the
 Engineering Department for Technical Plan Check.
- 2. **Development Application:** A completed Washoe County Development Application form.
- Owner Affidavit: The Owner Affidavit must be signed and notarized by all owners of the property subject to the application request.
- 4. **Proof of Property Tax Payment:** The applicant must provide a written statement from the Washoe County Treasurer's Office indicating all property taxes for the current quarter of the fiscal year on the land have been paid.
- 5. Application Materials: The completed Tentative Parcel Map Application materials.
- 6. **Title Report:** A preliminary title report, with an effective date of no more than one hundred twenty (120) days of the submittal date, by a title company which provides the following information:
 - · Name and address of property owners.
 - · Legal description of property.

7.

- Description of all easements and/or deed restrictions.
- Description of all liens against property.
- Any covenants, conditions and restrictions (CC&Rs) that apply.

Submit Title Report with "Original Packet" only. You may be requested to provide additional copies, but do not include Title Report in other copies of the packet.

	pment Plan Specifications: (If the requirement is "Not Applicable," please check the boxing the requirement.)
a.	Map to be drawn using engineering scales (e.g. scale 1" = 100', 1" = 200', or 1" = 500' unless a prior approval is granted by the County Surveyor) showing all streets and ingress/egress to the property and must meet NRS standards as specified in NRS 278.466.
b.	Property boundary lines, distances and bearings.
C.	Contours at five (5) foot intervals or two (2) foot intervals where, in the opinion of the County Engineer, topography is a major factor in the development.
d.	The cross sections of all right-of-ways, streets, alleys or private access ways within the proposed development, proposed name and approximate grade of each, and approximate radius of all curves and diameter of each cul-de-sac.
e.	The width and approximate location of all existing or proposed easements, whether public or private, for roads, drainage, sewers, irrigation, or public utility purposes.
f.	If any portion of the land within the boundary of the development is subject to inundation or storm water overflow, as shown on the adopted Federal Emergency Management Agency's Flood Boundary and Floodway Maps, that fact and the land so affected shall be clearly

			of each water course within the boundaries of the development.
		g.	The location and outline to scale of each existing building or structure that is not to be moved in the development.
		h.	Existing roads, trails or rights-of-way within the development shall be designated on the map.
		i.	Vicinity map showing the proposed development in relation to the surrounding area.
		j.	Date, north arrow, scale, and number of each sheet in relation to the total number of sheets.
		k.	Location of snow storage areas sufficient to handle snow removed from public and private streets, if applicable.
	٥	1.	All known areas of potential hazard including, but not limited to, earth slide areas, avalanche areas or otherwise hazardous slopes, shall be clearly designated on the map. Additionally, active fault lines (post-Holocene) shall be delineated on the map.
8.	pac		Names: A completed "Request to Reserve New Street Name(s)" form (included in application . Please print all street names on the Tentative Map. Note whether they are existing or ed.
9.	Eac The on place poor	ch pa ese i the a n, de ket(s: Four (4) packets and a flash drive – any digital documents need to have a resolution of 300 ne (1) packet must be labeled "Original" and contain a signed and notarized Owner Affidavit, acket shall include an 8.5" x 11" reduction of any large format sheets included in the application, materials must be readable. Labeling on these reproductions should be no smaller than 8 point 3½ x 11" display. Each packet shall include: one (1) 8.5" x 11" reduction of any applicable site evelopment plan, and/or application map. Large format sheets should be included in a slide s). Any specialized reports identified above shall be included as attachments or appendices annotated as such.
Not	es:		 (i) Application and map submittals must comply with all specific criteria as established in the Washoe County Development Code and/or the Nevada Revised Statutes.

shown on the map by a prominent note on each sheet, as well as width and direction of flow

I hereby certify, to the best of my knowledge,, all information contained in this application is correct and meets all Washoe County Development Code requirements.

is deemed complete by the Director of Planning and Building. (iii) All oversized maps and plans must be folded to a 9" x 12" size.

(ii) Based on the specific nature of the development request, Washoe County reserves the right to specify additional submittal packets, additional information and/or specialized studies to clarify the potential impacts and potential conditions of development to minimize or mitigate impacts resulting from the project. No application shall be processed until the information necessary to review and evaluate the proposed project

Professional Land Surveyor

Washoe County Development Application

Your entire application is a public record. If you have a concern about releasing personal information, please contact Planning and Building staff at 775.328.6100.

Project Information	S	Staff Assigned Case No.:			
Project Name: Spanish	Springs S	Self Storage Parcel Map			
Duciost	el map creating 4	parcels within APN 534-57			
Project Address: 0 Campo Rico	Lane, Washoe County	/ 89441			
Project Area (acres or square fee					
Project Location (with point of re	ference to major cross	streets AND area locator):			
Northeast corner of Sta	te Route 445 P	yramid Highway and Ca	lle De La Plata		
Assessor's Parcel No.(s):	Parcel Acreage:	Assessor's Parcel No.(s):	Parcel Acreage:		
534-571-02	11.31				
	e County approval 8, WTPM19-001	s associated with this applicat	ion:		
Applicant Info	ormation (attach	additional sheets if necess	ary)		
Property Owner:		Professional Consultant:			
Name: Morrison Living Trust, Brian F	P. et al (AND OTHERS)	Name: Axion Engineering - Ryan T. Sims, PE			
Address: c/o Capella Mortgage, 37	65 E Sunset Rd. Ste. 9	Address: 683 Edison Way			
_as Vegas, NV	Zip: 89120	Reno, NV	Zip: 89502		
Phone:	Fax:	Phone:	Fax:		
Email:		Email: ryan@axionengineering.r	net		
Cell:	Other:	Cell: 775.771.7983	Other:		
Contact Person:		Contact Person: Ryan Sims			
Applicant/Developer:		Other Persons to be Contacted:			
Name: Spanish Springs Self Stor	rage LLC	Name: Mapca Surveys			
Address: 270 South Main Street	#103	Address: 580 Mount Rose St			
Bountiful UT	Zip: 84010	Reno NV	Zip: 89509		
Phone: 801.349.5995	Fax:	Phone: 775.432.2067	Fax:		
Email: jareddoxey@gmail.com		Email: carey@mapcasurveys.co	m		
Cell:	Other:	Cell: Other:			
Contact Person:Jared Doxey		Contact Person: Bill Carey			
	For Office	Use Only			
Date Received:	Initial:	Planning Area:			
County Commission District:		Master Plan Designation(s):			
CAB(s):		Regulatory Zoning(s):			

Property Owner Affidavit

Applicant Name: Morrison Living Trust, Brian P. et al (AND OTHERS)

The receipt of this application at the time of submittal does not guarantee the application complies with all requirements of the Washoe County Development Code, the Washoe County Master Plan or the applicable area plan, the applicable regulatory zoning, or that the application is deemed complete and will be processed.
STATE OF NEVADA)
STATE OF NEVADA CLARK COUNTY OF WASHOE O O O O O O O O O O O O
1. Matthew Dale President of Capella Mortgage
being duly sworn, depose and say that I am the owner* of the property or properties involved in this application as listed below and that the foregoing statements and answers herein contained and the information herewith submitted are in all respects complete, true, and correct to the best of my knowledge and belief. I understand that no assurance or guarantee can be given by members of Planning and Building.
(A separate Affidavit must be provided by each property owner named in the title report.)
Assessor Parcel Number(s): 534-571-02
Printed Name Matthew Dale President Signed Mall All, President
Address 3765 E Sunset Rd Ste BZ
Subscribed and sworn to before me this
10 day of MX1, 2012 (Notary Stamp)
Notary Public - State of Navada
My commission expires: 67 31 2022 County of Clark APPT. NO. 09-10983-1
*Owner refers to the following: (Please mark appropriate box.)
☐ Owner
☐ Corporate Officer/Partner (Provide copy of record document indicating authority to sign.)
☐ Power of Attorney (Provide copy of Power of Attorney.)
 Owner Agent (Provide notarized letter from property owner giving legal authority to agent.)
☐ Property Agent (Provide copy of record document indicating authority to sign.)
☐ Letter from Government Agency with Stewardship

Tentative Parcel Map Application Supplemental Information

(All required information may be separately attached)

1. What is the location (address or distance and direction from nearest intersection)?

Northeast Corner of State Route 445 Pyramid Highway and Calle De La Plata

a. Please list the following:

APN of Parcel	Land Use Designation	Existing Acres
534-571-02	140	11.31

2. Please describe the existing conditions, structures, and uses located at the site:

Property is currently undeveloped and undisturbed except portions along west and south boundaries where roadways and utilities have been previously constructed.

3. What are the proposed lot standards?

	Parcel 1	Parcel 2	Parcel 3	Parcel 4
Proposed Minimum Lot Area	1.85 Ac.	1.33 Ac.	1.56 Ac.	5.37 Ac.
Proposed Minimum Lot Width	231'	204'	194'	237'

4. For parcel with split zoning what is the acreage/square footage of each zoning in the new parcels?

	Parcel 1	Parcel 2	Parcel 3	Parcel 4
Proposed Zoning Area	Commercial	Commercial	Commercial	Commercial/Open Space
Proposed Zoning Area	1.85 Ac (80,586 SF)	1.33 Ac (56,628 SF)	1.56 Ac (67,954 SF)	4.58AC(199,505SF)/0.79AC(34,487SF

5. Was the parcel or lot that is proposed for division created (recorded) within the last 5 years? (If yes, public review of the parcel map will be required. See Planning and Building staff for additional materials that are required to be submitted.)

☐ Yes	■ No	

6. Utilities:

a. Sew	er Service	Washoe County Utilities
b. Elect	trical Service/Generator	NV Energy
c. Wate	er Service	Truckee Meadows Water Authority

- 7. Please describe the source of the water facilities necessary to serve the proposed tentative parcel map:
 - a. Water System Type:

Individual wells		
Private water	Provider:	
Public water	Provider:	Truckee Meadows Water Authority (Ref. Appendix A)

	b.	Available:										
			Now			1-3 yea	ars	☐ 3-5 year	s	☐ 5+ years		
	c.	Wash	oe Cour	nty Cap	ital Impr	ovement	ts Program	project?				
			Yes					No	· · · · · · · · · · · · · · · · · · ·			
8.	Wh	at sew	er servi	ces are	necessa	arv to ac	commodate	the proposed	tentative	parcel map?		
	a.		ge Syste			,				,		
		☐ Individual septic										
			Public s		Provi	der:	Washoe C	ounty Utilities				
	b.	Availa	ble:		,							
			Vow			1-3 yea	ırs	☐ 3-5 year	s	☐ 5+ years		
	C.	Wash	ne Cour	ntv Can	ital Impre	ovement	s Program	nroiect?				
	0.		Yes				o i rogram					
			165		****			No				
	Plea requ	ase induired:	dicate t	he typ	e and q	uantity	of water r	ghts you have	e availabl	en creating new parcels. e should dedication be		
	\vdash	Permit			TBD, Ref. T	MWA Disco	overy (APPX A)	acre-feet per				
		Certific	e Claim	. #				acre-feet per acre-feet per				
				1 #								
d. Other, # acre-feet per year												
	 Title of those rights (as filed with the State Engineer in the Division of Water Resources of Department of Conservation and Natural Resources): 								Water Resources of the			
								_				
10.	des	cribe th	ne impa	ct the	oroposal	will hav		etlands. Impa		ry delineation map and wetlands may require a		
		Yes	Ø	No	If yes, i	nclude a	separate	set of attachme	ents and m	naps.		
 Does property contain slopes or hillsides in excess of 15 percent and/or significant yes, and this is the second parcel map dividing this property, Article 424, Hillside Deve Washoe County Development Code will apply.) 												
		Yes	v	No	If yes, i	nclude a	separate	set of attachme	ents and m	naps.		

12.	Does property contain geologic hazards such as active faults; hillside or mountainous areas; is it subject to avalanches, landslides, or flash floods; is it near a water body, stream, Significant Hydrologic Resource as defined in Article 418, or riparian area such as the Truckee River, and/or an area of groundwater recharge									
		Yes		No	If yes, include a separate set of attachments and maps.					
13.	Cour	Does the tentative parcel map involve common open space as defined in Article 408 of the Washoe County Development Code? (If so, please identify all proposed non-residential uses and all the open space parcels.)?								
		Yes	Ø	No	If yes, include a separate set of attachments and maps.					
14.	•				osed, will the community be gated? If so, is a public trail system easement division?					
	No.	Public F	Roady	way is _l	proposed					
15.					policies of the adopted area plan in which the project is located that require policies and how does the project comply.					
		Yes	Ø	No	If yes, include a separate set of attachments and maps.					
16.					area plan modifiers in the Development Code in which the project is located If so, which modifiers and how does the project comply?					
	Project complies with Spanish Springs Area Plan									
 Is the project subject to Article 418, Significant Hydrologic Resources? If yes, please at Review Considerations within Section 110.418.30 in a separate attachment. 										
		Yes		No	If yes, include a separate set of attachments and maps.					
(1) buil	Distu Iding	ırbed aı s and l	rea e lands	xceedi scaping	Grading ing additional questions if the project anticipates grading that involves: ng twenty-five thousand (25,000) square feet not covered by streets, g; (2) More than one thousand (1,000) cubic yards of earth to be					
					I in a special flood hazard area; (3) More than five thousand (5,000) imported and placed as fill; (4) More than one thousand (1,000) cubic					
	-				ether or not the earth will be exported from the property; or (5) If a					
					re will be established over four and one-half (4.5) feet high. If your					
					e above criteria, you shall either provide a preliminary grading and review OR if these criteria are exceeded with the final construction					
dra	wing	s and no	ot dis	closed	at the Tentative Parcel Map Application, you shall be required to apply					
tor	a spe	ecial use	e per	mit for	grading and you will be delayed up to three months, if approved.					
18.	How	many cı	ubic y	ards of	material are you proposing to excavate on site?					
	+/	- 2,0	000	Cu	bic Yards					

19.	How many cubic yards of material are you exporting or importing? If exporting of material is anticipated, where will the material be sent? If the disposal site is within unincorporated Washoe County, what measures will be taken for erosion control and revegetation at the site? If none, how are you balancing the work on-site?
	No import or export is anticipated, site is to utilize utility spoils
20.	Can the disturbed area be seen from off-site? If yes, from which directions, and which properties or roadways? What measures will be taken to mitigate their impacts?
	The proposed project can be seen from all directions including Calle De La Plata and Pyramid Highway. Mitigation will consist of berming, landscaping, and screening required by the Spanish Springs Area Plan.
21.	What is the slope (Horizontal/Vertical) of the cut and fill areas proposed to be? What methods will be used to prevent erosion until the revegetation is established?
	Maximum Slopes are 3:1. Slopes are to be hydroseeded for vegitation and watered as necessary during development.
22.	Are you planning any berms and, if so, how tall is the berm at its highest? How will it be stabilized and/or revegetated?
	A 3'-6' landscape berm will be utilized on the western boundary, this berm will be permanently landscaped.

No retaining walls are proposed.

manufactured block)? How will the visual impacts be mitigated?

24. Will the grading proposed require removal of any trees? If so, what species, how many, and of what size?

23. Are retaining walls going to be required? If so, how high will the walls be, will there be multiple walls with intervening terracing, and what is the wall construction (i.e. rockery, concrete, timber,

No.

25. What type of revegetation seed mix are you planning to use and how many pounds per acre do you intend to broadcast? Will you use mulch and, if so, what type?

Standard revegetation seed mix will be used if development halts, it is expected that all disturbed areas will be landscaped or paved with the development.

How are you providing temporary irrigation to the disturbed area? The proposed project will utilize TMWA infrastructure for temporary irrigation and			
construction wa	ater.		
Have you reviewed	I the revegetation plan with the Washoe Storey Conservation District? If yes, have		
No.			
110.			
Surveyor:			
Surveyor:	Guillermo E. Carey, PLS		
	Guillermo E. Carey, PLS 580 Mount Rose St		
Name			
Name Address	580 Mount Rose St		
Name Address Phone	580 Mount Rose St 775.432.2067		
Name Address Phone Cell	580 Mount Rose St		

APPENDIX A

Truckee Meadows Water Authority Water Facilities Discovery





March 27, 2017

Mr. Don Reese 450 NORTH ARLINGTON #1009 450 North Arlington #1009 Reno, NV. 89503

RE: Discovery: Calle De La Plata _DISC (Pyramid/La Plata Center)

TMWA PLL#: 17-5360 APN 534-570-02

Dear Mr. Reese,

Pursuant to your request, Truckee Meadows Water Authority (TMWA) has completed its Discovery for the above referenced project, also referred to as *Calle De La Plata _DISC (Pyramid/La Plata Center)*, *PLL#: 17-5360* for the APN 534-570-02.

Enclosed please find two internal memoranda from TMWA's Engineering and Water Rights Departments detailing their findings. Should you have any questions after reviewing the enclosures, please feel free to contact me at (775) 834-8012 or my email at kmeyer@tmwa.com.

Thank you for the opportunity to serve your discovery and future project development needs.

Sincerely,

Karen Meyer

Karen L. Meyer New Business Project Coordinator

Enclosures



March 27, 2017

To:

Karen Meyer

Thru:

Scott Estes 59%

From:

Holly Flores

RE:

Pyramid/La Plata Center Discovery

Purpose:

Conduct a high-level engineering analysis to determine the least cost major offsite TMWA water facility requirements and preliminary cost estimate necessary to provide water service to the proposed project.

Preliminary Water Facility Requirements and Cost Estimates:

The estimated cost for water facility charges and major offsite facility requirements associated with this project is approximately \$673,312. These costs are summarized in the table below.

Table 1: Estimated Major Water Facility Costs

Facility Description	Quantity	Unit	Unit Cost	Total Cost	Comments
8-inch Main Extension	660	feet	\$120	\$79,200	Clayton Place to W. Calle De La Plata
10-inch Main Extension	1,600	feet	\$200	\$320,000	Calle De La Plata only
Pyramid Way Jack & Bore	300	feet	\$300	\$90,000	10-inch diameter minimum
Area 12 Facility Charge	18.5	per gpm	\$5,789	\$107,097	Rate Schedule WSF
Supply and Treatment Facility Charge	18.5	per gpm	\$4,163	\$77,016	Rate Schedule WSF
Estimated Cost \$				\$673,312	2017 planning level estimate only

Discussion:

Location:

The proposed commercial development is located on the northeast corner of Pyramid Way and Calle De La Plata in Washoe County, Nevada on APN 534-571-02. The project consists of 11.31 acres of mixed commercial development per the attached site plan provided by the applicant. The parcel is outside TMWA's retail water service territory and will require annexation prior to service.

Estimated Project Demands:

Preliminary demand calculations were based on the water rights calculations by TMWA plus an estimated extra 20% for potable irrigation. The estimated maximum day demand is 18.5 gpm. Fire requirements were unknown at this writing and were therefore estimated at 2,000 gpm for two hours for commercial development.

Pyramid/La Plata Center Discovery March 27, 2017 Page 2 of 3

Points of Connection:

Connections will be required at Clayton Place and W. Calle De La Plata. It appears an easement already exists from the end of Clayton Place to W. Calle De La Plata. A jack and bore across Pyramid Way is also anticipated to extend water service to this parcel. Larger fire requirements than anticipated in this analysis will likely require construction of other connections to existing water facilities to the north or west.

Offsite Facility Requirements:

Offsite water main extensions will be required to serve this project since no water facilities exist in the immediate area as can be seen on the attached distribution system exhibit. The conceptual water facility plan presented herein extends the existing Isidor Regulated Zone water mains to serve this parcel via W. Calle De La Plata and Clayton Place water main extensions.

Distribution System Dead Ends:

Dead ends must be eliminated and a looped water system designed, to the extent possible, per NAC 445A regulations (ref. NAC445A.6712). TMWA anticipates other projects in the area will eventually loop the water system proposed herein. However, the health authority may require changes to the enclosed water facility plan that may in turn affect the included cost estimates.

Assumptions:

- 1. This preliminary study was based on information provided by Odyssey Engineering in late January 2017. The project site plan is attached for reference.
- 2. Per TMWA standards, all services in regulated zones will require individual pressure reducing valves. Per the Uniform Plumbing Code, individual pressure reducing valves are recommended within the project where water pressures exceed 80 psi.
- 3. The estimated maximum day demand for the project is approximately 18.5 gpm including an estimated irrigation demand. Actual demands will be determined at the time of service.
- 4. TMWA plans to reevaluate and possibly revise the maximum day demand calculations for all usage types within the next twelve months as part of the Water Facility Plan Update.
- 5. The maximum fire flow requirement is assumed to be 2,000 gpm for two hours for the commercial development. The actual fire flow requirements will be set by the governing fire agency.
- 6. Facility requirements were based on the estimated maximum day demand and fire flow requirements. Changes in demand or required fire flow rates will affect the facility requirements and in turn the cost estimates included herein.
- 7. All cost estimates are for major offsite facilities only, are preliminary and subject to change. Actual costs will be determined at the time of application for service.
- 8. This estimate does not include the cost of onsite facilities including water mains, water rights for the project, nor contribution to the water meter retrofit fund.
- 9. The ultimate water facility plan proposed by the Truckee Meadows Water Authority must be reviewed for compliance with state and local codes and regulations and approved by the local health authority prior to service.
- 10. Dead ends must be eliminated and a looped water system designed, to the extent possible, per NAC 445A regulations. The health authority may require changes to the enclosed water facility plan that may in turn affect the included cost estimates.

Pyramid/La Plata Center Discovery March 27, 2017 Page 3 of 3

Conclusion:

The Truckee Meadows Water Authority is agreeable to supplying water service to the project, subject to the applicant satisfying certain conditions precedent, including, without limitation, annexation to the TMWA retail service territory, the dedication of water resources, approval of the water supply plan by the local health authority, the execution of a Water Service Agreement, payment of fees, and the construction and dedication of infrastructure in accordance with our rules and tariffs.

Review of conceptual site plans by the Truckee Meadows Water Authority does not constitute an application for service, nor implies a commitment by the Truckee Meadows Water Authority for planning, design or construction of the water facilities necessary for service. The extent of required offsite and onsite water infrastructure improvements will be determined by the Truckee Meadows Water Authority upon receiving a specific development proposal or complete application for service and upon review and approval of a water facilities plan by the local health authority. Because the NAC 445A water system regulations are subject to interpretation, the Truckee Meadows Water Authority cannot guarantee that a subsequent water facility plan will be approved by the health authority or that a timely review and approval of the project will be made. The applicant should carefully consider the financial risk associated with committing resources to their project prior to receiving all required approvals. After submittal of a complete application for service, the required facilities, the cost of these facilities, which could be significant, and associated fees will be estimated and will be included as part of the Water Service Agreement necessary for the project. All fees must be paid to the Truckee Meadows Water Authority prior to water being delivered to the project.

Please call me at (775) 834-8026 if you have questions or need more information.

/hmf

cc: Frank Bidart, P.E., Odyssey Engineering Inc.

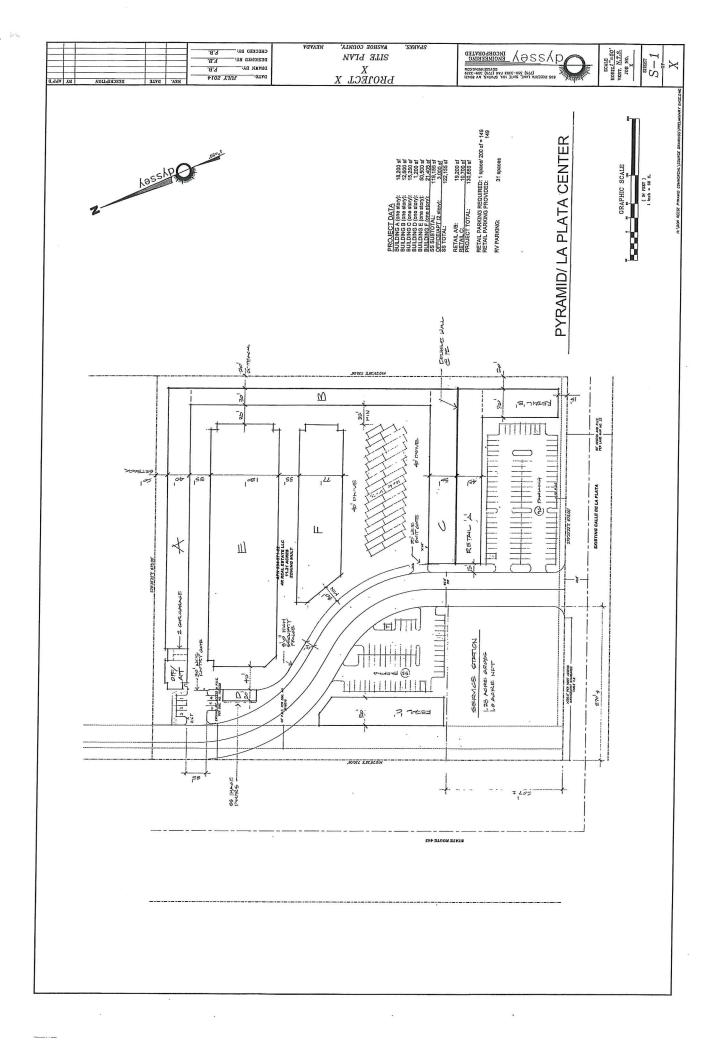
Don Reese, 4R Real Estate LLC

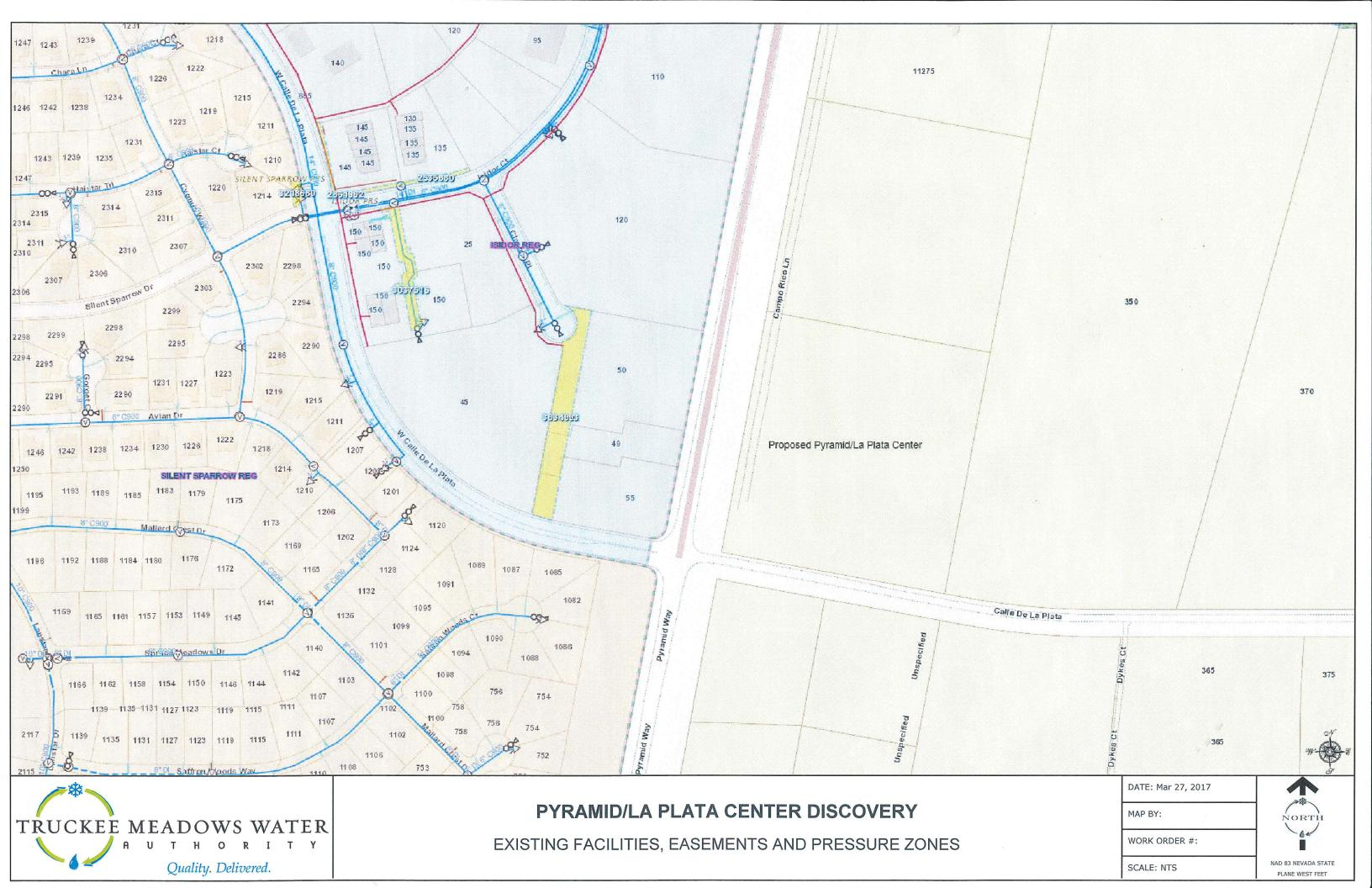
File 17-5360

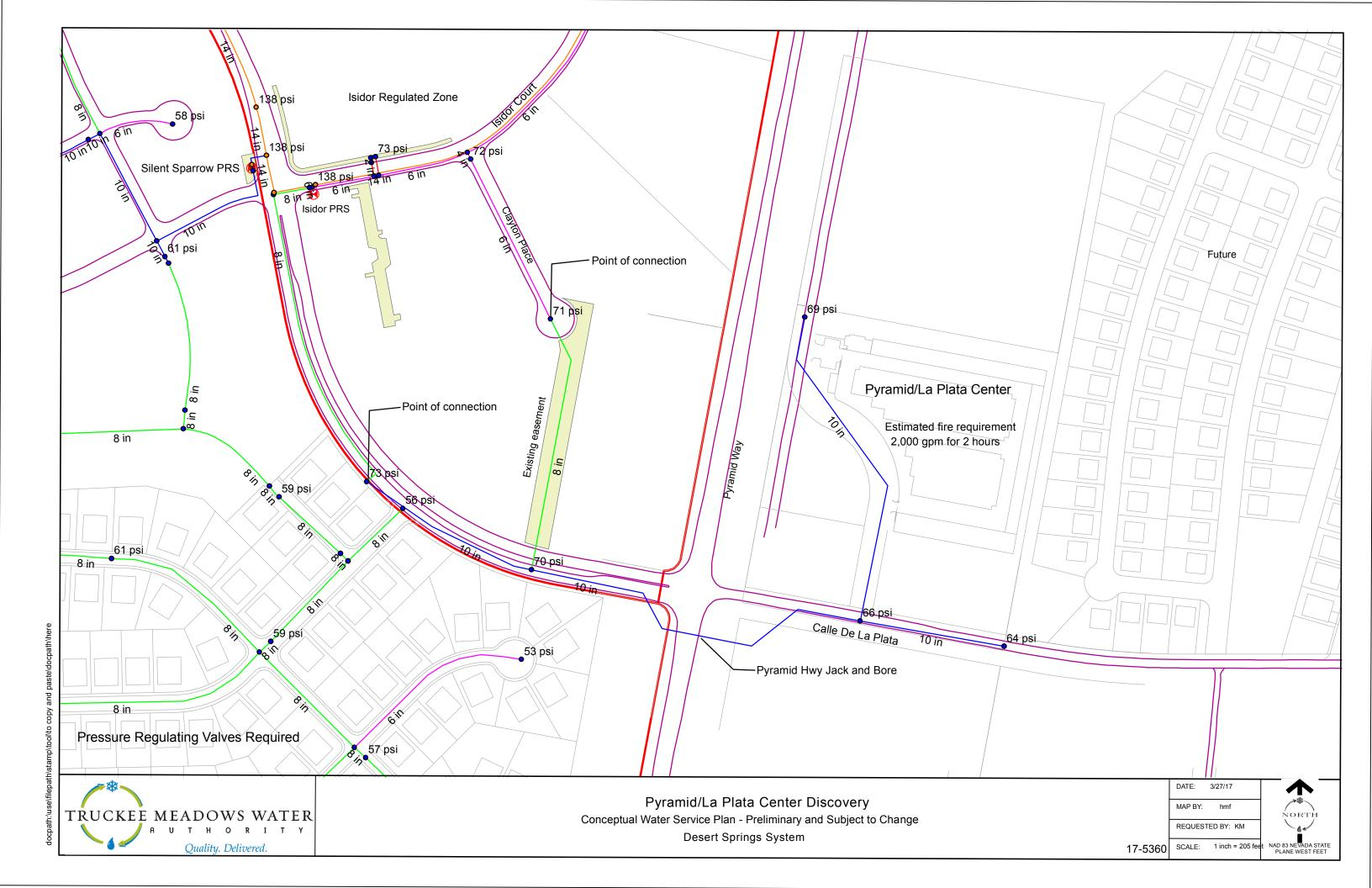
Attachments: Pyramid/La Plata Center Site Plan - provided by applicant

TMWA Distribution System Exhibit

Pyramid/La Plata Center 2017 Discovery Conceptual Water Service Plan







APPENDIX B

Tentative Parcel Map



OWNER'S CERTIFICATE

NOTARY PUBLIC

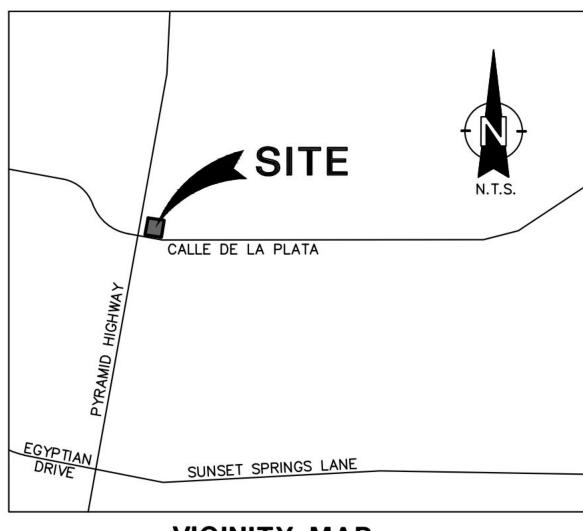
MY COMMISSION EXPIRES:

THIS IS TO CERTIFY THAT THE UNDERSIGNED, MORRISON LIVING TRUST, BRIAN P. et al (AND OTHERS) DATED MAY 10, 2022, IS THE OWNER OF THE TRACT OF LAND REPRESENTED ON THIS PLAT AND HAS CONSENTED TO THE PREPARATION AND RECORDATION OF THIS PLAT AND THAT THE SAME IS EXECUTED IN COMPLIANCE WITH AND SUBJECT TO THE PROVISIONS OF N.R.S. CHAPTERS 278; AND HEREBY GRANTS TO ALL PUBLIC UTILITIES, TRUCKEE MEADOWS WATER AUTHORITY, CHARTER COMMUNICATIONS, AND WASHOE COUNTY, PERMANENT EASEMENTS AS SHOWN ON THIS PLAT FOR THE CONSTRUCTION AND MAINTENANCE OF DRAINAGE, POTABLE WATER, AND UTILITIES, TOGETHER WITH THE RIGHT OF ACCESS THERETO FOREVER. THE OWNERS AND THEIR ASSIGNS AGREE TO THE USE OF RESIDENTIAL WATER METERS.

BRIAN P. MORRISON, TRUSTEE, BRIAN P. MORRISON REV. LVG. TR. DTD DEC. 15, 2010

BRIAN P. MORRISON, TRUST	DA DA	NTE
STATE OF		
COUNTY OF	S.S.	
LVG. TR. DTD DEC. 15, 201 THAT HE EXECUTED THE AB	,2022, BRIAN P. MORRISON, TRUE O, DID PERSONALLY APPEAR BEFORE ME AND UP OVE INSTRUMENT. IN WITNESS WHEREOF I HEREU E AND YEAR FIRST ABOVE WRITTEN.	PON OATH DID DEPOSE AND SAY
NOTARY PUBLIC MY COMMISSION EXPIRES:		
HERMANN A. LOHOURY		
HERMANN A. LOHOURY	DA	NTE
STATE OF		
COUNTY OF	S.S.	
AND UPON OATH DID DEPOS	,2022, HERMANN A. LOHOURY, D SE AND SAY THAT HE EXECUTED THE ABOVE INS ND AFFIX MY OFFICIAL SEAL ON THE DATE AND Y	TRUMENT. IN WITNESS WHEREOF I
NOTARY PUBLIC MY COMMISSION EXPIRES:		
PATRICIA HAAS, TRUSTEE OF	THE PATRICIA HAAS LIVING TRUST, DATED 09/0	1/2017
PATRICIA HAAS, TRUSTEE		
STATE OF		
COUNTY OF	S.S.	
TRUST, DATED SEPTEMBER SAY THAT HE EXECUTED TH	,2022, PATRICIA HAAS, TRUSTEE 1, 2017, DID PERSONALLY APPEAR BEFORE ME A E ABOVE INSTRUMENT. IN WITNESS WHEREOF I HI DATE AND YEAR FIRST ABOVE WRITTEN.	ND UPON OATH DID DEPOSE AND
NOTARY PUBLIC MY COMMISSION EXPIRES:		
DANNY J. HEUTON, TRUSTEE	OF THE HEUTON 2001 REVOCABLE TRUST, DATE	ED 11/13/2001
DANNY J. HEUTON, TRUSTEE	<u> </u>	
STATE OF		
COUNTY OF	S.S.	
REVOCABLE TRUST, DATED N DEPOSE AND SAY THAT HE	,2022, DANNY J. HEUTON, TRUST NOVEMBER 13, 2001, DID PERSONALLY APPEAR B EXECUTED THE ABOVE INSTRUMENT. IN WITNESS AL SEAL ON THE DATE AND YEAR FIRST ABOVE V	EFORE ME AND UPON OATH DID WHEREOF I HEREUNTO SET MY
NOTARY PUBLIC MY COMMISSION EXPIRES:		
ROBERT JEAN		
ROBERT JEAN		
STATE OF		
COUNTY OF	S.S.	
UPON OATH DID DEPOSE AN	,2022, ROBERT JEAN, DID PERSO ND SAY THAT HE EXECUTED THE ABOVE INSTRUME ND AFFIX MY OFFICIAL SEAL ON THE DATE AND Y	ENT. IN WITNESS WHEREOF I

PARCEL MAP FOR MISSION HILLS STORAGE SITUATE IN THE SE 1/4 OF SECTION 23, T.21 N. - R.20 E., M.D.B.&M. WASHOE COUNTY, NEVADA



VICINITY MAP

MOTOMI HASEGAWA			
MOTOMI HASEGAWA			
STATE OF	5.5		
AND UPON OATH DID DEP		THE ABOVE INSTRUMENT. IN	WITNESS WHEREOF I
NOTARY PUBLIC MY COMMISSION EXPIRES:			
MICHAEL S. WEST			
MICHAEL S. WEST			
STATE OF	<u>.</u> S.S. ⊒		
UPON OATH DID DEPOSE A	,2022, MICHAEL AND SAY THAT HE EXECUTED THE AND AFFIX MY OFFICIAL SEAL ON	ABOVE INSTRUMENT. IN WITN	ESS WHEREOF I
NOTARY PUBLIC MY COMMISSION EXPIRES:			
SOW FOONG ALICE CHEE			
SOW FOONG ALICE CHEE			
STATE OF	<u>.</u> S.S.		
COUNTY OF			
ME AND UPON OATH DID	,2022, SOW FO DEPOSE AND SAY THAT HE EXEC O AND AFFIX MY OFFICIAL SEAL C	UTED THE ABOVE INSTRUMENT.	. IN WITNESS WHEREO

NOTARY PUBLIC

MY COMMISSION EXPIRES:

KEN THARP AND KRISTEN THARP, JOINT TENANTS
KEN THARP
KEN THARP
STATE OF
COUNTY OF, S.S.
ON THIS DAY OF,2022, KEN THARP, DID PERSONALLY APPEAR BEFORE ME AND UPON OATH DID DEPOSE AND SAY THAT HE EXECUTED THE ABOVE INSTRUMENT. IN WITNESS WHEREOF I HEREUNTO SET MY HAND AND AFFIX MY OFFICIAL SEAL ON THE DATE AND YEAR FIRST ABOVE WRITTEN.
NOTARY PUBLIC MY COMMISSION EXPIRES:
KRISTEN THARP
KRISTEN THARP
STATE OF
COUNTY OF, S.S.
ON THIS DAY OF,2022, KRISTEN THARP, DID PERSONALLY APPEAR BEFORE ME AND UPON OATH DID DEPOSE AND SAY THAT HE EXECUTED THE ABOVE INSTRUMENT. IN WITNESS WHEREOF I HEREUNTO SET MY HAND AND AFFIX MY OFFICIAL SEAL ON THE DATE AND YEAR FIRST ABOVE WRITTEN.
NOTARY PUBLIC MY COMMISSION EXPIRES:

SURVEYOR'S CERTIFICATE

I, GUILLERMO ENRIQUE CAREY, A PROFESSIONAL LAND SURVEYOR REGISTERED IN THE STATE OF NEVADA, CERTIFY THAT:

- THIS PLAT REPRESENTS THE RESULTS OF A SURVEY CONDUCTED UNDER MY SUPERVISION AT THE INSTANCE OF ________.
- THE LAND SURVEYED LIES WITHIN THE SOUTHWEST 1/4 OF THE SOUTHEAST 1/4 OF SECTION 23, TOWNSHIP 21 NORTH, RANGE 20 EAST, MOUNT DIABLO BASE AND MERIDIAN, WASHOE COUNTY, NEVADA, AND THE SURVEY WAS COMPLETED ON MAY 2022.
- 3. THIS PLAT COMPLIES WITH APPLICABLE STATUTES OF THIS STATE AND ANY LOCAL ORDINANCES IN EFFECT ON THE DATE THAT THE GOVERNING BODY GAVE ITS FINAL
- 4. THE MONUMENTS DEPICTED ON THE PLAT ARE OF THE CHARACTER SHOWN, OCCUPY THE POSITIONS INDICATED AND ARE OF SUFFICIENT DURABILITY.



GUILLERMO ENRIQUE CAREY NEVADA LICENSED LAND SURVEYOR NO. 17758

COUNTY RECORDER'S CERTIFICATE

2006000000 \$555000000 55 5 10 00 00 10 00 10 00 10 00 00 10 00 00	OR RECORD AT THE REQUEST OF MAPCA SURVEYS, INC. , 2022 AT MINUTES PAST O'CLOCKM., A.
FEE: KALIE M. WORK WASHOE COUNTY RECORDER	BY DEPUTY
	NAME DEPUTY RECORDER




TITLE COMPANY CERTIFICATE THE UNDERSIGNED HEREBY CERTIFIES THAT THIS PLAT HAS BEEN EXAMINED AND MORRISON LIVING TRUST, BRIAN P. et al (AND OTHERS), MAY 10, 2022 OWNS OF RECORD AN INTEREST IN THE LANDS DELINEATED HEREON, AND THAT THEY ARE THE ONLY OWNERS OF RECORD OF SAID LAND, THAT NO ONE HOLDS OF RECORD A SECURITY INTEREST IN THE LANDS AND THAT THERE ARE NO LIENS OF RECORD AGAINST THE OWNERS FOR DELINQUENT STATE, COUNTY, MUNICIPAL, FEDERAL, OR LOCAL TAXES OR SPECIAL ASSESSMENTS, EXCEPT THE FOLLOWING DOCUMENTS: NONE. FIRST AMERICAN TITLE INSURANCE COMPANY NAME TAX CERTIFICATE THE UNDERSIGNED HEREBY CERTIFIES THAT ALL PROPERTY TAXES ON THE LAND FOR THE FISCAL YEAR HAVE BEEN PAID AND THAT THE FULL AMOUNT OF ANY DEFERRED PROPERTY TAXES FOR THE CONVERSION OF THE PROPERTY FROM AGRICULTURAL USE HAS BEEN PAID PURSUANT TO NRS 361A.265. APN 534-571-02 TAMMI DAVIS WASHOE COUNTY TREASURER BY DEPUTY DEPUTY TREASURER DISTRICT BOARD OF HEALTH CERTIFICATE THIS MAP IS APPROVED BY THE WASHOE COUNTY DISTRICT BOARD OF HEALTH. THIS APPROVAL CONCERNS SEWAGE DISPOSAL, WATER POLLUTION, WATER QUALITY, AND WATER SUPPLY FACILITIES. THIS MAP HAS BEEN FOUND TO MEET ALL APPLICABLE REQUIREMENTS AND PROVISIONS OF THE ENVIRONMENTAL HEALTH SERVICES DIVISION OF THE WASHOE COUNTY HEALTH DISTRICT. FOR THE DISTRICT BOARD OF HEALTH GOVERNING AGENCY CERTIFICATE THE UNDERSIGNED CERTIFIES THAT THIS MAP HAS BEEN REVIEWED AND APPROVED BY WASHOE COUNTY.

UTILITY COMPANIES' CERTIFICATE

THE UTILITY EASEMENTS SHOWN ON THIS PLAT HAVE BEEN CHECKED, ACCEPTED, AND APPROVED BY THE UNDERSIGNED CABLE TV, UTILITY COMPANIES, AND TRUCKEE MEADOWS WATER AUTHORITY.

BY: SIERRA PACIFIC POWER COMPANY D/B/A NV ENERGY	DATE
BY: NEVADA BELL TELEPHONE COMPANY D/B/A AT&T NEVADA	DATE
BY: CHARTER COMMUNICATIONS	DATE
BY: TRUCKEE MEADOWS WATER AUTHORITY	DATE
BY: WASHOE COUNTY COMMUNITY SERVICES DEPARTMENT	DATE
WATER & SEWER RESOURCE THE PROJECT / DEVELOPMENT DEPICTED ON THIS MAP IS SERTICLE 422 OF WASHOE COUNTY CHAPTER 110 (DEVELOP	IN CONFORMANCE WITH THE PROVISIONS OF
COUNTY SURVEYOR'S CERTIF HEREBY CERTIFY THAT I HAVE EXAMINED THIS PLAT AND THE GEOMETRIC DATA SHOWN HEREON, PURSUANT TO THAT OFFICIAL RECORDS OF WASHOE COUNTY, NEVADA, AS DOCUMENTSFIED SAID GEOMETRIC DATA IS TECHNICALLY CORRECT.	PERFORMED A TECHNICAL MAP CHECK OF INTERLOCAL AGREEMENT RECORDED IN THE MENT NO, AND I AM
NAME PLS# WASHOE COUNTY SURVEYOR	DATE
DIRECTOR OF PLANNING AND THE FINAL PARCEL MAP CASE NO. WTPM MEE CODE PROVISIONS; IS IN SUBSTANTIAL CONFORMANCE WITH ARE INCORPORATED HEREIN BY THIS REFERENCE, AND THO RECORDATION OF THIS MAP. THE OFFER(S) OF DEDICATION REMAIN OPEN IN ACCORDANCE WITH NEVADA REVISED STATE	TS ALL APPLICABLE STATUTES, ORDINANCES AND THE TENTATIVE MAP AND ITS CONDITIONS, WHICH SE CONDITIONS HAVE BEEN SATISFIED FOR IS (ARE) REJECTED AT THIS TIME, BUT WILL UTES CHAPTER 278.
THIS FINAL MAP IS APPROVED AND ACCEPTED THIS BY THE DIRECTOR OF PLANNING AND BUILDINIG OF WASHOR REVISED STATUTES 278.471 THROUGH 278.4725.	DAY OF, 20, E COUNTY, NEVADA, IN ACCORDANCE WITH NEVADA





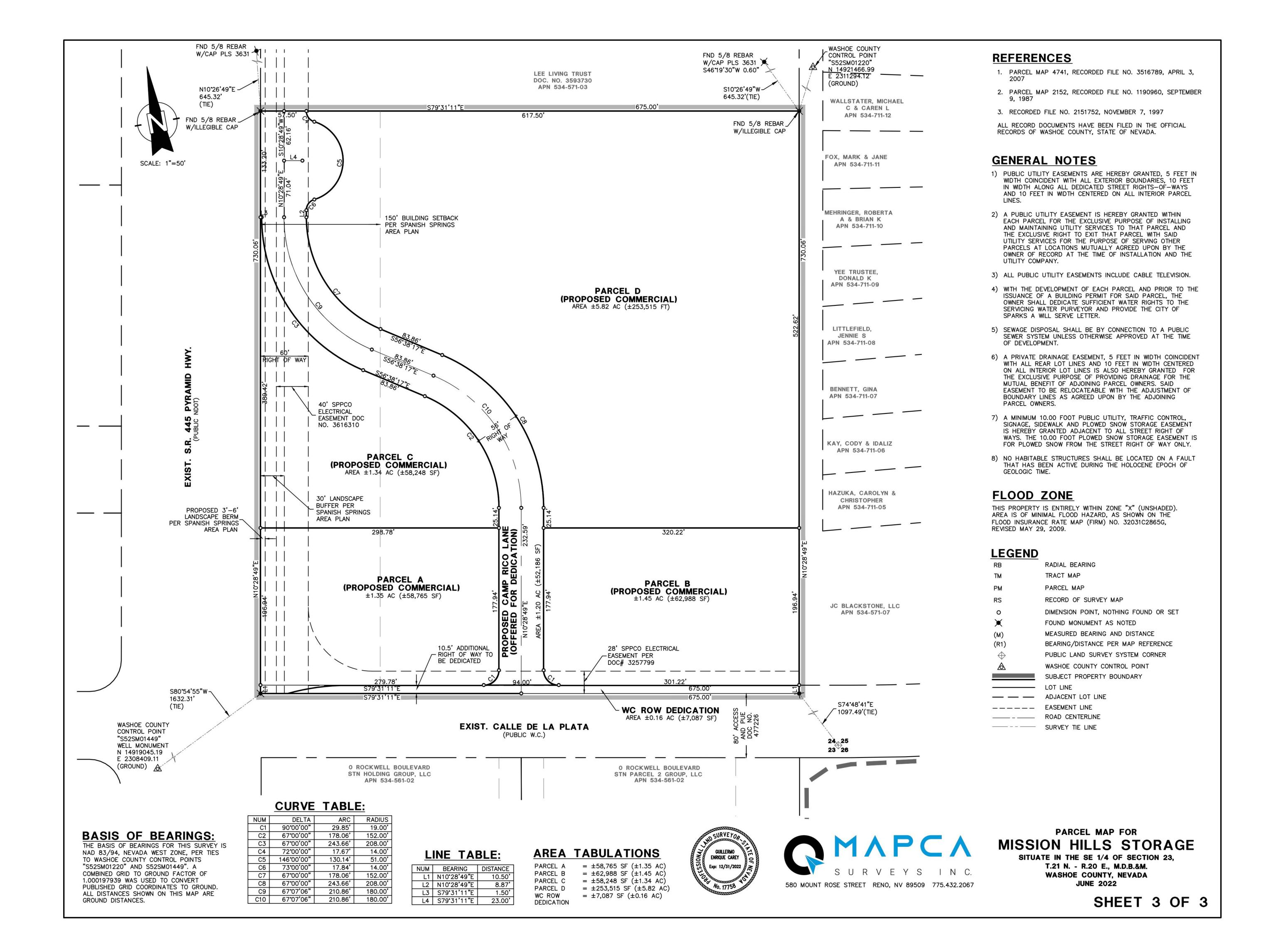
DIRECTOR, PLANNING AND BUILDING DIVISION

MOJRA HAUENSTEIN

PARCEL MAP FOR
MISSION HILLS STORAGE

DATE

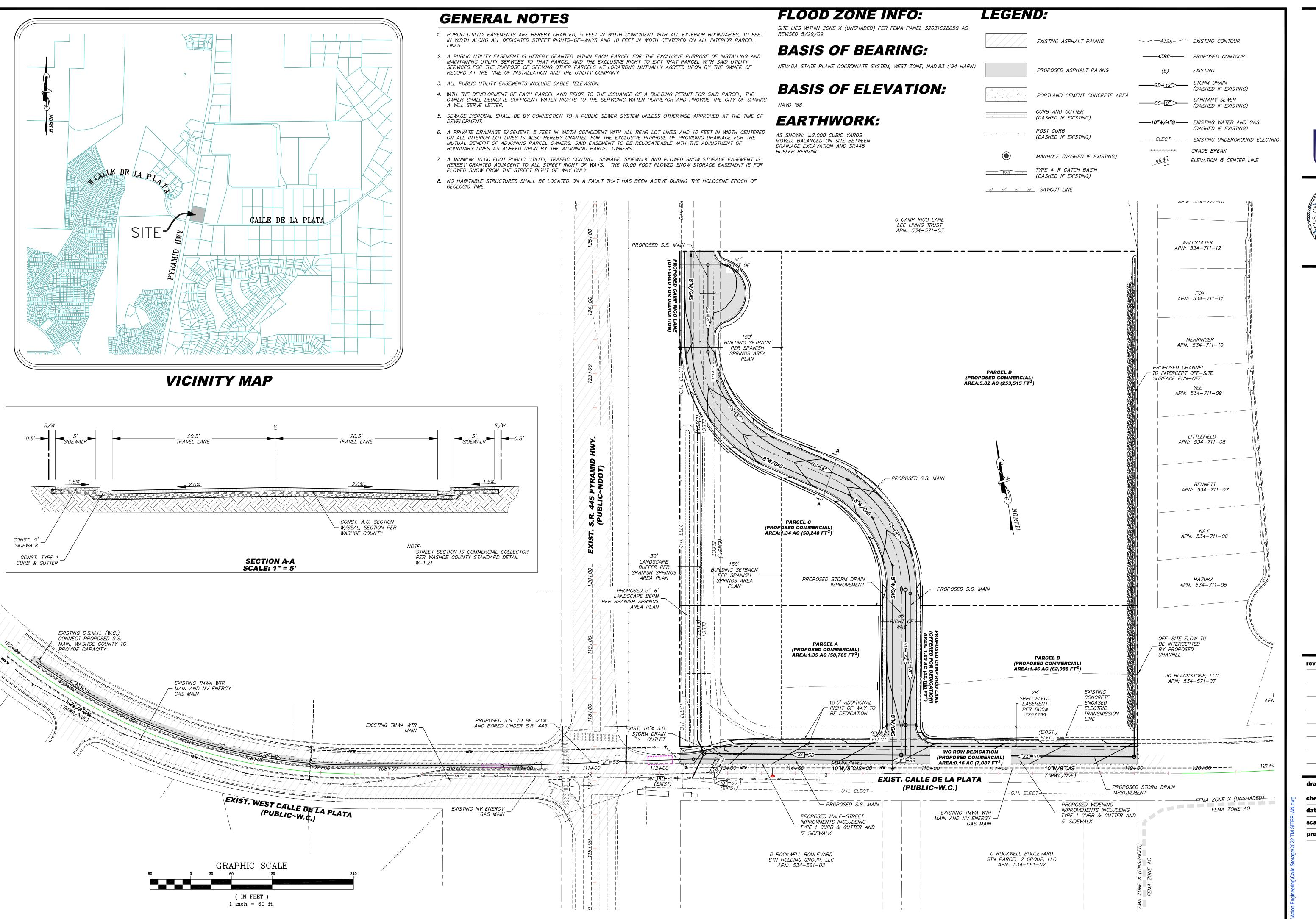
SITUATE IN THE SE 1/4 OF SECTION 23, T.21 N. - R.20 E., M.D.B.&M. WASHOE COUNTY, NEVADA JUNE 2022




APPENDIX C


Tentative Site Plan











STORAGE ADA

PANISH SPRINGS S

revisions

drawn: RTS

checked: RTS

MAY 2022

oject no:

S-1

OF 1

APPENDIX D

TITLE REPORT



ALTA Commitment for Title Insurance

ISSUED BY

First American Title Insurance Company

File No: NCS-1103418-SLC1

COMMITMENT FOR TITLE INSURANCE

Issued By

FIRST AMERICAN TITLE INSURANCE COMPANY

NOTICE

IMPORTANT-READ CAREFULLY: THIS COMMITMENT IS AN OFFER TO ISSUE ONE OR MORE TITLE INSURANCE POLICIES. ALL CLAIMS OR REMEDIES SOUGHT AGAINST THE COMPANY INVOLVING THE CONTENT OF THIS COMMITMENT OR THE POLICY MUST BE BASED SOLELY IN CONTRACT.

THIS COMMITMENT IS NOT AN ABSTRACT OF TITLE, REPORT OF THE CONDITION OF TITLE, LEGAL OPINION, OPINION OF TITLE, OR OTHER REPRESENTATION OF THE STATUS OF TITLE. THE PROCEDURES USED BY THE COMPANY TO DETERMINE INSURABILITY OF THE TITLE, INCLUDING ANY SEARCH AND EXAMINATION, ARE PROPRIETARY TO THE COMPANY, WERE PERFORMED SOLELY FOR THE BENEFIT OF THE COMPANY, AND CREATE NO EXTRACONTRACTUAL LIABILITY TO ANY PERSON, INCLUDING A PROPOSED INSURED.

THE COMPANY'S OBLIGATION UNDER THIS COMMITMENT IS TO ISSUE A POLICY TO A PROPOSED INSURED IDENTIFIED IN SCHEDULE A IN ACCORDANCE WITH THE TERMS AND PROVISIONS OF THIS COMMITMENT. THE COMPANY HAS NO LIABILITY OR OBLIGATION INVOLVING THE CONTENT OF THIS COMMITMENT TO ANY OTHER PERSON.

COMMITMENT TO ISSUE POLICY

Subject to the Notice; Schedule B, Part I-Requirements; Schedule B, Part II-Exceptions; and the Commitment Conditions, *First American Title Insurance Company*, a Nebraska Corporation (the "Company"), commits to issue the Policy according to the terms and provisions of this Commitment. This Commitment is effective as of the Commitment Date shown in Schedule A for each Policy described in Schedule A, only when the Company has entered in Schedule A both the specified dollar amount as the Proposed Policy Amount and the name of the Proposed Insured.

If all of the Schedule B, Part I-Requirements have not been met within six months after the Commitment Date, this Commitment terminates and the Company's liability and obligation end.

First American Title Insurance Company

Kenneth D. DeGiorgio, President

Greg L. Smith, Secretary

By:

Authorized Countersignature

(This Schedule A valid only when Schedule B is attached)

If this jacket was created electronically, it constitutes an original document.

This page is only a part of a 2016 ALTA® Commitment for Title Insurance issued by First American Title Insurance Company. This Commitment is not valid without the Notice; the Commitment to Issue Policy; the Commitment Conditions; Schedule A; Schedule B, Part I-Requirements; Schedule B, Part II-Exceptions; and a counter-signature by the Company or its issuing agent that may be in electronic form.

Copyright 2006-2016 American Land Title Association. All rights reserved.

Form 5030000 (1-31-17)	Page 1 of 13	ALTA Commitment for Title Insurance (8-1-16)
		Nevada

COMMITMENT CONDITIONS

1. DEFINITIONS

- (a) "Knowledge" or "Known": Actual or imputed knowledge, but not constructive notice imparted by the Public Records.
- (b) "Land": The land described in Schedule A and affixed improvements that by law constitute real property. The term "Land" does not include any property beyond the lines of the area described in Schedule A, nor any right, title, interest, estate, or easement in abutting streets, roads, avenues, alleys, lanes, ways, or waterways, but this does not modify or limit the extent that a right of access to and from the Land is to be insured by the Policy.
- (c) "Mortgage": A mortgage, deed of trust, or other security instrument, including one evidenced by electronic means authorized by law.
- (d) "Policy": Each contract of title insurance, in a form adopted by the American Land Title Association, issued or to be issued by the Company pursuant to this Commitment.
- (e) "Proposed Insured": Each person identified in Schedule A as the Proposed Insured of each Policy to be issued pursuant to this Commitment.
- (f) "Proposed Policy Amount": Each dollar amount specified in Schedule A as the Proposed Policy Amount of each Policy to be issued pursuant to this Commitment.
- (g) "Public Records": Records established under state statutes at the Commitment Date for the purpose of imparting constructive notice of matters relating to real property to purchasers for value and without Knowledge.
- (h) "Title": The estate or interest described in Schedule A.
- 2. If all of the Schedule B, Part I—Requirements have not been met within the time period specified in the Commitment to Issue Policy, this Commitment terminates and the Company's liability and obligation end.
- 3. The Company's liability and obligation is limited by and this Commitment is not valid without:
 - (a) the Notice;
 - (b) the Commitment to Issue Policy;
 - (c) the Commitment Conditions;
 - (d) Schedule A;
 - (e) Schedule B, Part I—Requirements;
 - (f) Schedule B, Part II—Exceptions; and
 - (g) a counter-signature by the company or its issuing agent that may be in electronic form.

4. COMPANY'S RIGHT TO AMEND

The Company may amend this Commitment at any time. If the Company amends this Commitment to add a defect, lien, encumbrance, adverse claim, or other matter recorded in the Public Records prior to the Commitment Date, any liability of the Company is limited by Commitment Condition 5. The Company shall not be liable for any other amendment to this Commitment.

5. LIMITATIONS OF LIABILITY

- (a) The Company's liability under Commitment Condition 4 is limited to the Proposed Insured's actual expense incurred in the interval between the Company's delivery to the Proposed Insured of the Commitment and the delivery of the amended Commitment, resulting from the Proposed Insured's good faith reliance to:
 - (i) comply with the Schedule B, Part I—Requirements;
 - (ii) eliminate, with the Company's written consent, any Schedule B, Part II—Exceptions; or
 - (iii) acquire the Title or create the Mortgage covered by this Commitment.
- (b) The Company shall not be liable under Commitment Condition 5(a) if the Proposed Insured requested the amendment or had Knowledge of the matter and did not notify the Company about it in writing.
- (c) The Company will only have liability under Commitment Condition 4 if the Proposed Insured would not have incurred the expense had the Commitment included the added matter when the Commitment was first delivered to the Proposed Insured.
- (d) The Company's liability shall not exceed the lesser of the Proposed Insured's actual expense incurred in good faith and described in Commitment Conditions 5(a)(i) through 5(a)(iii) or the Proposed Policy Amount.
- (e) The Company shall not be liable for the content of the Transaction Identification Data, if any.
- (f) In no event shall the Company be obligated to issue the Policy referred to in this Commitment unless all of the Schedule B, Part I—Requirements have been met to the satisfaction of the Company.
- (g) In any event, the Company's liability is limited by the terms and provisions of the Policy.

This page is only a part of a 2016 ALTA® Commitment for Title Insurance issued by First American Title Insurance Company. This Commitment is not valid without the Notice; the Commitment to Issue Policy; the Commitment Conditions; Schedule A; Schedule B, Part I-Requirements; Schedule B, Part II-Exceptions; and a counter-signature by the Company or its issuing agent that may be in electronic form.

Copyright 2006-2016 American Land Title Association. All rights reserved.

Form 5030000 (1-31-17)	Page 2 of 13	ALTA Commitment for Title Insurance (8-1-16)
		Nevada

6. LIABILITY OF THE COMPANY MUST BE BASED ON THIS COMMITMENT

- (a) Only a Proposed Insured identified in Schedule A, and no other person, may make a claim under this Commitment.
- (b) Any claim must be based in contract and must be restricted solely to the terms and provisions of this Commitment.
- (c) Until the Policy is issued, this Commitment, as last revised, is the exclusive and entire agreement between the parties with respect to the subject matter of this Commitment and supersedes all prior commitment negotiations, representations, and proposals of any kind, whether written or oral, express or implied, relating to the subject matter of this Commitment.
- (d) The deletion or modification of any Schedule B, Part II—Exception does not constitute an agreement or obligation to provide coverage beyond the terms and provisions of this Commitment or the Policy.
- (e) Any amendment or endorsement to this Commitment must be in writing and authenticated by a person authorized by the Company.
- (f) When the Policy is issued, all liability and obligation under this Commitment will end and the Company's only liability will be under the Policy.

7. IF THIS COMMITMENT HAS BEEN ISSUED BY AN ISSUING AGENT

The issuing agent is the Company's agent only for the limited purpose of issuing title insurance commitments and policies. The issuing agent is not the Company's agent for the purpose of providing closing or settlement services.

8. PRO-FORMA POLICY

The Company may provide, at the request of a Proposed Insured, a pro-forma policy illustrating the coverage that the Company may provide. A pro-forma policy neither reflects the status of Title at the time that the pro-forma policy is delivered to a Proposed Insured, nor is it a commitment to insure.

9. ARBITRATION

The Policy contains an arbitration clause. All arbitrable matters when the Proposed Policy Amount is \$2,000,000 or less shall be arbitrated at the option of either the Company or the Proposed Insured as the exclusive remedy of the parties. A Proposed Insured may review a copy of the arbitration rules at http://www.alta.org/arbitration.

This page is only a part of a 2016 ALTA® Commitment for Title Insurance issued by First American Title Insurance Company. This Commitment is not valid without the Notice; the Commitment to Issue Policy; the Commitment Conditions; Schedule A; Schedule B, Part I-Requirements; Schedule B, Part II-Exceptions; and a counter-signature by the Company or its issuing agent that may be in electronic form.

Copyright 2006-2016 American Land Title Association. All rights reserved.

Form 5030000 (1-31-17)	Page 3 of 13	ALTA Commitment for Title Insurance (8-1-16)
		Nevada

Schedule A

ALTA Commitment for Title Insurance

ISSUED BY

First American Title Insurance Company

File No: NCS-1103418-SLC1

Transaction Identification Data for reference only:

Issuing Agent: First American Title Insurance Company National Inquiries Should Be Directed To:

Commercial Services

Issuing Office: 215 South State Street, Ste. 380 Title Officer Name: Richard Strong

Salt Lake City, UT 84111 Title Officer Number: (801)578-8870

Issuing Office's ALTA® Registry ID: 1153563

Title Officer Email: rstrong@firstam.com

Commitment No.: NCS-1103418-SLC1 Issuing Office File No.: NCS-1103418-SLC1

Property Address: 0 Campo Rico Lane, Spanish Springs, NV

89441

Revision No.: Second Amended

SCHEDULE A

1. Commitment Date: May 10, 2022 at 7:30 AM

2. Policy to be Issued:

(a) ≥ 2006 ALTA® Extended Owner's Policy

Proposed Insured:Regency Funding & Development, LLC

Proposed Policy Amount: \$3,800,000.00

(b) □ ALTA® Policy

Proposed Insured:

Proposed Policy Amount: \$

(c) □ ALTA® Policy

Proposed Insured:

Proposed Policy Amount: \$

3. The estate or interest in the Land described or referred to in this Commitment is

Fee

4. The Title is, at the Commitment Date, vested in:

Brian P. Morrison, Trustee, Brian P. Morrison Rev. Lvg. Tr. dtd Dec. 15, 2010 as to an undivided 9.5238% interest,

Hermann A. Lohoury, a married man as to an undivided 19.0476% interest,

Patricia Haas, Trustee of the Patricia Haas Living Trust dated 09/01/2017 as to an undivided 9.5238% interest,

Danny J. Heuton, Trustee of The Heuton 2001 Revocable Trust Dated 11/13/2001 as to an undivided 9.5238% interest,

Robert Jean a single man as to an undivided 9.5238% interest,

Motomi Hasegawa, a married man as to an undivided 30.4762% interest,

Michael S. West, a married man as his sole and separate Investment as to an undivided 4.7619% interest,

Sow Foong Alice Chee, a married woman as her sole and separate Investment as to an undivided 5.7143% interest,

This page is only a part of a 2016 ALTA® Commitment for Title Insurance issued by First American Title Insurance Company. This Commitment is not valid without the Notice; the Commitment to Issue Policy; the Commitment Conditions; Schedule A; Schedule B, Part I-Requirements; Schedule B, Part II-Exceptions; and a counter-signature by the Company or its issuing agent that may be in electronic form.

Copyright 2006-2016 American Land Title Association. All rights reserved.

The use of this Form (or any derivative thereof) is restricted to ALTA licensees and ALTA members in good standing as of the date of use. All other uses are prohibited. Reprinted under license from the American Land Title Association.

Form 5030000 (1-31-17) Page 4 of 13 ALTA Commitment for Title Insurance (8-1-16)
Nevada

Ken Tharp and Kristen Tharp, Joint Tenants with full rights of survivorship as to an undivided 1.9048% interest

5. The Land is described as follows:

See Exhibit "A" attached hereto and made a part hereof

This page is only a part of a 2016 ALTA® Commitment for Title Insurance issued by First American Title Insurance Company. This Commitment is not valid without the Notice; the Commitment to Issue Policy; the Commitment Conditions; Schedule A; Schedule B, Part I-Requirements; Schedule B, Part II-Exceptions; and a counter-signature by the Company or its issuing agent that may be in electronic form.

Copyright 2006-2016 American Land Title Association. All rights reserved.

Form 5030000 (1-31-17)	Page 5 of 13	ALTA Commitment for Title Insurance (8-1-16)
		Nevada

ALTA Commitment for Title Insurance

ISSUED BY

First American Title Insurance Company

File No: NCS-1103418-SLC1

Commitment No.: NCS-1103418-SLC1

SCHEDULE B, PART I

Requirements

The following requirements must be met:

- (A) Pay the agreed amounts for the interest in the land and/or the mortgage to be insured.
- (B) Pay us the premiums, fees and charges for the policy.
- (C) Documents satisfactory to us creating the interest in the land and/or the mortgage to be insured must be signed, delivered and recorded.
- (D) You must tell us in writing the name of anyone not referred to in this Commitment who will get an interest in the land or who will make a loan on the land. We may then make additional requirements or exceptions.
- (E) Releases(s) or Reconveyance(s) of Item(s): NONE
- (F) Other: NONE
- (G) You must give us the following information:
 - 1. Any off record leases, surveys, etc.
 - 2. Statement(s) of Identity, all parties.
 - 3. Other:
 - The terms, conditions and provisions of that certain Trust Agreement referred to in the vesting herein and any failure to comply therewith.

NOTE:

We will require a photocopy of said Trust Agreement, any amendments or additions thereto or a Certification of Trust pursuant to NRS 164.400-164.440 for our files prior to the issuance of any policy of title insurance.

The following additional requirements, as indicated by "X", must be met:

[X] (H) Provide information regarding any off-record matters, which may include, but are not limited to: leases, recent works of improvement, or commitment statements in effect under the Environmental Responsibility Acceptance Act, Civil Code Section 850, et seq.

This page is only a part of a 2016 ALTA® Commitment for Title Insurance issued by First American Title Insurance Company. This Commitment is not valid without the Notice; the Commitment to Issue Policy; the Commitment Conditions; Schedule A; Schedule B, Part I-Requirements; Schedule B, Part II-Exceptions; and a counter-signature by the Company or its issuing agent that may be in electronic form.

Copyright 2006-2016 American Land Title Association. All rights reserved.

The use of this Form (or any derivative thereof) is restricted to ALTA licensees and ALTA members in good standing as of the date of use. All other uses are prohibited. Reprinted under license from the American Land Title Association.

Form 5030000 (1-31-17) Page 6 of 13 ALTA Commitment for Title Insurance (8-1-16)
Nevada

The Company's Owner's Affidavit form (attached hereto) must be completed and submitted prior to close in order to satisfy this requirement. This Commitment will then be subject to such further exceptions and/or requirements as may be deemed necessary.

- [X] (I) An ALTA/NSPS survey of recent date, which complies with the current minimum standard detail requirements for ALTA/NSPS land title surveys, must be submitted to the Company for review. This Commitment will then be subject to such further exceptions and/or requirements as may be deemed necessary.
- [X] (J) The following LLC documentation is required:
 - (i) a copy of the Articles of Organization
 - (ii) a copy of the Operating Agreement, if applicable
 - (iii) a Certificate of Good Standing and/or other evidence of current Authority to Conduct Business within the State
 - (iv) express Company Consent to the current transaction
- [] (K) The following partnership documentation is required:
 - (i) a copy of the partnership agreement, including all applicable amendments thereto
 - (ii) a Certificate of Good Standing and/or other evidence of current Authority to Conduct Business within the State
 - (iii) express Partnership Consent to the current transaction
- [] (L) The following corporation documentation is required:
 - (i) a copy of the Articles of Incorporation
 - (ii) a copy of the Bylaws, including all applicable Amendments thereto
 - (iii) a Certificate of Good Standing and/or other evidence of current Authority to Conduct Business within the State
 - (iv) express Corporate Resolution consenting to the current transaction
- [] (M) Based upon the Company's review of that certain partnership/operating agreement dated **Not disclosed** for the proposed insured herein, the following requirements must be met:

Any further amendments to said agreement must be submitted to the Company, together with an affidavit from one of the general partners or members stating that it is a true copy, that said partnership or limited liability company is in full force and effect, and that there have been no further amendments to the agreement. This Commitment will then be subject to such further requirements as may be deemed necessary.

(N) A copy of the complete lease, as referenced in Schedule A, #3 herein, together with any amendments and/or assignments thereto, must be submitted to the Company for review, along with an affidavit executed by the present lessee stating that it is a true copy, that the lease is in full force and effect, and that there have been no further amendments to the lease. This Commitment will then be subject to such further requirements as may be deemed necessary.

This page is only a part of a 2016 ALTA® Commitment for Title Insurance issued by First American Title Insurance Company. This Commitment is not valid without the Notice; the Commitment to Issue Policy; the Commitment Conditions; Schedule A; Schedule B, Part I-Requirements; Schedule B, Part II-Exceptions; and a counter-signature by the Company or its issuing agent that may be in electronic form.

Copyright 2006-2016 American Land Title Association. All rights reserved.

The use of this Form (or any derivative thereof) is restricted to ALTA licensees and ALTA members in good standing as of the date of use. All other uses are prohibited. Reprinted under license from the American Land Title Association.

Form 5030000 (1-31-17) Page 7 of 13 ALTA Commitment for Title Insurance (8-1-16)
Nevada

[X]	(0)	Approval from the Company's Underwriting Department must be obtained for issuance of the policy contemplated herein and any endorsements requested thereunder. This Commitment will then be subject to such further requirements as may be required to obtain such approval.
[X]	(P)	Potential additional requirements, if ALTA Extended coverage is contemplated hereunder, and work on the land has commenced prior to close, some or all of the following requirements, and any other requirements which may be deemed necessary, may need to be met:
[]	(Q)	The Company's "Indemnity Agreement I" must be executed by the appropriate parties.
[]	(R)	Financial statements from the appropriate parties must be submitted to the Company for review.
[]	(S)	A copy of the construction contract must be submitted to the Company for review.
[]	(T)	An inspection of the land must be performed by the Company for verification of the phase of construction.
[]	(U)	The Company's "Mechanic's Lien Risk Addendum" form must be completed by a Company employee, based upon information furnished by the appropriate parties involved.
[X]	(V)	Escrow must confirm that there are no open deeds of trust before closing.

This page is only a part of a 2016 ALTA® Commitment for Title Insurance issued by First American Title Insurance Company. This Commitment is not valid without the Notice; the Commitment to Issue Policy; the Commitment Conditions; Schedule A; Schedule B, Part I-Requirements; Schedule B, Part II-Exceptions; and a counter-signature by the Company or its issuing agent that may be in electronic form.

Copyright 2006-2016 American Land Title Association. All rights reserved.

Schedule BI & BII (Cont.)

ALTA Commitment for Title Insurance

ISSUED BY

First American Title Insurance Company

File No: NCS-1103418-SLC1

Commitment No.: NCS-1103418-SLC1

SCHEDULE B, PART II

Exceptions

THIS COMMITMENT DOES NOT REPUBLISH ANY COVENANT, CONDITION, RESTRICTION, OR LIMITATION CONTAINED IN ANY DOCUMENT REFERRED TO IN THIS COMMITMENT TO THE EXTENT THAT THE SPECIFIC COVENANT, CONDITION, RESTRICTION, OR LIMITATION VIOLATES STATE OR FEDERAL LAW BASED ON RACE, COLOR, RELIGION, SEX, SEXUAL ORIENTATION, GENDER IDENTITY, HANDICAP, FAMILIAL STATUS, OR NATIONAL ORIGIN.

The Policy will not insure against loss or damage resulting from the terms and provisions of any lease or easement identified in Schedule A, and will include the following Exceptions unless cleared to the satisfaction of the Company:

- 1. Taxes or assessments which are not shown as existing liens by the records of any taxing authority that levies taxes or assessments on real property or by the Public Records. Proceedings by a public agency which may result in taxes or assessments, or notices of such proceedings, whether or not shown by the records of such agency or by the Public Records.
- 2. Any facts, rights, interests, or claims that are not shown by the Public Records but that could be ascertained by an inspection of the Land or that may be asserted by persons in possession thereof.
- 3. Easements, liens or encumbrances, or claims thereof, not shown by the Public Records.
- 4. Discrepancies, conflicts in boundary lines, shortage in area, encroachments, or any other facts which a correct survey would disclose, and that are not shown by the Public Records.
- 5. Unpatented mining claims, (b) reservations or exceptions in patents or in Acts authorizing the issuance thereof, (c) water rights or, claims or Title to water, whether or not the matters excepted under (a), (b) or (c) are shown by the Public Records.
- 6. Any lien or right to a lien for services, labor, material or equipment, unless such lien is shown by the Public Records at Date of Policy and not otherwise excepted from coverage herein.

Exceptions 1-6 will be omitted on extended coverage policies

- 7. Any defect, lien, encumbrance, adverse claim, or other matter that appears for the first time in the Public Records or is created, attaches, or is disclosed between the Commitment Date and the date on which all of the Schedule B, Part I-Requirements are met.
- 8. Water rights, claims or title to water, whether or not shown by the Public Records.

This page is only a part of a 2016 ALTA® Commitment for Title Insurance issued by First American Title Insurance Company. This Commitment is not valid without the Notice; the Commitment to Issue Policy; the Commitment Conditions; Schedule A; Schedule B, Part I-Requirements; Schedule B, Part II-Exceptions; and a counter-signature by the Company or its issuing agent that may be in electronic form.

Copyright 2006-2016 American Land Title Association. All rights reserved.

Form 5030000 (1-31-17)	Page 9 of 13	ALTA Commitment for Title Insurance (8-1-16)
		Nevada

- 9. Any taxes that may be due, but not assessed, for new construction which can be assessed on the unsecured property rolls, in the Office of the County Assessor, per Nevada Revised Statute 361.260.
- 10. Any taxes that may be due as provided under NRS 361.4725.
- 11. Any unpaid charges due the Washoe County Sewer & Water District. Specific amounts may be obtained by calling the Washoe County Water Resources, Utility Services Division at P.O. Box 11130, Reno, NV 89520, (775) 954-4601.
- 12. This item has been intentionally deleted.
- 13. This item has been intentionally deleted.
- 14. Reservations and provisions as contained in Patent from the United States of America, recorded February 19, 1889, in Book A of Patents, Page 387, as Instrument No. N/A.
- 15. An easement for construct, operate and maintain communication and electric facilities and incidental purposes in the document recorded January 31, 1978 in Book 1190, Page 251 as Instrument No. 511810 of Official Records.
- 16. An easement for construct, operate and maintain communication facilities and incidental purposes in the document recorded March 09, 1978 in Book 1207, Page 443 as Instrument No. 518572 of Official Records.
- 17. Easements, dedications, reservations, provisions, relinquishments, recitals, certificates, and any other matters as provided for or delineated on Parcel Map No. 2032. Reference is hereby made to said plat for particulars.
- 18. Easements, dedications, reservations, provisions, relinquishments, recitals, certificates, and any other matters as provided for or delineated on Parcel Map No. 2182 referenced in the legal description contained herein. Reference is hereby made to said plat for particulars.
- 19. The terms and provisions contained in the document entitled "Road Maintenance Agreement" recorded August 30, 1991 in Book 3320, Page 728 as Instrument No. 1505747 of Official Records.
- 20. An easement for access and incidental purposes in the document recorded November 08, 1991 in Book 3360, Page 848 as Instrument No. 1522855 of Official Records.
- 21. The terms and provisions contained in the document entitled "Road Maintenance Agreement" recorded May 22, 1996 in Book 4578, Page 993 as Instrument No. 1997012 of Official Records.
- 22. The terms and provisions contained in the document entitled "Road Maintenance Agreement" recorded July 15, 1996 in Book 4621, Page 894 as Instrument No. 2012141 of Official Records.
- 23. The terms and provisions contained in the document entitled "Roadways Maintenance Agreement" recorded July 15, 1996 in Book 4621, page 903 as Instrument No. 2012142 of Official Records.
- 24. An easement for public utilities and incidental purposes in the document recorded August 09, 2005 as Instrument No. 3257799 of Official Records.

This page is only a part of a 2016 ALTA® Commitment for Title Insurance issued by First American Title Insurance Company. This Commitment is not valid without the Notice; the Commitment to Issue Policy; the Commitment Conditions; Schedule A; Schedule B, Part I-Requirements; Schedule B, Part II-Exceptions; and a counter-signature by the Company or its issuing agent that may be in electronic form.

Copyright 2006-2016 American Land Title Association. All rights reserved.

- 25. An easement for public utilities and incidental purposes in the document recorded February 07, 2008 as Instrument No. 3618310 of Official Records.
- 26. Any irregularity in the foreclosure proceedings leading up to the Trustee's Deed recorded June 16, 2020 as Instrument No. 5041064 of Official Records.
- 27. Any right, title or interest of the spouse, if any, of any married vestee herein.
- 28. Any facts, rights, interests or claims which would be disclosed by a correct ALTA/NSPS survey.
- 29. Rights of parties in possession.

This page is only a part of a 2016 ALTA® Commitment for Title Insurance issued by First American Title Insurance Company. This Commitment is not valid without the Notice; the Commitment to Issue Policy; the Commitment Conditions; Schedule A; Schedule B, Part I-Requirements; Schedule B, Part II-Exceptions; and a counter-signature by the Company or its issuing agent that may be in electronic form.

Copyright 2006-2016 American Land Title Association. All rights reserved.

Form 5030000 (1-31-17)	Page 11 of 13	ALTA Commitment for Title Insurance (8-1-16)
		Nevada

INFORMATIONAL NOTES

NOTE:

Taxes for the fiscal year July 1, 2021 through June 30, 2022, including any secured personal property taxes collected therewith.

APN 534-571-02

Total tax: \$675.62 (Paid)

NOTE to proposed insured lender only: No Private transfer fee covenant, as defined in Federal Housing Finance Agency Final Rule 12 CFR Part 1228, that was created and first appears in the Public Records on or after February 8, 2011, encumbers the Title except as follows: None

The map attached, if any, may or may not be a survey of the land depicted hereon. First American Title Insurance Company expressly disclaims any liability for loss or damage which may result from reliance on this map except to the extent coverage for such loss or damage is expressly provided by the terms and provisions of the title insurance policy, if any, to which this map is attached.

This page is only a part of a 2016 ALTA® Commitment for Title Insurance issued by First American Title Insurance Company. This Commitment is not valid without the Notice; the Commitment to Issue Policy; the Commitment Conditions; Schedule A; Schedule B, Part I-Requirements; Schedule B, Part II-Exceptions; and a counter-signature by the Company or its issuing agent that may be in electronic form.

Copyright 2006-2016 American Land Title Association. All rights reserved.

The use of this Form (or any derivative thereof) is restricted to ALTA licensees and ALTA members in good standing as of the date of use. All other uses are prohibited. Reprinted under license from the American Land Title Association.

Form 5030000 (1-31-17) Page 12 of 13 ALTA Commitment for Title Insurance (8-1-16)
Nevada



ISSUED BY

First American Title Insurance Company

File No: NCS-1103418-SLC1

Issuing Office File Number: 0 Campo Rico Lane

The land referred to herein below is situated in the County of Washoe, State of Nevada, and described as follows:

PARCEL 2 OF PARCEL MAP NO. 2182, FOR LSB ENTERPRISES, ACCORDING TO THE MAP THEREOF, FILED IN THE OFFICE OF THE COUNTY RECORDER OF WASHOE COUNTY, STATE OF NEVADA, ON SEPTEMBER 09, 1987.

EXCEPTING THEREFROM ANY PORTION LYING WITHIN CALLE DE LA PLATA, BY RESOLUTION RECORDED NOVEMBER 07, 1997, IN BOOK 5037, PAGE 604, AS DOCUMENT NO. 2151752.

This page is only a part of a 2016 ALTA® Commitment for Title Insurance issued by First American Title Insurance Company. This Commitment is not valid without the Notice; the Commitment to Issue Policy; the Commitment Conditions; Schedule A; Schedule B, Part I-Requirements; Schedule B, Part II-Exceptions; and a counter-signature by the Company or its issuing agent that may be in electronic form.

Copyright 2006-2016 American Land Title Association. All rights reserved.

Form 5030000 (1-31-17)	Page 13 of 13	ALTA Commitment for Title Insurance (8-1-16)
		Nevada