

#### WRZA18-0009 The Club at ArrowCreek



Board of County Commissioners March 12, 2019



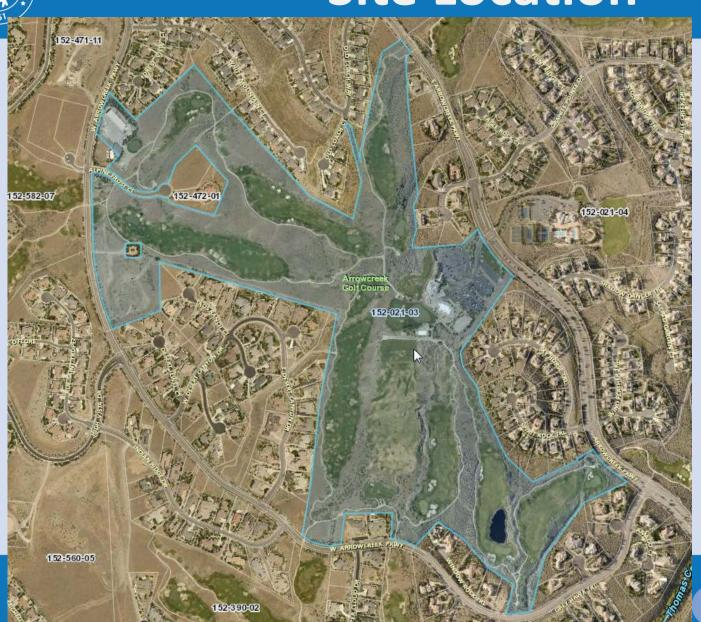


#### Request

The application is requesting to change the zoning from High Density Rural (HDR) on ±140.12 acres and Low Density Suburban (LDS) on ±8.94 acres to Park and Recreation (PR) on ±149.06 acres.

# OF COUNTY 452

## **Site Location**



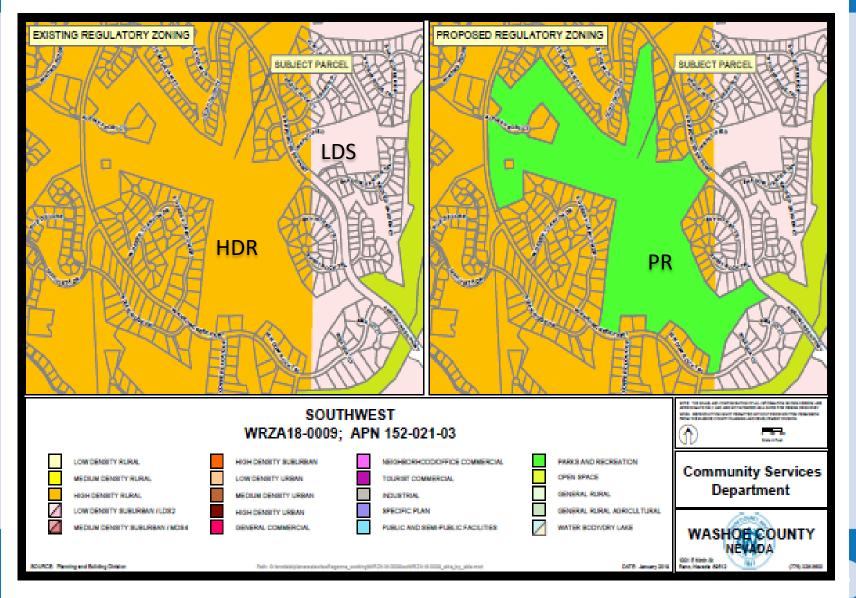


## Background

- The 149 acre parcel is part of the Club at ArrowCreek, a member only facility with two 18-hole golf courses and associated facilities
- The applicant is planning further expansion on the site including expanding the clubhouse to accommodate weddings and meeting areas and indoor sports facilities, including a pickleball court- these uses are not allowed with the current zoning
- The HDR and LDS is primarily for residential uses
- The regulatory zoning for the area was done before the many of the uses or parcels had been considered



## **Current & Proposed Zoning**





## **Analysis**

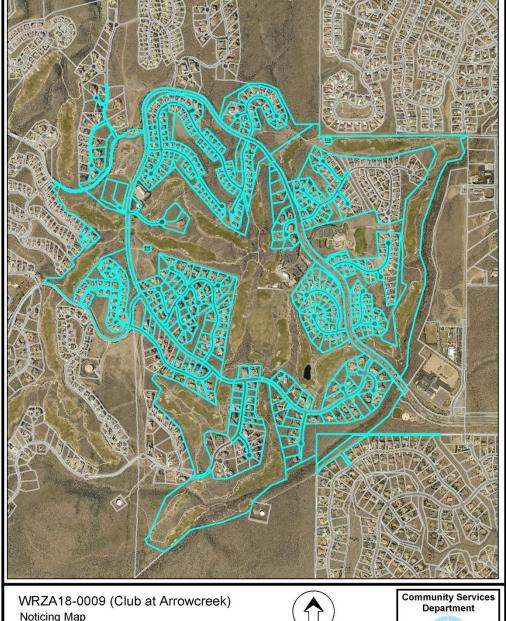
- The request is to change the regulatory zone to Parks and Recreation (PR) on the whole 149.06 acre site
- PR regulatory zoning is intended for parks, golf courses, ski resorts and other active and passive recreational uses, for either public or private facilities
- The change to the PR regulatory zone would allow the current uses and will enable future expansion to be oriented to the current activities that are on site



#### **Public Notice & CAB**

- Notices were sent to 389 affected property owners within 750 feet of the site
- The South Truckee Meadows/Washoe Valley CAB reviewed the application on January 3, 2019 and was in support of the request and commented on the benefits of the request for the community and the area.
- The CAB voted unanimously in favor of the request





WRZA18-0009 (Club at Arrowcreek)
Noticing Map
750 feet from site and 389 parcels noticed

Teet

Community Services
Department

WASHOE COUNTY
NEVADA

Post Office Box 11130
Reno, Nevada 89520 (775) 328-3600





#### Regulatory Zone Amendment Findings

- 1. Consistency with Master Plan
- 2. Compatible Land Uses
- 3. Response to Changed Conditions; More Desirable Use
- 4. Availability of Facilities
- 5. No Adverse Effects
- 6. Desired Pattern of Growth

Staff was able to make the findings as detailed in the staff report.



#### **Possible Motion**

Move to adopt an amendment to the Southwest Truckee Meadows Regulatory Zone Map, changing the regulatory zone High Density Rural (HDR) (1 dwelling unit / 2 acre) on ±140.12 acres and Low Density Suburban (LDS) (1 dwelling unit / 1 acre) on ±8.94 acres to Park and Recreation (PR) on ±149.06 acres located at 2905 E. Arrowcreek Pkwy.; to affirm the findings of fact of the Washoe County Planning Commission as outlined in the staff report for this item; to direct the Director of the Planning and Building Division to sign and certify the amended Southwest Truckee Meadows Regulatory Zone Map; and to authorize the Chair to sign a Resolution included as Attachment A to the staff report for this item adopting the amendment to the Southwest **Truckee Meadows Regulatory Zone Map**