

WASHOE COUNTY

"Dedicated To Excellence in Public Service"
www.washoecountv.us

STAFF REPORT BOARD MEETING DATE: September 27, 2016

CM/ACM VS
Finance DN

DA NC

Risk Mgt. N/A

HR N/A

Comptroller Ch

DATE: August 15, 2016

TO: Board of County Commissioners

FROM: Eric Young, Senior Planner, Planning and Development Division

Community Services Department, 328-3613, eyoung@washoecounty.us

THROUGH: William H. Whitney, Division Director, Planning and Development

Community Services Department, 328-3617, bwhitney@washoecounty.us

SUBJECT:

Master Plan Amendment Case No. MPA16-002 and Regulatory Zone Amendment Case No. RZA16-003 - Hearing, discussion, and possible action to approve (1) an amendment to the High Desert Area Plan to change the Master Plan Category on the subject parcel of land (APN: 071-240-13) totaling approximately 19.4 acres from Rural (R) to Suburban Residential (SR); and (2) an amendment to the High Desert Regulatory Zone Maps to change the Regulatory Zone on the same parcel of land totaling approximately 19.4 acres from General Rural (GR - 1 dwelling unit per 40 acres) to Medium Density Suburban (MDS - 3 dwelling units per acre) subject to the adoption of Master Plan Amendment Case No. MPA16-002. If approved, the change would result in an increase in residential potential from 1 dwelling unit to 58 dwelling units for a total increase of 57 dwelling units. To reflect changes requested within the application and to maintain currency of general area plan data, administrative changes to the High Desert Area Plan are proposed. These administrative changes include a revised map series with updated parcel base and updated applicable text, and other matters properly relating thereto without prejudice to the final dispensation of the proposed amendments. The applicant is the Gerlach General Improvement District and the property is located on the north edge of Gerlach adjacent to existing development on Diablo Drive. The parcel is located generally in the northeast corner formed by the intersection of Diablo Drive and Main Street. The property is located outside the Truckee Meadows Service Area and is served by the Gerlach General Improvement District.

And if approved,

Authorize the Chair to sign the resolutions to adopt the amendments to the High Desert Area Plan and the High Desert Regulatory Zone Map after a determination of conformance with the Truckee Meadows Regional Plan by the Truckee Meadows Regional Planning Commission. (Commission District 5.)

SUMMARY

The applicant, the Gerlach General Improvement District (GID), has submitted a Master Plan Amendment (MPA16-002) and Regulatory Zone Amendment (RZA16-003) requesting to:

- Amend the High Desert Area Plan to change the Master Plan Category on one parcel of land totaling approximately 19.4 acres from Rural (R) to Suburban Residential (SR); and,
- Amend the High Desert Regulatory Zone Map on the same parcel of land totaling approximately 19.4 acres from General Rural (GR 1 dwelling unit per 40 acres) to Medium Density Suburban (MDS 3 dwelling units per acre) for an increase in residential potential from 1 dwelling unit to 58 dwelling units for a total increase of 57 dwelling units.

Washoe County Strategic Objective supported by this item: Safe, secure and healthy communities.

PREVIOUS ACTION

The Washoe County Planning Commission held a public hearing on August 2, 2016 for the proposed Master Plan Amendment (MPA16-002) and Regulatory Zone Amendment (RZA16-003), and unanimously recommended adoption of both requests to the Board of County Commissioners (Board).

BACKGROUND

The Gerlach GID is asking to amend the Washoe County Master Plan — High Desert Master Plan maps and the High Desert Regulatory Zone maps for the purpose of increasing the allowable residential density on one parcel totaling 19.4 acres. The proposed Master Plan Amendment would modify the High Desert Master Plan Maps to amend the existing master plan category from Rural (R) to Suburban Residential (SR) on the entire parcel:

The proposed High Desert Regulatory Zone Amendment would modify the existing regulatory zone from General Rural to Medium Density Suburban on the entire parcel.

The proposal would increase the potential number of residential dwelling units on the subject property from 1 lot to 58 lots resulting in a net potential increase of 57 lots.

The subject property is located on the northern edge of the developed portion of Gerlach. The parcel is nearly flat and contains no development constraints. Like several of the undeveloped properties around the edge of Gerlach, this property is owned by the Gerlach GID and is fully within its service area. The GID has capacity and will serve the property with water and sewer services when the property develops for residential uses in the future. All reviewing agencies indicated that these proposed amendments will not adversely impact their ability to provide services for any future residential development on the property. Reviewing agencies indicated their interest in seeing this project at the tentative subdivision map or parcel map stage, in order to ensure the ultimate design of the property is consistent with their standards for buffering, access, drainage, and other design factors. The town of Gerlach is geographically small enough that every site is within walking distance of every other site in town. The subject property currently has

access from Diablo Drive, but all the commercial services in Gerlach are within walking distance of the property as well. As noted earlier, the Washoe County Planning Commission voted unanimously to approve both MPA16-002 and RZA16-003 on August 2, 2016 (see Attachment C, the staff report prepared for the Planning Commission).

FISCAL IMPACT

No fiscal impact.

RECOMMENDATION

It is recommended that the Board approve (1) an amendment to High Desert Area Plan to change the Master Plan Category on the subject parcel of land (APN: 071-240-13) totaling approximately 19.4 acres from Rural (R) to Suburban Residential (SR); and (2) an amendment to the High Desert Regulatory Zone Maps to change the Regulatory Zone on that same parcel of land totaling approximately 19.4 acres from General Rural (GR - 1 dwelling unit per 40 acres) to Medium Density Suburban (MDS – 3 dwelling units per acre) subject to the adoption of Master Plan Amendment Case No. MPA16-002. The change would result in an increase in residential potential from 1 dwelling unit to 58 dwelling units for a total increase of 57 dwelling units.

It is further recommended that the Board authorize the Chair to sign the resolutions to adopt the amendment to the High Desert Area Plan and the High Desert Regulatory Zone map after a determination of conformance with the Truckee Meadows Regional Plan by the Truckee Meadows Regional Planning Commission.

POSSIBLE MOTION

Should the Board agree with staff's recommendation, a possible motion would be:

"Move to approve (1) an amendment to High Desert Area Plan to change the Master Plan Category on the subject parcel (APN: 071-240-13) totaling approximately 19.4 acres from Rural (R) to Suburban Residential (SR); and (2) an amendment to the High Desert Regulatory Zone Maps to change the Regulatory Zone on that same parcel of land totaling approximately 19.4 acres from General Rural (GR - 1 dwelling unit per 40 acres) to Medium Density Suburban (MDS - 3 dwelling units per acre) subject to the adoption of Master Plan Amendment Case No. MPA16-002. The change would result in an increase in residential potential from 1 dwelling unit to 58 dwelling units for a total increase of 57 dwelling units. I further move to authorize the Chair to sign the resolutions included as Attachments A and B to this matter to adopt the amendment to the High Desert Area Plan and the High Desert Regulatory Zone map after a determination of conformance with the Truckee Meadows Regional Planning Commission."

Attachment A: Resolution to adopt MPA 16-002

Attachment B: Resolution to adopt RZA 16-003

Attachment C: August 2, 2016 Planning Commission Staff Report

Attachment D: Planning Commission MPA Signed Resolution Attachment E: Planning Commission RZA Signed Resolution

Attachment A



WASHOE COUNTY COMMISSION

1001 E. 9th Street P.O. Box 11130 Reno, Nevada 89520 (775) 328-2005

RESOLUTION ADOPTING AN AMENDMENT TO THE HIGH DESERT MASTER PLAN MAPS, A PART OF THE WASHOE COUNTY MASTER PLAN (CASE NUMBER MPA16-002)

WHEREAS, NRS Sections 278.150, 278.170 and 278.210 specify that the Washoe County Planning Commission may prepare, adopt and amend a master plan for all or any part of the County, subject to Board of County Commissioner's approval;

WHEREAS, A public hearing on the adoption of the amended HIGH DESERT MASTER PLAN MAPS, a part of the Washoe County Master Plan, as set forth in Exhibit A, was held on August 2, 2016, by said Planning Commission;

WHEREAS, The Washoe County Planning Commission found that the HIGH DESERT MASTER PLAN MAPS, a part of the Washoe County Master Plan, together with the applicable mapss and descriptive matter, provide a long-term general plan for the development of the County including the subject matter currently deemed appropriate for inclusion in the Master Plan, and has submitted the amendments to the HIGH DESERT MASTER PLAN MAPS, a part of the Washoe County Master Plan, to the Board of County Commissioners with the recommendation for approval and adoption thereof;

WHEREAS, NRS Section 278.220 specifies that the Board of County Commissioners may adopt and endorse plans for Washoe County as reported by the Planning Commission, in order to conserve and promote the public health, safety and general welfare;

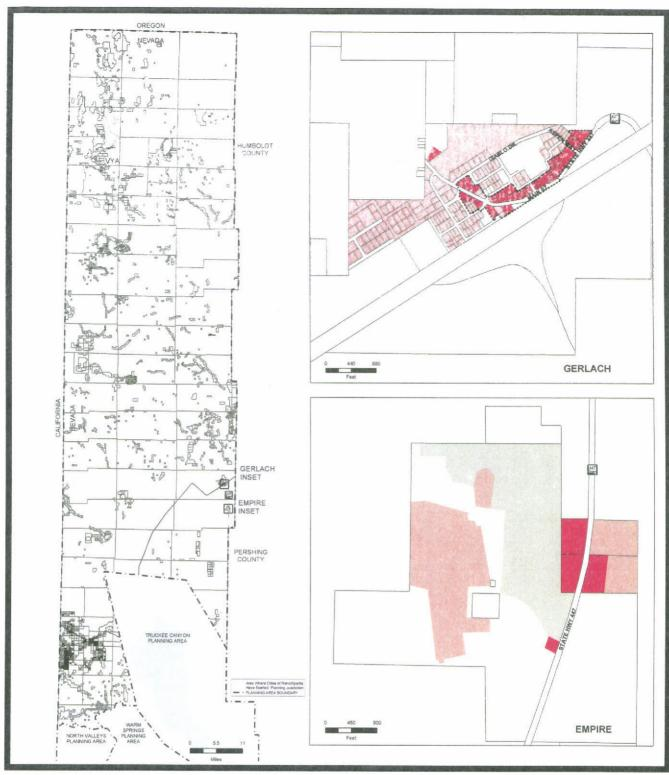
WHEREAS, A public hearing on the adoption of the Washoe County Master Plan, including the HIGH DESERT MASTER PLAN MAPS, was held on September 27, 2016 by the Board of County Commissioners:

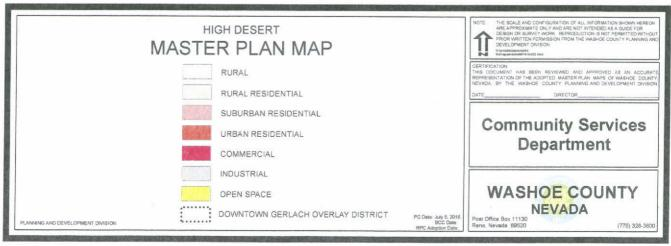
WHEREAS, At the conclusion of the public hearing, the Board of County Commissioners approved the amendments to the HIGH DESERT MASTER PLAN MAPS, a part of the Washoe County Master Plan, pursuant to NRS Section 278.0282 subject to conformance review with the Truckee Meadows Regional Plan;

WHEREAS, The amendment to the HIGH DESERT MASTER PLAN MAPS, a part of the Washoe County Master Plan, was found in conformance with the Truckee Meadows Regional Plan by the Regional Planning Commission, and has completed all the necessary requirements for adoption as specified in the Nevada Revised Statutes and Washoe County Code Chapter 110, Article 820, Amendment of Master Plan; now, therefore, it is hereby

Master Plan Amendments High Desert Area Plan Case Number MPA16-002

adopt and endorse the	amended HIGH Dof the Washoe Cou	COUNTY COMMISSIONERS that the Board does hereby DESERT MASTER PLAN MAPS, included as Exhibit A to anty Master Plan, to serve as a guide for the orderly growth ada.
ADOPTED this	day of	, 2016
		WASHOE COUNTY COMMISSION
ATTEST:		Chair
Nancy Parent, County		









Attachment B



WASHOE COUNTY COMMISSION

1001 E. 9th Street P.O. Box 11130 Reno, Nevada 89520 (775) 328-2005

RESOLUTION ADOPTING AN AMENDMENT TO THE HIGH DESERT REGULATORY ZONE MAPS (RZA16-003)

WHEREAS, the Gerlach General Improvement District applied to the Washoe County Planning Commission to amend the regulatory zone of one parcel (APN: 071-240-13) from General Rural to Medium Density Suburban as set forth in Exhibit A attached hereto;

WHEREAS, On August 2, 2016, the Washoe County Planning Commission held a duly noticed public hearing, determined that it had given reasoned consideration to the information it had received from staff, the applicant and from public comment regarding the proposed Regulatory Zone Amendment (Case No. RZA16-003), recommended the amendment for adoption; and, in connection therewith, made the following findings as required by Washoe County Code Section 110.821.15:

- 1. <u>Consistency with Master Plan</u>. The proposed amendment is in substantial compliance with the policies and action programs of the Master Plan.
- 2. <u>Compatible Land Uses</u>. The proposed amendment will provide for land uses compatible with (existing or planned) adjacent land uses, and will not adversely impact the public health, safety or welfare.
- 3. Response to Change Conditions; more desirable use. The proposed amendment responds to changed conditions or further studies that have occurred since the plan was adopted by the Board of County Commissioners, and the requested amendment represents a more desirable utilization of land.
- 4. <u>Availability of Facilities</u>. There are or are planned to be adequate transportation, recreation, utility, and other facilities to accommodate the uses and densities permitted by the proposed amendment.
- 5. No Adverse Effects. The proposed amendment will not adversely effect the implementation of the policies and action programs of the Washoe County Master Plan.
- 6. <u>Desired Pattern of Growth</u>. The proposed amendment will promote the desired pattern for the orderly physical growth of the County and guides development of the County based on the projected population growth with the least amount of natural resource impairment and the efficient expenditure of funds for public services.
- 7. <u>Effect on a Military Installation</u> When a Military Installation is Required to be Noticed. The proposed amendment will not affect the location, purpose and mission of a military installation.

Regulatory Zone Amendment RZA16-003 High Desert Page 2 of 2

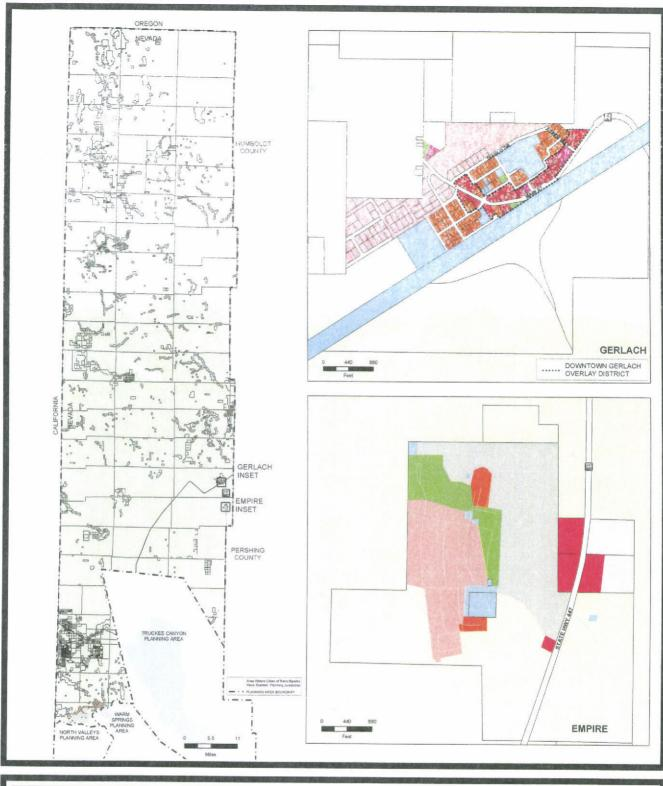
NOW THEREFORE BE IT RESOLVED,

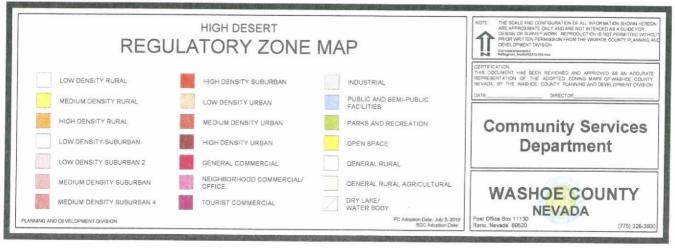
That this Board of County Commissioners affirms the findings of the Planning Commission and hereby ADOPTS the amendment to the High Desert Area Plan Regulatory Zone Maps (Case No. RZA16-003), as set forth in Exhibit A attached hereto maps; and,.

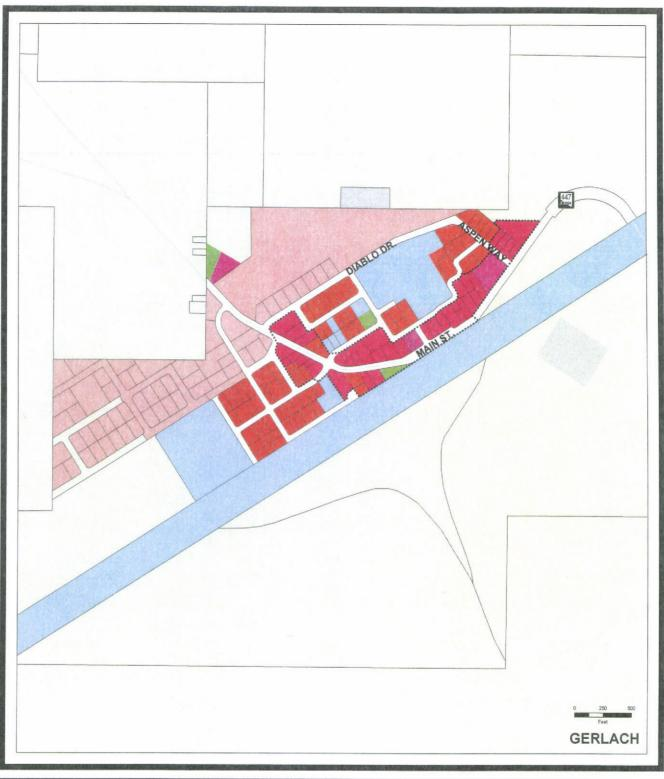
WHEREAS, This action will become effective after the adoption of Master Plan Amendment Case Number MPA16-002;

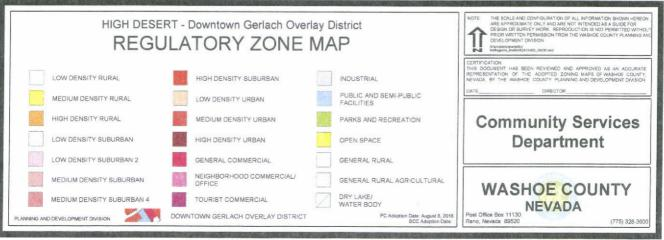
ADOPTED this 27th day of September, 2016, to be effective only as stated above.

	WASHOE COUNTY COMMISSION
	Chair
	Chair
ATTEST:	
Nancy Parent, County Clerk	









Attachment C



Planning Commission Staff Report

Meeting Date: August 2, 2016

Subject: Master Plan Amendment Case Number MPA16-002 and

Regulatory Zone Amendment Case Number RZA16-003

Applicant: Gerlach General Improvement District

Agenda Item Number: **8B**

Summary: To amend the Washoe County Master Plan Category of Rural on

> one +/- 19.4 acre parcel from Rural (R) to Suburban Residential (SR); and to change the Regulatory Zone on the same parcel from General Rural (GR) to Medium Density Suburban (MDS).

Recommendation: Adopt Master Plan Amendment Case Number MPA16-002.

> recommend adoption of Regulatory Zone Amendment Case Number RZA16-003, and authorize the Chair to sign both

attached resolutions.

Prepared by: Eric Young, Senior Planner

Washoe County Community Services Department

Planning and Development Division

Phone: 775.328.3613

E-Mail: eyoung@washoecounty.us

Description

Master Plan Amendment Case Number MPA16-002 and Regulatory Zone Amendment Case Number RZA16-003 (Gerlach General Improvement District) - Hearing, discussion, and possible action:

- 1) To adopt by resolution an amendment to the High Desert Master Plan Map, changing the Master Plan Category from Rural (R) to Suburban Residential (SR) on one +/-19.4 acre parcel of land.
- 2) Subject to a finding of conformance with the Truckee Meadows Regional Plan and final approval of the associated Master Plan Amendment, to approve a resolution recommending adoption of an amendment to the High Desert Regulatory Zone Map, changing the Regulatory Zone from General Rural (GR) (up to 1 dwelling unit per 40 acres) to Medium Density Suburban (MDS) (up to 3 dwelling units per acre) on the same +/-19.4 acre parcel.

To reflect changes requested within this application and to maintain currency of general area plan data, administrative changes to the High Desert Area Plan are proposed. These administrative changes include a revised map series with updated parcel base and updated applicable text, and other matters properly relating thereto without prejudice to the final dispensation of the proposed amendments.

Applicant/Property Owner: Gerlach General Improvement District

Location: North edge of Gerlach adjacent to the existing

development on Diablo Drive. The parcel is located generally in the northeast corner formed by the

intersection of Diablo Drive and Main Street.

Assessor's Parcel Number: 071-240-13
Parcel Size: + 19.369 acres

Existing Master Plan Category: Rural (R)

Proposed Master Plan Category: Suburban Residential (SR)

Existing Regulatory Zone: General Rural (GR)

Proposed Regulatory Zone: Medium Density Suburban (MDS)

Area Plan: High Desert
 Citizen Advisory Board: Gerlach/Empire

Development Code:
 Article 820, Amendment of Master Plan

Article 821, Amendment of Regulatory Zone

Commission District: 5 – Commissioner Herman

Section/Township/Range: Section 15, T321N, R23E, MDM,

Washoe County, NV

Staff Report Contents

Explanation of a Master Plan Amendment	4
Explanation and Processing of a Regulatory Zone Amendment	5
Vicinity Map	7
Proposed Master Plan Amendment Map	8
Proposed Regulatory Zone Amendment Map	9
Background/Analysis	10
High Desert Area Plan Master Plan Policies	12
Findings	13
Citizen Advisory Board (CAB) and Neighborhood Meeting	16
Public Notice	16
Recommendation for MPA16-002	16
Motion for MPA16-002	16
Recommendation for RZA16-003	17
Motion for RZA16-003	17
Appeal Process	18
Attachment Contents	
Resolution for MPA	Attachment A
Resolution for RZA	Attachment B

Explanation of a Master Plan Amendment

The purpose of a Master Plan Amendment application is to provide a method of review for requests to amend the Master Plan.

The Master Plan guides growth and development in the unincorporated areas of Washoe County and consists of three volumes. By establishing goals and implementing those goals through policies and action programs, the Master Plan addresses issues and concerns both countywide and within each community. Master Plan amendments ensure that the Master Plan remains timely, dynamic, and responsive to community values. The Washoe County Master Plan can be accessed on the Washoe County website at http://www/washoecounty.us; select Departments, Planning and Development, then Planning Documents (Master Plan, Regulatory Zone) - or it may be obtained at the front desk of the Washoe County Planning and Development Division.

<u>Volume One</u> of the Master Plan outlines six countywide priorities through the year 2025. These priorities are known as Elements, and each is summarized below. The Land Use and Transportation Element, in particular, play a vital role in the analysis of a Master Plan Amendment.

- <u>Population Element.</u> Projections of population, housing characteristics, trends in employment, and income and land use information for the County.
- <u>Conservation Element.</u> Information, policies and action programs, and maps necessary for protection and utilization of cultural and scenic, land, water, air and other resources.
- <u>Land Use and Transportation Element.</u> Information, policies and action programs, and maps defining the County's vision for development and related transportation facilities needed for the forecasted growth, and protection and utilization of resources.
- <u>Public Services and Facilities Element.</u> Information, policies and action programs, and maps for provision of necessary services and facilities (i.e. water, sewer, general government and public safety facilities, libraries, parks, etc.) to serve the land use and transportation system envisioned by the County.
- <u>Housing Element.</u> Information, policies and action programs, and maps necessary to provide guidance to the County in addressing present and future housing needs.
- Open Space and Natural Resource Management Plan Element. Information, policies and action programs, and maps providing the necessary framework for the management of natural resources and open spaces.

<u>Volume Two</u> of the Master Plan consists of 13 Area Plans, which provide detailed policies and action programs for local communities in unincorporated Washoe County relating to conservation, land use and transportation, public services and facilities information, and maps.

<u>Volume Three</u> of the Master Plan houses Specific Plans, Joint Plans and Community Plans that have been adopted by the Washoe County Board of Commissioners. These plans provide

Staff Report Date: July 14, 2016

Requests to amend the Master Plan may affect text and/or maps within one or more of the six Elements, one of the 13 Area Plans, or one of the Specific Plans, Joint Plans or Community Plans. Master Plan Amendments require a change to the Master Plan and are processed in accordance with Washoe County Chapter 110 (Development Code), Article 820, Amendment of Master Plan.

specific guiding principles for various districts throughout unincorporated Washoe County.

When making a recommendation to the Washoe County Board of Commissioners to adopt a Master Plan amendment, the Planning Commission must make at least three of the findings as set forth in Washoe County Code (WCC) Section 110.820.15(d). If a military installation is required to be noticed, then an additional finding of fact pursuant to WCC Section 110.820.15(d)(6) is required. If there are findings relating to Master Plan amendments contained in the Area Plan in which the subject property is located, then the Planning Commission must also make all of those findings. A recommendation to adopt the Master Plan amendment requires a 2/3 vote of the Planning Commission's membership.

Explanation and Processing of a Regulatory Zone Amendment

The following explains a Regulatory Zone Amendment, including its purpose and the review and evaluation process involved for an application with such a request.

The purpose of a Regulatory Zone Amendment (RZA) is to provide a method for amending the Regulatory Zone Maps of Washoe County. The Regulatory Zone Maps depict the Regulatory Zones (i.e. zoning) adopted for each property within the unincorporated area of Washoe County. The Regulatory Zones establish the uses and development standards applied to each property.

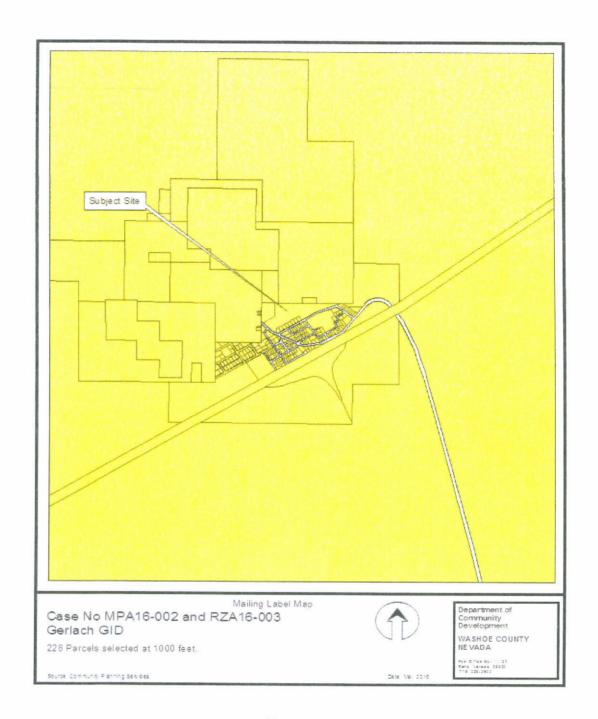
Regulatory zones are designed to implement and be consistent with the Master Plan by ensuring that the stability and character of the community will be preserved for those who live and work in the unincorporated areas of the County. A regulatory zone cannot be changed if it conflicts with the objectives or policies of the Master Plan, including area plans that further define policies for specific communities. The Master Plan is the blueprint for development within the unincorporated County. Pursuant to NRS 278, any action of the County relating to zoning must conform to the Washoe County Master Plan.

Evaluation of the proposed Regulatory Zone Amendment involves review for compliance with countywide policies found in Volume One of the Washoe County Master Plan and applicable area plan policies found in Volume Two of the Washoe County Master Plan. If the subject parcel(s) is within a Specific Plan, Joint Plan or Community Plan found in Volume Three of the Master Plan, then supplemental review shall be required to ensure compliance with the applicable plan. Additionally, the analysis includes review of the proposed amendment against

the findings found in Article 821 of the Washoe County Development Code and any findings as set forth in the appropriate Area Plan.

Requests to change a regulatory zone affecting a parcel of land or a portion of a parcel are processed under Article 821, Amendment of Regulatory Zone, of the Washoe County Development Code. Rezoning or reclassification of a lot or parcel from one Regulatory Zone to another requires action by both the Planning Commission and the Washoe County Board of Commissioners.

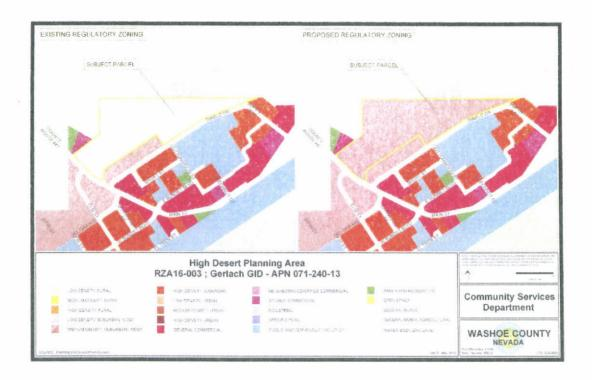
The Planning Commission may deny a Regulatory Zone Amendment or it may recommend approval or modification of an amendment to the Board of Commissioners. Upon an affirmative recommendation by the Planning Commission, the Board of Commissioners is required to hold a public hearing which must be noticed pursuant to Section 110.821.20 of the Washoe County Development Code. Final action is taken by the Board of Commissioners who may adopt, adopt with modifications, or deny the proposed amendment.



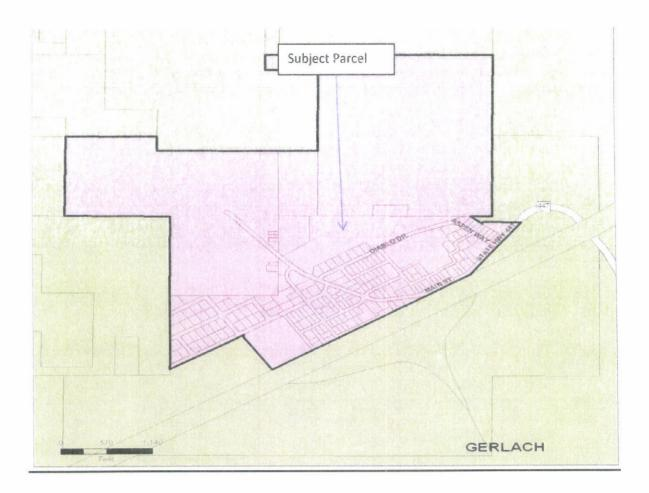
Vicinity Map



Proposed Master Plan Amendment



Proposed Regulatory Zone Amendment



Suburban Character Management Area

Background/Analysis

The applicants are asking to amend the Washoe County Master Plan – High Desert Master Plan map and the High Desert Regulatory Zone map for the purpose of increasing the allowable residential density on one parcel totaling ± 19.37 acres. The proposed Master Plan Amendment would amend the High Desert Master Plan Map to change the existing Master Plan category of Rural (R) to Suburban Residential (SR). The proposed Regulatory Zone Amendment would amend the High Desert Regulatory Zone Map to change the existing Regulatory Zone of General Rural (GR) to Medium Density Suburban (MDS).

The General Rural Regulatory Zone allows for one dwelling unit per 40 acres. The subject parcel is a legal non-conforming parcel and is entitled to one dwelling. The Medium Density Suburban Regulatory Zone allows for up to 3 dwelling units per acre. Therefore the potential increase in residential density on the parcel is 57 units.

The applicant and property owner, the Gerlach General Improvement District (GID), owns several large properties around the outer perimeter of the developed town of Gerlach. The Gerlach GID is also the water and sanitary sewer provider for this property. In a very real but also convenient manner, the GID's land acts as a kind of growth boundary for this rural community. The High Desert area and in particular the town of Gerlach is currently experiencing some mild growth pressures due to the annual Burning Man event held nearby in the Black Rock Desert. This proposed amendment is a response to this slowly increasing growth demand. The parcel is located within the service district of the water and sewer service provider (the Gerlach GID), and is located immediately adjacent to the existing developed town. There is currently excess capacity for roads, water, sewer, and schools within Gerlach. The area is served by Truckee Meadows Fire Protection District. Comments from all reviewing agencies indicated that they have no concerns with either proposed amendment at this time, but will likely have comments at the time of a specific subdivision and or development review for the parcel in the future.

Traffic

The potential traffic impacts resulting from the proposed amendments were analyzed by staff and it was determined that the immediate roadways that serve the site will maintain acceptable levels of service (LOS). While the streets most likely to see an impact are Main Street and Diablo Drive, all of the local roadways in this immediate area of the community may be impacted by these amendments. However, each of these roadways are currently operating well below the level of service and the potential increase of traffic generated from 57 additional residential lots will not substantially impact these roadways.

Services and Facilities

This project lies within the Gerlach General Improvement District's service district. The Gerlach GID is also the applicant and property owner for the subject project. The GID has significant water and sewer capacity available to serve development within its service boundaries. As further development occurs in the Gerlach area, it will be important to match development potential with the capacity of the GID to serve any new development. However, at this point and in regard to this proposed Master Plan and Regulatory Zone amendment, there is sufficient capacity to serve the increase in development potential. The specific infrastructure requirements will be determined as part of any future subdivision or development of the property.

Site Characteristics

The subject property is found on the north side of the developed town of Gerlach. There are a variety of different Master Plan categories and regulatory zones surrounding this property. To the immediate west is the historic hot springs property that now includes a communications tower. This property has mixed regulatory zones of General Rural, Tourist Commercial, and Parks and Recreation. To the immediate north, the property is adjacent to a property with a General Rural regulatory zone. There is also a small parcel with an Industrial regulatory zone

located immediately along the northern property line of the subject parcel. This property is operated as a propane storage facility by Granite Propane Inc. Other developed properties that are adjacent to the subject property are found along the southern/eastern boundary. It is in these areas that the Gerlach School (across Diablo Drive) is found; with a regulatory zone of Public and Semi-Public Facilities, as well as properties with regulatory zones of Medium Density Suburban, High Density Suburban, and General Commercial. Most of these properties are developed with single family units; however, a few are vacant. The site is currently undeveloped and the topography is generally flat across the entire parcel.

Compatibility

As mentioned, the subject property is surrounded by a mix of different regulatory zones. According to *Table 3: Land Use Compatibility Matrix* of the *Land Use and Transportation Element* within the Washoe County Master Plan, the proposed regulatory zone of Medium Density Suburban has either High or Medium compatibility with all of the adjacent properties with the exception of the industrially zoned parcel along the northern property line which has a low compatibility with the proposed zoning. Significant mitigation will be required during any subsequent subdivision or residential development of the property to ensure the incompatible nature of these two uses is balanced to the best degree possible. However, the subject site is large enough, and the industrial site is small enough, that such mitigation should be entirely feasible.

Regarding the southern/eastern potions of the property, the addition of more residential development of the currently existing character is compatible with the anticipated residential growth of this small community. The proposed site is located within the boundaries of the Suburban Character Management Area as depicted on the High Desert Character Management Plan Map (see the Character Management Plan map just before this Background section). In fact, this proposal promotes exactly what the High Desert Area Plan's Character Statement describes regarding future growth.

Excerpt from the High Desert Area Plan Character Statement: Gerlach consists primarily of high density suburban residential development interspersed with small amounts of medium density suburban residential development, mainly on the fringes of the town. Future development in Gerlach should match existing high density suburban land use in the already developed center of town and transition to medium density suburban land use along the periphery of town.

High Desert Area Plan Master Plan Policies

The following is an analysis of both the Master Plan amendment and the Regulatory Zone amendment request with the applicable master plan policies from the High Desert area plan.

HD.1.2 Policy Growth Level: In order to manage the conservation of the High Desert planning area's distinctive character, future amendments to this plan which seek to

intensify growth opportunities will be carefully reviewed by the community and staff for their potential impact to the sustainable management of the area's natural resources, including but not limited to water and wildlife habitat. The resource management policies and procedures articulated in this plan must ensure that all growth in the High Desert planning area occurs within the limits of sustainable resource management.

Staff Comment: The proposed master plan and regulatory zone amendments will result in a limited density increase of a maximum of 57 residential dwelling units. The proposed site is within the Gerlach General Improvement District's service area for water and sewer service.

HD.7.1 Prior to the approval of master plan amendments, tentative maps, or public-initiated capital improvements in the High Desert planning area, the Nevada State Historic Preservation Office will be contacted and, if the department requests, an appropriate archaeological investigation will be conducted.

Staff Comment: The amendment applications were sent to the Nevada State Historic Preservation Office; no comments were received at the time this staff report was written.

HD.12.1 Prior to the approval of master plan amendments, tentative maps, public initiated capital improvements, or any project impacting 10 or more acres in the High Desert planning area, the Nevada Department of Wildlife will be contacted and given an opportunity to provide conservation, preservation, or other wildlife and habitat management input to the project.

Staff Comment: The amendment applications were sent to the Nevada Department of Wildlife; no comments were received at the time this staff report was written.

Findings

MASTER PLAN AMENDMENT

Washoe County Code (WCC) Section 110.820.15(d) requires the Planning Commission to make at least three of the following findings of fact to recommend approval of the proposed master plan amendment to the Washoe County Board of Commissioners. The following findings are presented for the Planning Commission's consideration:

1. <u>Consistency with Master Plan.</u> The proposed amendment is in substantial compliance with the policies and action programs of the Master Plan.

Staff Comment: The proposed master plan amendment is consistent with and does not violate any of the goals or policies of the Washoe County Master Plan, including the High Desert Area Plan.

- Compatible Land Uses The proposed amendment will provide for land uses compatible
 with (existing or planned) adjacent land uses, and will not adversely impact the public
 health, safety or welfare.
 - Staff Comment: With the exception of one area along the northern property line, the proposed regulatory zones have either a high or medium compatibility with all surrounding regulatory zones as identified in Table 3 Land Use Compatibility Matrix of the Land Use and Transportation Element of the Washoe County Master Plan. The one low compatibility area is designated Industrial is relatively small and any impacts can be easily mitigated.
- Response to Change Conditions The proposed amendment responds to changed conditions or further studies that have occurred since the plan was adopted by the Board of County Commissioners, and the requested amendment represents a more desirable utilization of land.
 - Staff Comment: The proposed amendment is located inside the Suburban Character Management Area of the High Desert Area Plan. This area is designated for future growth in the High Desert planning area. The proposed amendment is in response to a future demand for more residential opportunities in the Gerlach area.
- 4. <u>Availability of Facilities</u> There are or are planned to be adequate transportation, recreation, utility, and other facilities to accommodate the uses and densities permitted by the Proposed Master Plan designation.
 - Staff Comment: There are adequate existing facilities to accommodate the increase in residential intensity and density being proposed for this property. The Gerlach General Improvement District provides water and sanitary sewer for this area. The GID has capacity to serve this proposal. Roadways are operating well below current levels of service.
- 5. <u>Desired Pattern of Growth</u> The proposed amendment will promote the desired pattern for the orderly physical growth of the County and guides development of the County based on the projected population growth with the least amount of natural resource impairment and the efficient expenditure of funds for public services.
 - Staff Comment: The proposed amendment promotes the desired pattern of growth within the High Desert Area Plan without impairing natural resources or public services. The proposed site is within the Suburban Character Management Area of the High Desert Area Plan.
- 6. <u>Effect on a Military Installation</u> There are no military installations within the required noticing distance for the proposed amendment; therefore this finding does not apply.

REGULATORY ZONE AMENDMENT

Required findings for Regulatory Zone Amendments are found in WCC Section 110.821.15(d) The Planning Commission must make all seven findings in order to approve the proposed amendment. Staff has completed an analysis of the Regulatory Zone Amendment application and has determined that the proposal is in compliance with the required findings as follows.

- Consistency with Master Plan. The proposed amendment is in substantial compliance with the policies and action programs of the Master Plan and Regulatory Zone Map.
 - Staff Comment: The proposed regulatory zone amendment is consistent with and does not violate any of the goals or policies of the Washoe County Master Plan, including the High Desert Area Plan and the High Desert Regulatory Zone Map.
- 2. <u>Compatible Land Uses.</u> The proposed amendment will provide for land uses compatible with (existing or planned) adjacent land uses, and will not adversely impact the public health, safety or welfare.
 - Staff Comment: With the exception of one area along the northern property line, the proposed regulatory zone have either a high or medium compatibility with all surrounding uses as identified in Table 3 Land Use Compatibility Matrix of the Land Use and Transportation Element of the Washoe County Master Plan. The one area that is low compatibility is designated Industrial, is relatively small and any impacts can be easily mitigated.
- 3. Response to Change Conditions. The proposed amendment responds to changed conditions or further studies that have occurred since the plan was adopted by the Board of County Commissioners, and the requested amendment represents a more desirable utilization of land.
 - Staff Comment: The proposed amendment is located inside the Suburban Character Management Area of the High Desert Area Plan. This area is designated for future growth in the High Desert Area. The proposed amendment is in response to a future demand for more residential opportunities in the Gerlach area.
- **4.** Availability of Facilities. There are, or are planned to be, adequate transportation, recreation, utility and other facilities to accommodate the uses and densities permitted by the proposed amendment.
 - Staff Comment: There are adequate existing facilities to accommodate the increase in residential intensity and density being proposed for this property. The Gerlach General Improvement District provides water and sanitary sewer for this area. The GID has capacity to serve this proposal. Roadways are operating well below current levels of service.
- 5. <u>Master Plan Policies and Action Programs.</u> The proposed amendment will not adversely affect the implementation of the policies and action programs of the Washoe County Master Plan.

Staff Comment: The proposed Regulatory Zone Amendment does not conflict with any of the policies and action programs of the Washoe County Master Plan.

- 6. <u>Desired Pattern of Growth.</u> The proposed amendment will promote the desired pattern for the orderly physical growth of the County and guides development of the County based on the projected population growth with the least amount of natural resource impairment and the efficient expenditure of funds for public services.
 - Staff Comment: The proposed amendment compliments the desired pattern for growth and development of the County without impairing natural resources and public services. The proposed site is within the Suburban Character Management Area of the High Desert Area Plan.
- 7. <u>Effect on a Military Installation.</u> The proposed amendment will not affect the location, purpose and mission of a military installation.

Staff Comment: There are no military installations within of the required noticing distance for the proposed amendment; therefore this finding does not apply.

Citizen Advisory Board (CAB) and Neighborhood Meeting

NRS 278.210(2) and WCC Section 110.820.20 require a neighborhood meeting for the proposed Master Plan Amendment. The amendment request was properly noticed for a neighborhood meeting and was heard at the Gerlach General Improvement District's monthly meeting on July 7, 2016.

Public Notice

Notice of public hearings for Master Plan Amendments must be given in accordance with the provisions of Nevada Revised Statutes 278.210, as amended. RZAs must be noticed following NRS 278.260. A legal ad was placed with the Reno Gazette-Journal for July 22, 2016.

Recommendation for MPA16-002

It is recommended that the Washoe County Planning Commission adopt the resolution contained at Attachment A of this staff report to amend the High Desert Master Plan as set forth in Master Plan Amendment Case Number MPA16-002. It is further recommended that the Planning Commission recommend adoption of the Master Plan Amendments to the Washoe County Board of County Commissioners. The following motion is provided for your consideration:

Motion for MPA16-002

I move that after giving reasoned consideration to the information contained in the staff report and information received during the public hearing, the Washoe County Planning Commission adopt the resolution contained at Attachment A of this staff report to amend the High Desert Master Plan as set forth in Master Plan Amendment Case Number MPA16-002 having made all of the following five findings in accordance with WCC Section 110.820.15(d). I further move to certify the resolution and the proposed Master Plan Amendments in MPA16-002 as set forth in this staff report for submission to the Washoe County Board of Commissioners and authorize the chair to sign the resolution on behalf of the Planning Commission.

- Consistency with Master Plan. The proposed amendment is in substantial compliance with the policies and action programs of the Master Plan;
- 2. <u>Compatible Land Uses.</u> The proposed amendment will provide for land uses compatible with (existing or planned) adjacent land uses, and will not adversely impact the public health, safety or welfare.
- Response to Changed Conditions. The proposed amendment responds to changed conditions or further studies that have occurred since the plan was adopted by the Board of County Commissioners, and the requested amendment represents a more desirable utilization of land;
- 4. <u>Availability of Facilities</u>. There are or are planned to be adequate transportation, recreation, utility, and other facilities to accommodate the uses and densities permitted by the Proposed Master Plan designation; and,
- 5. <u>Desired Pattern of Growth</u>. The proposed amendment will promote the desired pattern for the orderly physical growth of the County and guides development of the County based on the projected population growth with the least amount of natural resource impairment and the efficient expenditure of funds for public services.

Recommendation for RZA16-003

It is recommended that the Washoe County Planning Commission recommend adoption of the Regulatory Zone Amendment to the Washoe County Board of Commissioners. It is further recommended that the Planning Commission adopt the resolution contained at Attachment B of this staff report to amend the High Desert Regulatory Zone map as set forth in Regulatory Zone Amendment Case Number RZA16-003. The regulatory zone amendment will be effective upon final adoption of MPA16-002 upon a finding of conformance with the Truckee Meadows Regional Plan by the Truckee Meadows Regional Planning Commission. The following motion is provided for your consideration:

Motion for RZA16-003

I move that after giving reasoned consideration to the information contained in the staff report and information received during the public hearing, the Washoe County Planning Commission adopt the resolution contained at Attachment B of this staff report to amend the High Desert Regulatory Zone map as set forth in Regulatory Zone Amendment Case Number RZA16-003 having made all seven of the following findings in accordance with WCC Section 110.821.15(d). The regulatory zone amendment will be effective upon final adoption of MPA16-002 upon a

finding of conformance with the Truckee Meadows Regional Plan by the Truckee Meadows Regional Planning Commission. I further move to certify the resolution as set forth in this staff report for submission to the Washoe County Board of Commissioners and authorize the chair to sign the resolution on behalf of the Planning Commission.

- 1. <u>Consistency with Master Plan</u> The proposed amendment is in substantial compliance with the policies and action programs of the Master Plan and Regulatory Zone Map.
- 2. <u>Compatible Land Uses</u> The proposed amendment will provide for land uses compatible with (existing or planned) adjacent land uses, and will not adversely impact the public health, safety or welfare.
- Response to Change Conditions The proposed amendment responds to changed conditions or further studies that have occurred since the plan was adopted by the Board of County Commissioners, and the requested amendment represents a more desirable utilization of land.
- 4. <u>Availability of Facilities</u> There are, or are planned to be, adequate transportation, recreation, utility and other facilities to accommodate the uses and densities permitted by the proposed amendment.
- 5. <u>Master Plan Policies and Action Programs</u> The proposed amendment will not adversely affect the implementation of the policies and action programs of the Washoe County Master Plan.
- 6. <u>Desired Pattern of Growth</u> The proposed amendment will promote the desired pattern for the orderly physical growth of the County and guides development of the County based on the projected population growth with the least amount of natural resource impairment and the efficient expenditure of funds for public services.
- 7. <u>Effect on a Military Installation.</u> The proposed amendment will not affect the location, purpose and mission of a military installation.

Appeal Process

Planning Commission action will be effective 10 calendar days after the written decision is signed by and filed with the Secretary to the Planning Commission and mailed to the original applicant, unless the action is appealed to the Washoe County Board of County Commissioners, in which case the outcome of the appeal shall be determined by the Washoe County Board of Commissioners. Any appeal must be filed in writing with the Planning and Development Division within 10 calendar days after the written decision is signed by and filed with the Secretary to the Planning Commission and mailed to the original applicant.

Xc: Gerlach General Improvement District, 410 Cottonwood Street, P.O. Box 209, Gerlach Nevada, 89412

Master Plan Amendment Case Number MPA16-002 & Regulatory Zone Amendment Case Number RZA16-003



RESOLUTION OF THE WASHOE COUNTY PLANNING COMMISSION

ADOPTING AMENDMENTS TO THE WASHOE COUNTY MASTER PLAN, HIGH DESERT AREA PLAN, MASTER PLAN MAP (MPA16-002), AND RECOMMENDING ITS ADOPTION TO THE BOARD OF COUNTY COMMISSIONERS

Resolution Number 16-11

Whereas, Master Plan Amendment Case Number MPA16-002 came before the Washoe County Planning Commission for a duly noticed public hearing on August 2, 2016; and

Whereas, the Washoe County Planning Commission heard public comment and input from both staff and the public regarding the proposed master plan amendments; and

Whereas, the Washoe County Planning Commission gave reasoned consideration to the information it received regarding the proposed master plan amendments;

Whereas, the Washoe County Planning Commission has made the following findings necessary to support adoption of the proposed Master Plan Amendment Case Number MPA16-002, as set forth in NRS chapter 278 and Washoe County Code Chapter 110 (Development Code), Article 820:

Washoe County Code Section 110.820.15 (d) Master Plan Amendment Findings

- 1. <u>Consistency with Master Plan</u>. The proposed amendment is in substantial compliance with the policies and action programs of the Master Plan.
- 2. <u>Compatible Land Uses</u>. The proposed amendment will provide for land uses compatible with (existing or planned) adjacent land uses, and will not adversely impact the public health, safety or welfare.
- Response to Change Conditions. The proposed amendment responds to changed conditions or further studies that have occurred since the plan was adopted by the Board of County Commissioners, and the requested amendment represents a more desirable utilization of land.
- 4. <u>Availability of Facilities</u>. There are or are planned to be adequate transportation, recreation, utility, and other facilities to accommodate the uses and densities permitted by the proposed Master Plan designation.
- 5. <u>Desired Pattern of Growth</u>. The proposed amendment will promote the desired pattern for the orderly physical growth of the County and guides development of the County based on the projected population growth with the least amount of natural resource impairment and the efficient expenditure of funds for public services.

Planning Commission Resolution 16-11 Meeting Date: August 2, 2016 Case Number: MPA16-002

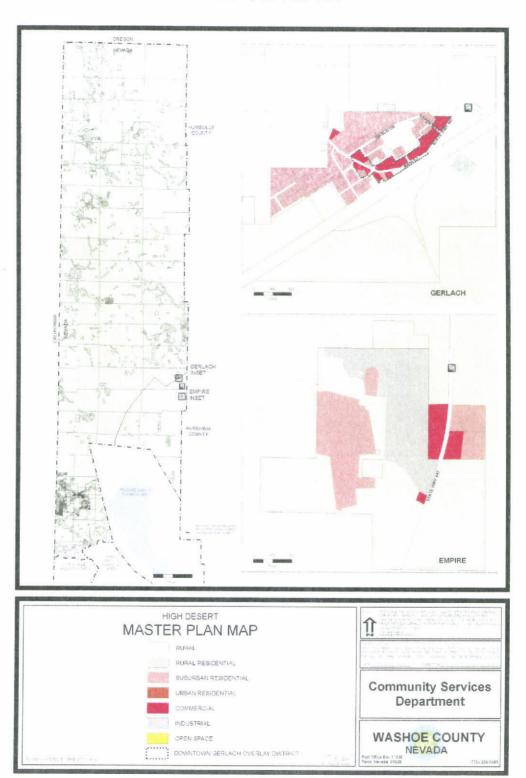
Page 2

Now, therefore, be it resolved that pursuant to NRS 278.210(3) (1) subject to approval by the Washoe County Board of Commissioners and a finding of conformance with the Truckee Meadows Regional Plan, the Washoe County Planning Commission does hereby adopt Master Plan Amendment Case Number MPA16-002, comprised of the map as included at Exhibit A to this resolution, descriptive matter and other matter intended to constitute the amendments as submitted at the public hearing noted above and (2) to the extent allowed by law, this approval is subject to the conditions adopted by the Planning Commission at the public hearing noted above. A certified copy of this resolution shall be submitted to the Board of County Commissioners and any appropriate reviewing agencies in accordance with NRS 278.220.

ADOPTED on August 2, 2016	
	WASHOE COUNTY PLANNING COMMISSION
ATTEST:	
Carl R. Webb, Jr., AICP, Secretary	James Barnes, Chair
Carl R. Webb, Jr., AICP, Secretary	James Barnes, Chair

Attachment: Exhibit A – High Desert Master Plan Map

Exhibit A, MPA16-002





RESOLUTION OF THE WASHOE COUNTY PLANNING COMMISSION

RECOMMENDING ADOPTION OF REGULATORY ZONE AMENDMENT CASE NUMBER RZA16-003 AND THE AMENDED HIGH DESERT REGULATORY ZONE MAP

Resolution Number 16-12

Whereas Regulatory Zone Amendment Case Number RZA16-003, came before the Washoe County Planning Commission for a duly noticed public hearing on August 2, 2016; and

Whereas the Washoe County Planning Commission heard public comment and input from staff regarding the proposed Regulatory Zone Amendment; and

Whereas the Washoe County Planning Commission has given reasoned consideration to the information it has received regarding the proposed Regulatory Zone Amendment; and

Whereas the Washoe County Planning Commission has made the findings necessary to support adoption of this proposed Regulatory Zone Amendment as set forth in NRS Chapter 278 and Washoe County Code Chapter 110, Article 821, Amendment of Regulatory Zone;

Whereas the proposed Regulatory Zone Amendment shall be recommended for adoption pending approval of the proposed Master Plan Amendment (MPA16-002) by the Washoe County Board of County Commissioners and a finding of conformance by the Truckee Meadows Regional Planning Commission; and

Whereas, pursuant to Washoe County Code Section 110.821.15(d), in making this recommendation, the Washoe County Planning Commission finds that this proposed Regulatory Zone Amendment:

- 1. <u>Consistency with Master Plan.</u> The proposed amendment is in substantial compliance with the policies and action programs of the Master Plan and the Regulatory Zone map;
- 2. <u>Compatible Land Uses.</u> The proposed amendment will provide for land uses compatible with (existing or planned) adjacent land uses, and will not adversely impact the public health, safety or welfare;
- 3. Response to Change Conditions. The proposed amendment responds to changed conditions or further studies that have occurred since the plan was adopted by the Board of County Commissioners, and the requested amendment represents a more desirable utilization of land;
- 4. <u>Availability of Facilities.</u> There are, or are planned to be, adequate transportation, recreation, utility, and other facilities to accommodate the uses and densities permitted by the proposed Regulatory Zone Amendment;

Planning Commission Resolution 16-12

Meeting Date: August 2, 2016 Case Number: RZA16-003

Page 2

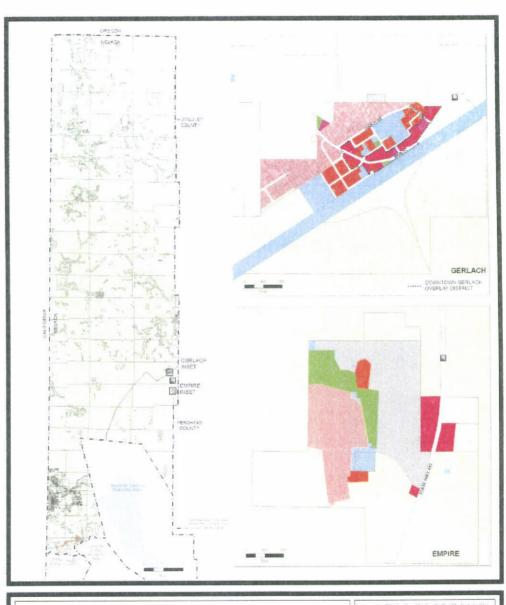
- 5. <u>Master Plan Policies and Action Programs</u>. The proposed amendment will not adversely affect the implementation of the policies and action programs of the Washoe County Master Plan,
- 6. <u>Desired Pattern of Growth.</u> The proposed amendment will promote the desired pattern for the orderly physical growth of the County and guides development of the County based on the projected population growth with the least amount of natural resource impairment and the efficient expenditure of funds for public services; and
- 7. <u>Effect on a Military Installation.</u> The proposed amendment will not affect the location, purpose and mission of a military installation.


Now, therefore, be it resolved that the Washoe County Planning Commission does hereby recommend adoption of Regulatory Zone Amendment Case Number RZA16-003 and the amended High Desert Regulatory Zone Map included as Exhibit A to this resolution to the Washoe County Board of County Commissioners.

ADOPTED on August 2, 2016.	•
	WASHOE COUNTY PLANNING COMMISSION
ATTEST:	
Carl R. Webb, Jr., AICP, Secretary	James Barnes, Chair

Attachment: Exhibit A – High Desert Regulatory Zone Map

Exhibit A, RZA16-003





Attachment D



RESOLUTION OF THE WASHOE COUNTY PLANNING COMMISSION

RECOMMENDING ADOPTION OF REGULATORY ZONE AMENDMENT CASE NUMBER RZA16-003 AND THE AMENDED HIGH DESERT REGULATORY ZONE MAP

Resolution Number 16-12

Whereas Regulatory Zone Amendment Case Number RZA16-003, came before the Washoe County Planning Commission for a duly noticed public hearing on August 2, 2016; and

Whereas the Washoe County Planning Commission heard public comment and input from staff regarding the proposed Regulatory Zone Amendment; and

Whereas the Washoe County Planning Commission has given reasoned consideration to the information it has received regarding the proposed Regulatory Zone Amendment; and

Whereas the Washoe County Planning Commission has made the findings necessary to support adoption of this proposed Regulatory Zone Amendment as set forth in NRS Chapter 278 and Washoe County Code Chapter 110. Article 821. Amendment of Regulatory Zone:

Whereas the proposed Regulatory Zone Amendment shall be recommended for adoption pending approval of the proposed Master Plan Amendment (MPA16-002) by the Washoe County Board of County Commissioners and a finding of conformance by the Truckee Meadows Regional Planning Commission: and

Whereas, pursuant to Washoe County Code Section 110.821.15(d), in making this recommendation, the Washoe County Planning Commission finds that this proposed Regulatory Zone Amendment:

- Consistency with Master Plan. The proposed amendment is in substantial compliance with the policies and action programs of the Master Plan and the Regulatory Zone map;
- Compatible Land Uses. The proposed amendment will provide for land uses compatible with (existing or planned) adjacent land uses. and will not adversely impact the public health, safety or welfare:
- 3. Response to Change Conditions. The proposed amendment responds to changed conditions or further studies that have occurred since the plan was adopted by the Board of County Commissioners, and the requested amendment represents a more desirable utilization of land;
- Availability of Facilities. There are or are planned to be adequate transportation, recreation, utility, and other facilities to accommodate the uses and densities permitted by the proposed Regulatory Zone Amendment;

Planning Commission Resolution 16-12

Meeting Date: August 2, 2016 Case Number: RZA16-003

Page 2

- 5. <u>Master Plan Policies and Action Programs</u>. The proposed amendment will not adversely affect the implementation of the policies and action programs of the Washoe County Master Plan,
- 6. <u>Desired Pattern of Growth.</u> The proposed amendment will promote the desired pattern for the orderly physical growth of the County and guides development of the County based on the projected population growth with the least amount of natural resource impairment and the efficient expenditure of funds for public services; and
- 7. <u>Effect on a Military Installation.</u> The proposed amendment will not affect the location, purpose and mission of a military installation.

Now, therefore, be it resolved that the Washoe County Planning Commission does hereby recommend adoption of Regulatory Zone Amendment Case Number RZA16-003 and the amended High Desert Regulatory Zone Map included as Exhibit A to this resolution to the Washoe County Board of County Commissioners.

ADOPTED on August 2, 2016.

WASHOE COUNTY PLANNING COMMISSION

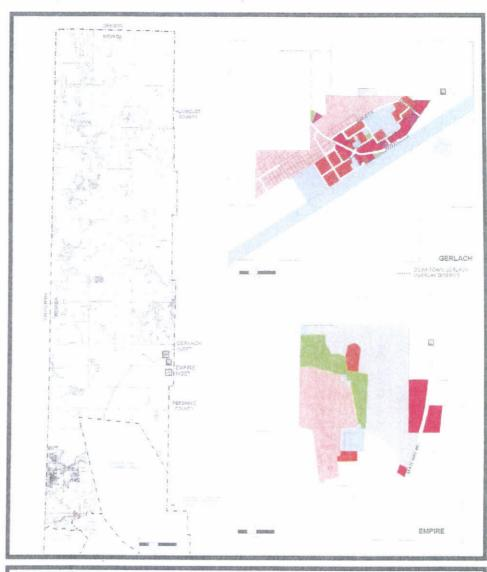
ATTEST:

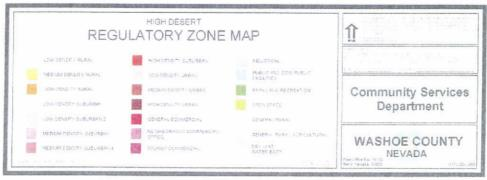
Carl R Webb Jr AICP Secretary S

James Barnes, Chair

Attachment: Exhibit A – High Desert Regulatory Zone Map

Exhibit A, RZA16-003





Attachment E



RESOLUTION OF THE WASHOE COUNTY PLANNING COMMISSION

ADOPTING AMENDMENTS TO THE WASHOE COUNTY MASTER PLAN, HIGH DESERT AREA PLAN, MASTER PLAN MAP (MPA16-002), AND RECOMMENDING ITS ADOPTION TO THE BOARD OF COUNTY COMMISSIONERS

Resolution Number 16-11

Whereas, Master Plan Amendment Case Number MPA16-002 came before the Washoe County Planning Commission for a duly noticed public hearing on August 2, 2016; and

Whereas, the Washoe County Planning Commission heard public comment and input from both staff and the public regarding the proposed master plan amendments; and

Whereas, the Washoe County Planning Commission gave reasoned consideration to the information it received regarding the proposed master plan amendments:

Whereas, the Washoe County Planning Commission has made the following findings necessary to support adoption of the proposed Master Plan Amendment Case Number MPA16-002, as set forth in NRS chapter 278 and Washoe County Code Chapter 110 (Development Code), Article 820:

Washoe County Code Section 110.820.15 (d) Master Plan Amendment Findings

- 1. <u>Consistency with Master Plan</u>. The proposed amendment is in substantial compliance with the policies and action programs of the Master Plan.
- 2. <u>Compatible Land Uses</u>. The proposed amendment will provide for land uses compatible with (existing or planned) adjacent land uses, and will not adversely impact the public health. safety or welfare.
- Response to Change Conditions. The proposed amendment responds to changed conditions or further studies that have occurred since the plan was adopted by the Board of County Commissioners, and the requested amendment represents a more desirable utilization of land.
- 4. <u>Availability of Facilities</u>. There are or are planned to be adequate transportation, recreation, utility, and other facilities to accommodate the uses and densities permitted by the proposed Master Plan designation.
- Desired Pattern of Growth. The proposed amendment will promote the desired pattern for the orderly physical growth of the County and guides development of the County based on the projected population growth with the least amount of natural resource impairment and the efficient expenditure of funds for public services.

Planning Commission Resolution 16-11 Meeting Date: August 2, 2016

Case Number: MPA16-002

Page 2

Now, therefore, be it resolved that pursuant to NRS 278.210(3) (1) subject to approval by the Washoe County Board of Commissioners and a finding of conformance with the Truckee Meadows Regional Plan, the Washoe County Planning Commission does hereby adopt Master Plan Amendment Case Number MPA16-002, comprised of the map as included at Exhibit A to this resolution, descriptive matter and other matter intended to constitute the amendments as submitted at the public hearing noted above and (2) to the extent allowed by law, this approval is subject to the conditions adopted by the Planning Commission at the public hearing noted above. A certified copy of this resolution shall be submitted to the Board of County Commissioners and any appropriate reviewing agencies in accordance with NRS 278,220.

ADOPTED on August 2, 2016

WASHOE COUNTY PLANNING COMMISSION

James Barnes, Chair

ATTEST:

Attachment: Exhibit A - High Desert Master Plan Map

Exhibit A, MPA16-002



